

Purbeck Local Plan Examination:

Screen reader accessible version of consolidated schedule of Main Modifications to the Purbeck Local Plan comprising proposed Main Modifications, further proposed Main Modifications and supplementary proposed Main Modifications (SMMCD1)

Dorset Council

November 2023

Contents

Introduction	15
This document	15
Background	15
Proposed Main Modifications (2020/21)	15
Proposed further Main Modifications (2021/22)	16
Local plan hearing 19 July 2022	17
Proposed supplementary Main Modifications	17
Additional Modifications	19
Supplementary proposed Main Modifications, further proposed Main Modifications and proposed Main Modifications	
Scope of the consultation	20
Form of Main Modifications	20
Proposed supplementary Main Modifications summary and respons	ses to
the Inspectors' next steps	22
Inspectors' interim findings and next steps	22
Council responses to the Inspectors' next steps	23
Proposed supplementary Main Modifications	27
Proposed supplementary Main Modification (SMM) 88: Foreword	
Submission draft text:	
Justification for proposed Main Modification:	
Amended text:	
Proposed supplementary Main Modification (SMM) 1: Chapter 1, Introduction	-
Paragraph 3	
Submission draft text:	
Justification for proposed Main Modification:	
Amended text:	
Proposed supplementary Main Modification (SMM) 3: Chapter 2, Vision and Objectives, paragraphs 43 and 44.	34
Submission draft text:	
Justification for Proposed Further Main Modification:	
Amended text:	
Proposed supplementary Main Modification (SMM) 4: Chapter 2, Vision and	
Objectives, insert text after paragraph 44	

Update and clarification around SMM3 and SMM4	36
Submission draft text	36
Justification for proposed Main Modification:	36
Amended text:	36
Proposed supplementary Main Modification (SMM) 5: Chapter 2, Vision Objectives, Policy V1: Spatial strategy for sustainable communities and	
Submission draft policy and 'key diagram':	
Justification for proposed Main Modification:	41
Amended policy and 'key diagram':	42
Proposed supplementary Main Modification (SMM) 6: Chapter 2, Vision Objectives, paragraphs 45 to 48	
Submission draft text:	45
Justification for Further Proposed Main Modification:	46
Amended text:	46
Proposed supplementary Main Modification (SMM) 8: Chapter 3 Environ paragraphs 52, 53 and 54	
Submission draft text:	48
Justification for proposed Main Modification:	48
Amended text:	49
Proposed supplementary Main Modification (SMM) 14: Chapter 3, Environmentary Proposed Supplementary Main Modification (SMM) 14: Chapter 3, Environmentary Proposed Supplementary Main Modification (SMM) 14: Chapter 3, Environmentary Proposed Supplementary Main Modification (SMM) 14: Chapter 3, Environmentary Proposed Supplementary Main Modification (SMM) 14: Chapter 3, Environmentary Proposed Supplementary Main Modification (SMM) 14: Chapter 3, Environmentary Proposed Supplementary Main Modification (SMM) 14: Chapter 3, Environmentary Proposed Supplementary Proposed Supplementary Main Modification (SMM) 14: Chapter 3, Environmentary Proposed Supplementary Prop	
Submission draft text:	50
Justification for proposed Main Modification:	50
Amended text:	
Proposed supplementary Main Modification (SMM) 15: Chapter 3, Enviro	onment,
paragraph 83 (insertions and deletions)	51
Submission draft text:	51
Justification for proposed Main Modification:	51
Amended text:	51
Proposed Supplementary Main Modification (SMM) 16: Chapter 3, Environary paragraph 85 (insertions)	
Submission draft text:	
Justification for proposed Main Modification:	
Amended text:	

Proposed supplementary Main Modification (SMM) 86: Chapter 3, Environme Paragraphs 86. to 91	
Submission draft text:	56
Justification for proposed supplementary Main Modification:	57
Amended text:	57
Proposed supplementary Main Modification (SMM) 18: Chapter 3, Environme paragraph 95	
Submission draft text:	60
Justification for proposed Main Modification:	60
Amended text:	60
Proposed supplementary Main Modification (SMM) 19: Chapter 3, Environme Policy E7	•
Submission draft policy:	61
Justification for proposed Main Modification:	61
Amended policy:	61
Proposed supplementary Main Modification (SMM) 20: Chapter 3, Environme Policy E8	
Submission draft policy:	62
Justification for proposed Main Modification:	62
Amended policy:	63
Proposed supplementary Main Modification (SMM) 21: Chapter 3, Environme Policy E9	
Submission draft text:	65
Justification for proposed supplementary Main Modification:	65
Amended policy:	66
Proposed supplementary Main Modification (SMM) 24: Chapter 3, Environme Policy E12	
Submission draft policy:	
Justification for proposed Main Modification:	
Amended policy:	69
Proposed supplementary Main Modification (SMM) 25: Chapter 4, Housing, Paragraph 110 and 111 (insertions and deletions)	
Submission draft text:	
Justification for proposed Main Modification:	
Amended text:	

Proposed supplementary Main Modification (SMM) 26: Chapter 4, Housing H1	-
Submission draft policy:	
Justification for proposed Main Modification:	
Amended policy:	74
Proposed supplementary Main Modification (SMM) 27: Chapter 4, Housing paragraph 114	
Submission draft text:	76
Justification for proposed Main Modification:	76
Amended text:	
Proposed supplementary Main Modification (SMM) 28: Chapter 4, Housing paragraphs 116 and 117	
Submission draft text:	78
Justification for proposed Main Modification:	78
Amended text:	79
Proposed supplementary Main Modification (SMM) 29: Chapter 4, Housing Trajectory	
Submission draft figure showing proposed housing trajectory:	81
Justification for proposed Main Modification:	81
Amended figure showing proposed housing trajectory:	82
Proposed supplementary Main Modification (SMM) 30: Chapter 4, Housing H2	•
Submission draft policy:	83
Justification for proposed Main Modification:	83
Amended policy:	84
Proposed supplementary Main Modification (SMM) 31: Chapter 4, Housing paragraph 118	
Submission draft text:	87
Justification for proposed Main Modification:	87
Amended text:	
Proposed supplementary Main Modification (SMM) 32: Chapter 4, Housing	-
Н3	
Submission draft text:	
Justification for proposed Main Modification:	
Amended policy:	90

Proposed supplementary Main Modification (SMM) 33: Chapter 4, Housing paragraph 122	-
Submission draft text:	
Justification for proposed Main Modification:	93
Amended text:	
Proposed supplementary Main Modification (SMM) 35: Chapter 4, Housing H4	
Submission draft policy:	94
Justification for proposed Main Modification:	95
Amended policy:	
Proposed supplementary Main Modification (SMM) 38: Chapter 4, Housing H5	
Submission draft policy:	
Justification for proposed Main Modification:	
Amended policy:	
Proposed supplementary Main Modification (SMM) 40: Chapter 4, Housing H6	
Submission draft policy:	
Justification for proposed Main Modification:	
Amended policy:	
Proposed supplementary Main Modification (SMM) 41: Chapter 4, Housing H7	
Submission draft policy:	
Justification for proposed Main Modification:	
Amended policy:	
Proposed supplementary Main Modification (SMM) 42: Chapter 4, Housing paragraphs 148 and 149 (insertions and deletions)	-
Submission draft text:	109
Justification for proposed Main Modification:	109
Amended text:	110
Proposed supplementary Main Modification (SMM) 43: Chapter 4, Housing	
Н8	
Submission draft policy:	112
Justification for proposed Main Modification:	
Amended policy:	113

Proposed supplementary Main Modification (SMM) 45: Chapt H9	
Submission draft policy:	
Justification for proposed Main Modification:	
Amended policy:	
Proposed supplementary Main Modification (SMM) 46: Chapt H10	ter 4, Housing, Policy
Submission draft policy:	
Justification for proposed Main Modification:	
Amended policy:	
Proposed supplementary Main Modification (SMM) 47: Chapt H11.	ter 4, Housing, Policy
Submission draft policy:	
Justification for proposed Main Modification:	
Amended policy:	
Proposed supplementary Main Modification (SMM) 48: Chapt before paragraph 170 (deletion)	_
Submission draft text:	
Justification for proposed Main Modification:	
Amended text:	
Proposed supplementary Main Modification (SMM) 49: Chapt alterations, insertions and deletions paragraphs 171 and 172	
Submission draft text:	
Justification for proposed Main Modification:	
Amended text:	
Proposed supplementary Main Modification (SMM) 52: Chapt	ter 4, Housing, Policy
H12	
Submission draft policy:	
Justification for proposed Main Modification:	
Amended policy:	
Proposed supplementary Main Modification (SMM) 53: Chapt paragraph after paragraph 181	_
Submission draft text:	
Justification for proposed Main Modification:	131
Amended text:	

Proposed supplementary Main Modification (SMM) 54: Chapter 4, Housing H13	-
Submission draft policy:	
Justification for proposed Main Modification:	
Amended policy:	
Proposed supplementary Main Modification (SMM) 59: Chapter 4, Housin paragraphs 191 and 192	•
Submission draft text:	136
Justification for proposed Main Modification:	136
Amended text:	137
Proposed supplementary Main Modification (SMM) 60: Chapter 4, Housing H15	-
Submission draft policy:	138
Justification for proposed Main Modification:	138
Amended policy:	139
Proposed supplementary Main Modification (SMM) 61: Chapter 5, Econo EE1	
Submission draft policy:	140
Justification for proposed Main Modification:	141
Amended policy:	142
Proposed supplementary Main Modification (SMM) 63: Chapter 5, Econo EE2	
Submission draft policy:	144
Justification for proposed Main Modification:	145
Amended policy:	146
Proposed supplementary Main Modification (SMM) 64: Chapter 5, Econo paragraph 215	-
Submission draft text:	148
Justification for proposed Main Modification:	148
Amended text:	
Proposed supplementary Main Modification (SMM) 65: Chapter 5, Econo EE3	omy, Policy
Submission draft policy:	
Justification for proposed Main Modification:	
Amended policy:	

Proposed supplementary Main Modification (SMM) 66: Chapter 5, E EE4	• • •
Submission draft policy:	
Justification for proposed Main Modification:	
Amended policy:	
Proposed supplementary Main Modification (SMM) 68: Chapter 6, Ir paragraph 230, insertion	•
Submission draft text:	157
Justification for proposed Main Modification:	157
Amended text:	
Proposed supplementary Main Modification (SMM) 69: Chapter 6, Ir Policy I1	•
Submission draft policy:	
Justification for proposed Main Modification:	159
Amended policy:	159
Proposed supplementary Main Modification (SMM) 71: Chapter 6, Ir Policy I2	
Submission draft policy:	162
Justification for proposed Main Modification:	163
Amended policy:	164
Proposed supplementary Main Modification (SMM) 72: Chapter 6, Ir Paragraph 249.	
Submission draft text:	
Justification for proposed supplementary Main Modification:	
Amended text:	
Proposed supplementary Main Modification (SMM) 76: Chapter 6, Ir paragraphs 256 and 257	
Submission draft text:	
Justification for Further Proposed Main Modification:	
Amended text:	
Proposed supplementary Main Modification (SMM) 77: Chapter 6, Ir Policy I5	nfrastructure,
Submission draft policy:	
Justification for Further Proposed Main Modification:	
Amended policy:	

Submission draft text: 171 Justification for proposed Main Modification: 171 Amended text: 172 Proposed supplementary Main Modification (SMM) 78: Chapter 6, Infrastructure, 173 Policy I6 173 Submission draft policy: 173 Justification for proposed Main Modification: 173 Amended policy: 173 Proposed supplementary Main Modification (SMM) 81: Chapter 6, Infrastructure, Policy I7 174 Submission draft policy: 174 Justification for proposed Main Modification: 174 Submission draft policy: 174 Justification for proposed Main Modification: 176 Proposed supplementary Main Modification (SMM) 82: Chapter 7, Implementation 179 delivery and monitoring, monitoring framework 179 Submission draft text: 179 Justification for proposed Main Modification: 186 Amended text: 187 Proposed supplementary Main Modification: 198 Justification for proposed Main Modification: 202 Justification for proposed Main Modification: 202 Amended text: 198
Amended text: 172 Proposed supplementary Main Modification (SMM) 78: Chapter 6, Infrastructure, 173 Submission draft policy: 173 Justification for proposed Main Modification: 173 Amended policy: 173 Amended policy: 173 Proposed supplementary Main Modification (SMM) 81: Chapter 6, Infrastructure, Policy I7 174 Submission draft policy: 174 Justification for proposed Main Modification: 175 Amended policy: 174 Justification for proposed Main Modification: 176 Proposed supplementary Main Modification (SMM) 82: Chapter 7, Implementation 179 delivery and monitoring, monitoring framework. 179 Submission draft text: 179 Justification for proposed Main Modification: 186 Amended text: 187 Proposed supplementary Main Modification: 198 Justification for proposed Main Modification: 198 Amended text: 198 Proposed supplementary Main Modification: 202 Justification for proposed Main Modification: 202 Amended text: 202 <tr< th=""></tr<>
Proposed supplementary Main Modification (SMM) 78: Chapter 6, Infrastructure, Policy I6 173 Submission draft policy: 173 Justification for proposed Main Modification: 173 Amended policy: 173 Proposed supplementary Main Modification (SMM) 81: Chapter 6, Infrastructure, Policy I7 174 Submission draft policy: 174 Justification for proposed Main Modification: 174 Justification for proposed Main Modification: 176 Proposed supplementary Main Modification (SMM) 82: Chapter 7, Implementation 176 Proposed supplementary Main Modification: 179 Submission draft text: 179 Submission draft text: 179 Justification for proposed Main Modification: 186 Amended text: 187 Proposed supplementary Main Modification: 198 Justification for proposed Main Modification: 198 Amended text: 198 Amended text: 202 Justification for proposed Main Modification: 202 Amended text: 202 Consolidated schedule of proposed and further proposed Main Modification
Policy I6 173 Submission draft policy: 173 Justification for proposed Main Modification: 173 Amended policy: 173 Proposed supplementary Main Modification (SMM) 81: Chapter 6, Infrastructure, Policy I7 174 Submission draft policy: 174 Justification for proposed Main Modification: 175 Amended policy: 176 Proposed supplementary Main Modification (SMM) 82: Chapter 7, Implementation delivery and monitoring, monitoring framework. 179 Submission draft text: 179 Justification for proposed Main Modification: 186 Amended text: 187 Proposed supplementary Main Modification: 186 Amended text: 187 Proposed supplementary Main Modification: 188 Amended text: 198 Justification for proposed Main Modification: 202 Justification for proposed Main Modification: 202 Amended text: 202 Consolidated schedule of proposed and further proposed Main 201 Modifications 211 Proposed Main Modification (MM) 2: Chapter 1, Introduction, par
Submission draft policy: 173 Justification for proposed Main Modification: 173 Amended policy: 173 Proposed supplementary Main Modification (SMM) 81: Chapter 6, Infrastructure, Policy I7 174 Submission draft policy: 174 Submission draft policy: 174 Justification for proposed Main Modification: 175 Amended policy: 176 Proposed supplementary Main Modification (SMM) 82: Chapter 7, Implementation delivery and monitoring, monitoring framework. 179 Submission draft text: 179 Justification for proposed Main Modification: 186 Amended text: 187 Proposed supplementary Main Modification (SMM) 84: Insert Appendix 1 198 Justification for proposed Main Modification: 198 Amended text: 198 Proposed supplementary Main Modification: 202 Justification for proposed Main Modification: 202 Amended text: 202 Qustification for proposed Main Modification: 202 Amended text: 202 Consolidated schedule of proposed and further proposed Main 201
Amended policy: 173 Proposed supplementary Main Modification (SMM) 81: Chapter 6, Infrastructure, 174 Policy I7 174 Submission draft policy: 174 Justification for proposed Main Modification: 175 Amended policy: 176 Proposed supplementary Main Modification (SMM) 82: Chapter 7, Implementation 179 delivery and monitoring, monitoring framework. 179 Submission draft text: 179 Justification for proposed Main Modification: 186 Amended text: 187 Proposed supplementary Main Modification: 198 Justification for proposed Main Modification: 198 Amended text: 198 Proposed supplementary Main Modification (SMM) 84: Insert Appendix 1 198 Justification for proposed Main Modification: 202 Justification for proposed Main Modification: 202 Justification for proposed Main Modification: 202 Consolidated schedule of proposed and further proposed Main 211 Proposed Main Modification (MM) 2: Chapter 1, Introduction, paragraph 7 212 Submission draft text: 212
Amended policy: 173 Proposed supplementary Main Modification (SMM) 81: Chapter 6, Infrastructure, 174 Policy I7 174 Submission draft policy: 174 Justification for proposed Main Modification: 175 Amended policy: 176 Proposed supplementary Main Modification (SMM) 82: Chapter 7, Implementation 179 delivery and monitoring, monitoring framework. 179 Submission draft text: 179 Justification for proposed Main Modification: 186 Amended text: 187 Proposed supplementary Main Modification: 198 Justification for proposed Main Modification: 198 Amended text: 198 Proposed supplementary Main Modification (SMM) 84: Insert Appendix 1 198 Justification for proposed Main Modification: 202 Justification for proposed Main Modification: 202 Justification for proposed Main Modification: 202 Consolidated schedule of proposed and further proposed Main 211 Proposed Main Modification (MM) 2: Chapter 1, Introduction, paragraph 7 212 Submission draft text: 212
Proposed supplementary Main Modification (SMM) 81: Chapter 6, Infrastructure, Policy I7 174 Submission draft policy: 174 Justification for proposed Main Modification: 175 Amended policy: 176 Proposed supplementary Main Modification (SMM) 82: Chapter 7, Implementation 179 delivery and monitoring, monitoring framework. 179 Justification for proposed Main Modification: 186 Amended text: 187 Proposed supplementary Main Modification (SMM) 84: Insert Appendix 1 198 Justification for proposed Main Modification: 198 Amended text: 198 Proposed supplementary Main Modification: 198 Justification for proposed Main Modification: 202 Qustification for proposed Main Modification: 202 Consolidated schedule of proposed and further proposed Main 201 Modifications 211 Proposed Main Modification (MM) 2: Chapter 1, Introduction, paragraph 7 212
Submission draft policy: 174 Justification for proposed Main Modification: 175 Amended policy: 176 Proposed supplementary Main Modification (SMM) 82: Chapter 7, Implementation 179 delivery and monitoring, monitoring framework. 179 Submission draft text: 179 Justification for proposed Main Modification: 186 Amended text: 187 Proposed supplementary Main Modification: 198 Justification for proposed Main Modification: 198 Amended text: 198 Proposed supplementary Main Modification: 198 Amended text: 198 Amended text: 198 Proposed supplementary Main Modification: 202 Justification for proposed Main Modification: 202 Justification for proposed Main Modification: 202 Justification for proposed Main Modification: 202 Consolidated schedule of proposed and further proposed Main 211 Proposed Main Modification (MM) 2: Chapter 1, Introduction, paragraph 7 212 Submission draft text: 212
Justification for proposed Main Modification: 175 Amended policy: 176 Proposed supplementary Main Modification (SMM) 82: Chapter 7, Implementation 179 delivery and monitoring, monitoring framework. 179 Submission draft text: 179 Justification for proposed Main Modification: 186 Amended text: 187 Proposed supplementary Main Modification (SMM) 84: Insert Appendix 1 198 Justification for proposed Main Modification: 198 Amended text: 198 Proposed supplementary Main Modification (SMM) 84: Insert Appendix 2 202 Justification for proposed Main Modification: 198 Proposed supplementary Main Modification (SMM) 85: Insert Appendix 2 202 Justification for proposed Main Modification: 202 Justification for proposed Main Modification: 202 Justification for proposed Main Modification: 202 Consolidated schedule of proposed and further proposed Main 211 Proposed Main Modification (MM) 2: Chapter 1, Introduction, paragraph 7 212 Submission draft text: 212
Proposed supplementary Main Modification (SMM) 82: Chapter 7, Implementation delivery and monitoring, monitoring framework. 179 Submission draft text: 179 Justification for proposed Main Modification: 186 Amended text: 187 Proposed supplementary Main Modification (SMM) 84: Insert Appendix 1 198 Justification for proposed Main Modification: 198 Justification for proposed Main Modification: 198 Proposed supplementary Main Modification (SMM) 85: Insert Appendix 2 202 Justification for proposed Main Modification: 202 Justification for proposed Main Modification: 202 Justification for proposed Main Modification: 202 Consolidated schedule of proposed and further proposed Main 211 Proposed Main Modification (MM) 2: Chapter 1, Introduction, paragraph 7 212 Submission draft text: 212
delivery and monitoring, monitoring framework. 179 Submission draft text: 179 Justification for proposed Main Modification: 186 Amended text: 187 Proposed supplementary Main Modification (SMM) 84: Insert Appendix 1 198 Justification for proposed Main Modification: 198 Amended text: 198 Proposed supplementary Main Modification (SMM) 85: Insert Appendix 2 202 Justification for proposed Main Modification: 202 Justification for proposed Main Modification: 202 Justification for proposed Main Modification: 202 Consolidated schedule of proposed and further proposed Main 211 Proposed Main Modification (MM) 2: Chapter 1, Introduction, paragraph 7 212 Submission draft text: 212
Justification for proposed Main Modification: 186 Amended text: 187 Proposed supplementary Main Modification (SMM) 84: Insert Appendix 1 198 Justification for proposed Main Modification: 198 Amended text: 198 Proposed supplementary Main Modification: 198 Proposed supplementary Main Modification (SMM) 85: Insert Appendix 2 202 Justification for proposed Main Modification: 202 Justification for proposed Main Modification: 202 Consolidated schedule of proposed and further proposed Main 211 Proposed Main Modification (MM) 2: Chapter 1, Introduction, paragraph 7 212 Submission draft text: 212
Amended text: 187 Proposed supplementary Main Modification (SMM) 84: Insert Appendix 1 198 Justification for proposed Main Modification: 198 Amended text: 198 Proposed supplementary Main Modification (SMM) 85: Insert Appendix 2 202 Justification for proposed Main Modification: 202 Justification for proposed Main Modification: 202 Justification for proposed Main Modification: 202 Consolidated schedule of proposed and further proposed Main 211 Proposed Main Modification (MM) 2: Chapter 1, Introduction, paragraph 7 212 Submission draft text: 212
Proposed supplementary Main Modification (SMM) 84: Insert Appendix 1 198 Justification for proposed Main Modification: 198 Amended text: 198 Proposed supplementary Main Modification (SMM) 85: Insert Appendix 2 202 Justification for proposed Main Modification: 202 Justification for proposed Main Modification: 202 Amended text: 202 Consolidated schedule of proposed and further proposed Main 211 Proposed Main Modification (MM) 2: Chapter 1, Introduction, paragraph 7 212 Submission draft text: 212
Justification for proposed Main Modification: 198 Amended text: 198 Proposed supplementary Main Modification (SMM) 85: Insert Appendix 2 202 Justification for proposed Main Modification: 202 Amended text: 202 Consolidated schedule of proposed and further proposed Main 201 Modifications 211 Proposed Main Modification (MM) 2: Chapter 1, Introduction, paragraph 7 212 Submission draft text: 212
Amended text: 198 Proposed supplementary Main Modification (SMM) 85: Insert Appendix 2 202 Justification for proposed Main Modification: 202 Amended text: 202 Consolidated schedule of proposed and further proposed Main 211 Modifications 211 Proposed Main Modification (MM) 2: Chapter 1, Introduction, paragraph 7 212 Submission draft text: 212
Proposed supplementary Main Modification (SMM) 85: Insert Appendix 2
Justification for proposed Main Modification: 202 Amended text: 202 Consolidated schedule of proposed and further proposed Main 211 Modifications 211 Proposed Main Modification (MM) 2: Chapter 1, Introduction, paragraph 7 212 Submission draft text: 212
Amended text:
Consolidated schedule of proposed and further proposed Main Modifications
Modifications 211 Proposed Main Modification (MM) 2: Chapter 1, Introduction, paragraph 7 212 Submission draft text: 212
Proposed Main Modification (MM) 2: Chapter 1, Introduction, paragraph 7212 Submission draft text:
Submission draft text:
Justification for proposed Main Modification:
Amended text:
Further Proposed Main Modification (FMM) 7: Chapter 2, Vision and Objectives, Policy V2
Submission draft policy:

Justification for Further Proposed Main Modification:	214
Amended policy:	215
Proposed Main Modification (MM) 9: Chapter 3, Environment, Policy E1	216
Submission draft policy:	216
Justification for proposed Main Modification:	217
Amended policy:	217
Proposed Main Modification (MM) 10: Chapter 3, Environment, insert new p between paragraphs 59 and 60	• •
Submission draft text:	219
Justification for proposed Main Modification:	219
Amended text:	219
Proposed Main Modification (MM) 11: Chapter 3, Environment, Policy E2	221
Submission draft policy:	221
Justification for proposed Main Modification:	222
Amended policy:	222
Proposed Main Modification (MM) 12: Chapter 3, Environment, Policy E3	224
Submission draft policy:	224
Justification for proposed Main Modification:	224
Amended policy:	225
Proposed Main Modification (MM) 13: Chapter 3, Environment, Policy E5	226
Submission draft policy:	226
Justification for proposed Main Modification:	227
Amended policy:	227
Proposed Main Modification (MM) 17: Chapter 3, Environment, paragraph 8	9230
Update and clarification around SMM86	230
Submission draft text:	230
Justification for proposed Main Modification:	230
Amended text:	230
Proposed Main Modification (MM) 22: Chapter 3, Environment, paragraph 1	•
text)	
Submission draft text:	
Justification for proposed Main Modification:	
Amended text:	
Proposed Main Modification (MM) 23: Chapter 3, Environment, Policy E10	
Submission draft policy:	233

Justification for proposed Main Modification:	233
Amended policy:	234
Proposed Main Modification (MM) 34: Chapter 4, Housing, paragraph 125	236
Submission draft text:	236
Justification for proposed Main Modification:	236
Amended text:	236
Proposed Main Modification (MM) 36: Chapter 4, Housing, paragraphs 127, 128, 130 and 131	
Submission draft text:	237
Justification for proposed Main Modification:	238
Amended text:	238
Proposed Main Modification (MM) 37: Chapter 4, Housing, changes to paragrap and insert new paragraph after	
Submission draft text:	240
Justification for proposed Main Modification:	240
Amended text:	240
Proposed Main Modification (MM) 39: Chapter 4, Housing, paragraphs 134	242
Submission draft text:	242
Justification for proposed Main Modification:	242
Amended text:	242
Proposed Main Modification (MM) 44: Chapter 4, Housing, paragraph 152	243
Submission draft text:	243
Justification for proposed Main Modification:	243
Amended text:	243
Proposed Main Modification (MM) 50: Chapter 4, Housing, paragraph 176 and 1	
(deletions)	
Justification for proposed Main Modification:	
Proposed Main Modification (MM) 51: Chapter 4, Housing, paragraph 178 (delet	
Proposed Main Mounication (MM) 51. Chapter 4, housing, paragraph 176 (delet	•
Submission draft text:	
Justification for proposed Main Modification:	
Amended text:	
Proposed Main Modification (MM) 55: Chapter 4, Housing, paragraph 185	247

Submission draft text:	247
Justification for proposed Main Modification:	247
Amended text:	247
Proposed Main Modification (MM) 56: Chapter 4, Housing, insert paragraph after)r
paragraph 187	248
Submission draft text:	248
Justification for proposed Main Modification:	248
Amended text:	248
Proposed Main Modification (MM) 57: Chapter 4, Housing, Policy H14	250
Submission draft policy:	250
Justification for proposed Main Modification:	250
Amended policy:	250
Proposed Main Modification (MM) 58: Chapter 4, Housing, paragraphs 188 and	189
	252
Submission draft text:	252
Justification for proposed Main Modification:	252
Amended text:	252
Proposed Main Modification (MM) 62: Chapter 5, Economy, paragraph 209	254
Submission draft text:	254
Justification for proposed Main Modification:	254
Amended text:	254
Proposed Main Modification (MM) 67: Chapter 6, Infrastructure, paragraph 227.	255
Submission draft text:	255
Justification for proposed Main Modification:	255
Amended text	255
Proposed Main Modification (MM) 70: Chapter 6, Infrastructure, paragraph 245.	256
Submission draft text:	256
Justification for proposed Main Modification:	256
Amended text:	256
Proposed Main Modification (MM) 73: Chapter 6, Infrastructure, Policy I3	257
Submission draft policy:	257
Justification for proposed Main Modification:	
Amended policy:	
Proposed Main Modification (MM) 74: Chapter 6, Infrastructure, paragraph 253.	
Submission draft text:	

Justification for proposed Main Modification:	.259
Amended text:	.259
Proposed Main Modification (MM) 75: Chapter 6, Infrastructure, Policy I4	.260
Submission draft policy:	.260
Justification for proposed Main Modification:	.260
Amended policy:	.261
Proposed Main Modification (MM) 79: Chapter 6, Infrastructure, paragraph 266	.262
Submission draft text:	.262
Justification for proposed Main Modification:	.262
Amended text:	.262
Proposed Main Modification (MM) 80: Chapter 6, Infrastructure, paragraph 269	.263
Submission draft text:	.263
Justification for proposed Main Modification:	.263
Amended text:	.263
Main Modification (MM) 83: Glossary, insert definitions	.264
Justification for proposed Main Modification:	.264
Amended text:	.264
Appendices	

Appendix 1 – Main Modifications tracker

Introduction

This document

 This document relates to a consultation on proposed Supplementary Main Modifications (SMM) that have been prepared as part of the examination of the Purbeck Local Plan (2018 – 2034). The scope of this consultation is expressly limited to SMM which have been drafted following correspondence with the Planning Inspectors and in response to their most recent interim findings (published May 2023) together with consequential changes and other matters.

Background

2. The local plan was submitted for examination by the Secretary of State in January 2019. A Planning Inspector was appointed to examine the local plan and a series of public hearing sessions were held in July, August and October 2019. During the examination (prior to any further consultations) the Inspectors' recommended Main Modifications to the local plan to resolve soundness and legal compliance issues that had been raised through the examination.

Proposed Main Modifications (2020/21)

- 3. The council received a Post Hearing Note¹ from the Planning Inspector in March 2020 following the hearings held in 2019. The Inspector's note sets out a series of changes, and a schedule of suggested Main Modifications considered necessary to make the plan sound and legally compliant. Taking account of the Inspector's note the council opened a consultation on proposed Main Modifications (MMCD1) to the Purbeck Local Plan on 13 November 2020 which closed early in the following year on 8 January 2021. Alongside the proposed Main Modifications, the council also presented a number of other updates including: revised local plan policies maps (MMCD2), Habitats Regulations Assessment (HRA) (MMCD3), Sustainability Appraisal (SA) (MMCD4) and 5-year housing land supply report (MMCD5).
- 4. The council has prepared a consultation response document (MMCD9) which summarises the issues raised in the representation (these have been published in full in MMCD9 a to MMCD9c) on proposed Main Modifications, any steps which the respondent considered were necessary to make the local plan sound/legally compliant and the council's response. The council received a total of 40 responses which raised matters/issues relating to each of the 85 proposed Main Modifications.
- 5. The council did not find that any of the responses raised substantive issues around legal compliance or soundness, except in respect to the proposed changes to Green Belt boundaries at Morden Park (Policy V2: Green Belt) and the proposed holiday park at Morden Park (Policy I5: Morden Park strategic suitable alternative

¹ All of the documents referenced in this document can be viewed on the Purbeck Local Plan examination webpages

natural green space (SANG) and holiday park). The responses relating to these policies argued that Green Belt release for the holiday park, which would act as enabling development for a strategic Suitable Alternative Natural Greenspace (SANG²), had not been evidenced/justified, that these policies were inconsistent with national planning policy relating to the Green Belt and that the HRA of Policy I5 was not compliant with The Conservation of Habitats and Species (Amendment) (EU Exit) Regulations 2019 (Habitats Regulations).

6. The council considered that there was some merit in the issues raised in the representation around the justification provided for Green Belt release for the holiday park at Morden. It accepts that the proposed release and allocation were not fully justified and therefore could be considered to be inconsistent with national planning policy (paragraphs 140. and 141. of the National Planning Policy Framework, July 2021). The council does not accept that its consideration of exceptional circumstances for changes to Green Belt boundaries were flawed or that the assessments completed in its HRA were contrary to the Habitats Regulations.

Proposed further Main Modifications (2021/22)

- 7. To ensure the local plan was consistent with national planning policy and therefore capable of being found sound, the council invited the Planning Inspector to consider further proposed Main Modifications to policies V2 and I5 (appendices 5 and 6 of FMMCD1) which would no longer include proposals for release of Green Belt at Morden for a holiday park. Since the delivery of the strategic SANG was linked to the holiday park it was no longer clear that it would be delivered without the enabling development. For this reason, the council also prepared a set of interim mitigation measures for Dorset heaths if the Morden strategic SANG is not delivered (FMMCD1). The council undertook fresh assessments of the Further Proposed Main Modifications and updated supporting documents for publication as part of the consultation. These documents are listed below
 - Sustainability Appraisal (FMMCD2) and Habitats Regulation Assessment (FMMCD3); and
 - Updated policies mapping (FMMCD5a to FMMCD5c).
- 8. The consultation on proposed further Main Modifications was held between 6 December 2021 and 24 January 2022. The council presented 7 proposed further Main Modifications for consideration and received 30 separate representation which collectively raised issues on each of the Main Modifications (the council's consultation response summary document, FMMCD7, provides more detail on the issues raised in responses).
- 9. One representation raised issues (including the process of preparing further proposed Main Modifications and the effectiveness of the interim mitigation

² One form of heathland infrastructure project.

strategy) around the soundness/legal compliance of the proposed changes to policies V2 and I5.

Local plan hearing 19 July 2022

- 10. After considering the issues raised through the responses the Inspectors notified (COR17) the council that a further hearing session (which was held in July 2022) would be needed to specifically consider issues that had been raised. The scope of the hearing (COR21) was limited to the further proposed Main Modifications to policies V2 and I5.
- 11. Prior to the hearing session Natural England issued new guidance (March 2022³) on nutrient pollution effecting freshwater and marine habitat sites. Their new guidance redefined understanding of the scope and nature of the nutrient pollution issues effecting Poole Harbour habitat site. It suggested that both phosphorus and nitrogen were contributing to the sites unfavourable condition and set out a new method for calculating nutrient loads arising from 'qualifying' development in the harbour's catchment.
- 12. Following the hearing in July 2022, the council has been in regular correspondence with the Planning Inspectors on several issues relating to the plan's examination. The correspondence has focused on the following issues:
 - nutrient pollution in Poole Harbour;
 - the implications of the new nutrient pollution guidance;
 - the updated Local Development Scheme (SD142),
 - housing land supply;
 - the Interim Mitigation Strategy for Heathland Habitat Sites (2018/19 to 2023/24);
 - issues and errors in the local plan policies map; and
 - Policy I6 (relating Wareham integrated health and social care hub).

Proposed supplementary Main Modifications

13. This consolidated schedule of Main Modifications has been prepared after the council received notification from the Inspectors with their interim findings and next steps (COR28) for the examination of the Purbeck Local Plan (24 May 2023). Alongside Main Modifications as part of the next steps, the Inspectors have also invited the council to:

³ Natural England's new guidance on nutrient pollution (16 March 2022) has been published on a 'Nutrient Neutrality' page on the council's website.

- a) prepare an updated Local Housing Need (LHN) figure (the Inspectors stipulate that the LHN figure must be calculated with the most up-to-date evidence using government's methodology and include full worked examples);
- b) prepare updated 5-year housing land supply calculations; and
- c) prepare assessments for Sustainability Appraisals (SA) and Habitats Regulations Assessments (HRA) as addendums to earlier SA and HRA.
- 14. Over the course of the examination the council has also noted inconsistencies and errors in the local plan policies maps which were published as part of FMM and MM. The council has prepared a separate paper which outlines these inconsistencies and errors and summarises changes to the local plan policies map. The council has prepared and published updated drafts of the local plan policies maps to reflect these changes as part of this consultation.
- 15. The council's references for the documents published through this consultation are as follows:
 - Purbeck Local Plan Examination: Consolidated schedule of Main Modifications to the Purbeck Local Plan comprising proposed Main Modifications further proposed Main Modifications and supplementary proposed Main Modifications – <u>SMMCD1</u>
 - Purbeck Local Plan Examination: Habitats Regulation Assessment addendum – <u>SMMCD2</u>
 - Purbeck Local Plan Examination: Sustainability Appraisal addendum on proposed Supplementary Main Modifications
 – <u>SMMCD3</u>
 - Purbeck area, Five-year housing land supply, April 2022 <u>SMMCD4</u>
 - Purbeck Local Plan Examination: Update on local housing need <u>SMMCD5</u>
 - Purbeck Local Plan Examination: Updates to local plan policies map <u>SMCD6</u>
 - Purbeck Local Plan policies maps:
 - Key <u>SMMCD7a</u>
 - Overview map <u>SMMCD7b</u>
 - Bere Regis map <u>SMMCD7c</u>
 - Dorset Innovation Park map <u>SMMCD7d</u>
 - Lytchett Matravers map <u>SMMCD7e</u>
 - Morden map <u>SMMCD7f</u>
 - Moreton Station map <u>SMMCD7g</u>
 - Swanage map <u>SMMCD7h</u>
 - Upton map <u>SMMCD7i</u>
 - o Wareham map <u>SMMCD7j</u>
 - Wool map <u>SMMCD7k</u>

- 16. The council has prepared separate papers to address these next steps. This paper focuses on Main Modifications to the Purbeck Local Plan that are necessary to make it sound and legally compliant. The Main Modifications (SMMCD1) will be presented in two parts:
 - a) those supplementary proposed Main Modifications which the Inspectors have outlined as necessary in their latest interim findings (these will be referred to as supplementary proposed Main Modifications (SMM)); and
 - b) a consolidated single schedule of proposed Main Modifications and further proposed Main Modifications from the earlier consultations held in 2020/21 and 2021/22.

Additional Modifications

17. The council has also prepared a separate schedule of additional modifications to the local plan. These additional modifications, are intended to be made by the council as they are considered not to materially alter the plan's policies and therefore, do not form part of the current consultation. The additional modifications are not a matter for the Inspectors and the council has published these minor changes to local plan policy and text for information only (Additional Modifications Document: AMD1).

Supplementary proposed Main Modifications, further proposed Main Modifications and proposSed Main Modifications

Scope of the consultation

- 18. To date the council has published two schedules of Main Modifications which are described as proposed Main Modifications (MM) and further proposed Main Modifications (FMM)⁴. Earlier MM and FMM have been consolidated into a single schedule. The drafting of these Main Modifications will reflect the drafting presented in earlier consultations. Where an FMM supersedes an earlier MM only the later FMM will be presented in the schedule (the council will offer an explanation of any revisions to MM through FMM as commentary in the consolidated schedule).
- 19. There has already been an opportunity for interested parties to make representation on both MM and FMM (the responses to earlier consultations alongside a council prepared consultation response document are presented on the <u>examination webpages</u>). The Inspectors also convened an examination hearing in July 2022 to allow for discussion on the issues raised through responses on FMM.
- 20. For this reason, the scope of this consultation is expressly limited to revisions presented in the latest SMM which have been drafted following correspondence with the Planning Inspectors and in response to their most recent interim findings (May 2023). The SMM presented in this paper will also include earlier revisions that have already been subject to consultation through MM and/or FMM. The Main Modifications tracker in Appendix 1 of this document clarifies whether a policy or supporting text has been subject to MM, FMM and/or SMM. (There is also a summary of a Main Modifications history under the heading 'Justification' for each modification presented in the schedule). The council is only seeking comments through this consultation on the novel revisions presented in the SMM.

Form of Main Modifications

21. For each proposed SMM the council has presented:

- the policy, or supporting text, as it was drafted in the submission draft version of the Purbeck Local Plan (<u>SD1a</u>);
- an explanation of why the change[s] is needed to make the local plan sound or legally compliant; and

⁴ The proposed Main Modifications have been given the following document reference on the council's webpage – <u>MMCD</u>. The further proposed Main Modifications have been given the following reference on the council's examination webpage – <u>FMMCD</u>.

- a modified version of the policy. Where appropriate, the Main Modifications indicate where a new paragraph would be inserted.
- 22. As this is an accessible version of the SMM the council has not followed Paragraph 7.7 of the 'Procedure Guide for Local Plan Examinations' (Updated 10 February 2023). This paragraph states that:

'The exact wording of each recommended MM must be set out in the schedule, following the usual convention of strikethrough for deletions from the text of the submitted plan and underlining for additions to the text. The schedule must make it unambiguously clear what needs to be deleted from or inserted into the plan. Where a new or amended drawing, diagram or table needs to be inserted into the plan, the Inspector will ask the LPA to prepare it and attach it to the schedule.'

- 23. In this document the council has not used formatting (including strike throughs, underling and bold text) to identify the text that needs to be inserted or deleted into the local plan in accordance with the Main Modification because this would limit comprehension, and hence accessibility, for those people making use of a screen reader to access SMM. In this document the council has also not used formatting to identify text that needs to be inserted or deleted in MM and FMM.
- 24. The Main Modifications are arranged so that they correspond with the paragraph and policy order as presented in the submission version of the local plan (SD1a), subject to three exceptions (SMM86, SMM87 and SMM88) which relate to modification of text/policy that has not already been subject to either MM or FMM. The text and policy for these modifications has been presented in the sequence which it appears in the local plan. This means that the SMM reference number does not follow the reference number in the preceding modification. The supporting text is referenced with a paragraph number, policy or heading taken from the submission draft local plan. Titles from the submission draft local plan have been used to reference the submission draft and modified policies.

Proposed supplementary Main Modifications summary and responses to the Inspectors' next steps

Inspectors' interim findings and next steps

- 25. The schedule of proposed SMM and the consolidated scheduled of MM and FMM have been prepared after receiving the 24 May 2023 note from the Inspectors with their interim findings and next steps. The next steps cover the following items:
 - a. 'A revised update to LHN figure calculations using the most up-to-date figures available, including a full worked example for uncapped and capped LHN (if a cap is proposed to be applied) that accords with the methodology set out in PPG.
 - b. A revised update to 5-year housing land supply calculations taking account of the revised LHN figure calculations.
 - c. A schedule of proposed SMMs for our consideration that incorporate the required changes set out in the detail of this letter and thereby, include proposed modifications to the following:
 - i. Policy H1 and associated references to housing need and the housing requirement throughout the Plan should further changes be required following the requested updates to the LHN figure calculations.
 - ii. Policy H2, the housing trajectory and any associated references elsewhere in the Plan to provide the most up-to-date position on the various components of housing land supply. This should include clarification and confirmation of the housing land supply situation in the Plan and necessary commitments relating to the early review taking place via the ongoing preparation of the Dorset Council Local Plan.
 - iii. Policies E8, H3, I5 and their supporting text to provide certainty of the intended approach to SANG delivery to divert visitor pressure to ensure that there is no net increase in recreation pressure on internationally protected heathland provide mitigation and/or the necessary forms of mitigation to achieve that outcome. This should include any commitments for further work to be undertaken in respect of heathland mitigation in due course to assist deliverability of residential development taking account of the timescales for preparation of the Dorset Council Local Plan, and specifically address the delivery options for the strategic SANG.
 - iv. Policies E7, E9, H3, H11 and I1 and their supporting text to provide a sound approach to nutrient neutrality with respect to the effects of development in the Poole Harbour catchment. This includes the necessary requirements of and options for applications for residential development to address the impact of both additional nitrogen and phosphorus generation arising from it to enable the deliverability of

housing in the short term. The SMMs should take account of the concerns regarding the use of planning obligations / viability / affordable housing.

- v. Policy I6 of the Plan and its supporting text to ensure that it is justified and effective in reflecting the scope, location and form of development expected to come forward via the proposed allocation at the former Middle School at Worgret Road, Wareham, the stakeholders involved in future delivery of development, and the policy requirements that would need to be met for planning permission to be granted.
- d. Identification of any proposed and consequential changes arising from the previous actions that are necessary to make certain that the Plan, and the Policies Map, read coherently and as a whole would ensure that the relevant policies are justified and effective.' (Inspectors' interim findings and next steps, 24 May 2023).

Council responses to the Inspectors' next steps

- 26. The council has gathered evidence and prepared SMM in response to the Inspectors actions. The further evidence and SMM include:
 - a. A paper entitled 'Purbeck Local Plan Examination: Update on local housing need July 2023' (SMMCD5). The paper seeks to respond to the Inspectors first action and provides an update to local housing need (LHN) figure calculations using the most up-to-date figures available, including a full worked example for uncapped and capped LHN (if a cap is proposed to be applied) that accords with the methodology set out in PPG. The report also considers the implications of the revised LHN.
 - b. An updated 5-year housing land supply report taking account of the latest monitoring information (SMMCD4).
 - c. SMM to the following policies relating in order to address the following issues:
 - Updates on housing land supply and assessed Local Housing Need This paper includes SMM to the Foreword and Policies V1 (including Key Diagram), H1, H2, the housing trajectory, Appendix 2, implementation delivery and monitoring framework and paragraphs 3, 110 & 111, 114 and 116 & 117. The SMM relating to Policies H1 (SMM26) and H2 (SMM30) take account of the latest 5-year housing land supply report and the assessment of Local Housing Need (LHN) in this report (SMMCD4). The council's update paper on housing need (SMMCD5) provides justification for applying the earlier LHN when calculating the numbers of homes required over the plan period (2018 to 2034) and the annual numbers of homes needed each year. Where necessary the SMM also update the yields of homes that the council

expects from different sources of supply to reflect the most up to date evidence.

- ii. Commitment to review the local plan and prepare an updated housing delivery trajectory – SMM25 includes a commitment to review the strategic policies in the emerging local plan to ensure that any housing need above the capped level is planned for as soon as possible. SMM29 includes an updated housing trajectory.
- iii. Recreational impacts on Dorset heaths habitat sites SMM16 outlines the requirement for heathland mitigation measures to support delivery of homes up to the point when the council expects to adopt the Dorset Council Local Plan. This SMM also specifies individual mitigation projects in the 'Interim Mitigation Strategy', provides estimates of their mitigation capacity and outlines the council's commitment to monitor delivery of homes and heathland infrastructure projects. SMM16 relates to supporting paragraphs for 'Policy E8: Dorset heathlands'. The council does not consider that Policy E8 requires further modification to reflect the interim mitigation strategy. The council has suggested a SMM to Policy E8 (see SMM20) to update references to United Kingdom and European law following withdrawal from the European Union. This SMM does not substantively change the policies effect. Nor has the council included any SMM in response to Dorset heaths habitat site issues for Policy H3. Policy H3 relates to the policy allocations for new homes (Policies H4 to H7). Development proposals based on policy allocations in policies H4 to H7 would need to be prepared taking account of Policy E8 and the specific requirements for heathland infrastructure projects that are included as requirements in each of these policies. The SMM to Policy H3 (SMM32) were triggered by updates relating to the nutrient pollution issue in Poole Harbour. SMM76 and SMM77 relate to Policy I5 and its supporting text. SMM76 sets out the delivery options for the Morden Strategic SANG. SMM77 outlines policy requirements for a strategic SANG at Morden.
- iv. Nutrient neutrality 'Policy E7: Conservation of protected sites' includes overarching requirements relating to habitat sites and cross references policies E8 and E9. The council does not consider that there is a need to expressly reference nutrient neutrality in this policy. SMM to Policy E7 (SMM19) have been suggested to ensure compliance with the Conservation of Habitats and Species (Amendment) (EU Exit) Regulations 2019. The council has suggested SMM to the supporting text (SMM86) and drafting (SMM21) of Policy E9 in response to the Inspectors' actions. The modifications in SMM86 outline three broad options for applicants to pursue to deliver mitigation measures to achieve nutrient neutrality. The options presented in this SMM build

upon and refine the approach outlined in the council's interim position statement that also related to this issue. As part of the refinement of these options, the council is no longer suggesting the use of restrictive conditions to limit the occupation of new homes within the catchment and neither is it proposing to apply a requirement to renegotiate viability assessments for development inside Poole Harbour catchment⁵. SMM86 outlines the implications of regulations (nutrient pollution standards) in the Levelling Up and Regeneration Bill in respect to phosphorus pollution. The Council has suggested SMM (SMM69) to Policy I1 and Policy H3 (SMM32) to reflect its updated approach to this issue. (The modification to Policy I1 b. ii. provides greater discretion around the use of different mechanisms to support delivery of mitigation). Following refinement of the mitigation options the Council does not consider that there is a requirement for SMM to Policy H11 (SMM47 is proposed to update reference to the area where the Purbeck Local Plan will apply following local government re-organisation in Dorset).

- v. Wareham integrated health and housing The Council has proposed SMM to the supporting text (SMM87) and policy drafting (SMM78) of Policy I6 following updates around the deliverability of sites allocated in the Wareham Neighbourhood Plan. The council is satisfied following Main Modifications that the policy is both justified and effective. The schedule of forecast yields from different sources of housing land supply in Appendix 2 of the local plan (SMM85) has been updated to reflect the latest position.
- d. Alongside those SMM made in response to the issues summarised in the Inspectors note (24 May 2023), the council has suggested a number of consequential SMM where: a policy or text that is the subject modification has been cross referenced elsewhere in the local plan, factual updates are required in response to changes in circumstance, in those instances where modification was omitted in error from earlier consultations or in respect to issues raised in the consultation on MM (as summarised in MMCD9). The consequential SMM include:
 - SMM1 Modification to the text under the heading 'Application of the plan' to reflect the current Local Development Scheme (October 2022) for the preparation of the Dorset Council Local Plan;
 - ii. SMM88, SMM3, SMM4, SMM6, SMM8, SMM24, SMM31, SMM33, SMM40, SMM47, SMM48, SMM61 & SMM71 Modification to text to

⁵ The council had previously stated in its interim position statement that where phosphorus mitigation measures had been costed for delivery as part of a site specific viability assessment, in lieu of affordable homes, and regulation in Levelling Up and Regeneration Bill subsequently meant that phosphorus mitigation measures would not be required that the costs required to fund phosphorus mitigation measures should be used to fund delivery of affordable homes.

reference the area where the Purbeck Local Plan will apply following local government re-organisation in Dorset in April 2019;

- SMM18 and SMM19 Modifications to drafting of supporting text (relating to Corfe Common habitat site) and Policy E7 to ensure that they properly reflect the requirements of the Conservation of Habitats and Species (Amendment) (EU Exit) Regulations 2019, and to ensure consistency with the text in other parts of the local plan;
- iv. SMM32 Modifications in the drafting of requirement d. to reference nutrients rather than nitrogen;
- SMM35 Modifications to the drafting of Policy H4 (including clarification on the requirement for extra care units and retail floor space, and confirmation around the requirement for supported housing for the elderly/age specific housing);
- vi. SMM38 Modifications to the drafting of Policy H5 (including clarification around the requirements for improvements to the travel interchange at Wool, clarification around the requirement for extra care units and retail floor space, clarification around the requirements for community facilities and infrastructure, and confirmation around the requirement for supported housing for the elderly/age specific housing);
- vii. SMM45 Modification to drafting of Policy H9 to address an omission from an earlier Main Modifications consultation. The revision clarifies the council's expectations around meeting the policy requirements for different types and designs of new homes;
- viii. SMM46 Modification to the policy title for Policy H10 for consistency with the correct title of Building Regulations;
- ix. SMM64 Modifications in the text relating to the Wareham Neighbourhood Plan updated to reflect the date when the plan was made (adopted) by council (8 November 2021);
- x. SMM68 Modifications to reference nutrients rather than nitrogen;
- xi. SMM72 Modifications to the text to reference nutrients rather than nitrogen;
- xii. SMM81 Modifications to address an omission from earlier consultations around delivery of community facilities outside the settlement boundaries defined on the local plan policies map;
- xiii.SMM82 Modifications to the text to reference latest evidence on nutrient pollution in Poole Harbour and the mitigation options; and
- xiv.SMM84 Insert reference to Purbeck area townscape character appraisal Supplementary Planning Documents which are cross referenced elsewhere in the local plan.

Proposed supplementary Main Modifications

Proposed supplementary Main Modification (SMM) 88: Foreword

Submission draft text:

It is with great pleasure that I am able to present the Purbeck Local Plan 2018-2034: Submission Draft. The new Purbeck Local Plan will shape the location and scale of development across the District. Great care and attention has been taken in setting out responses to the wide range of challenges facing Purbeck. These include a changing and growing population and a revised minimum housing target of 168 new homes per year.

The Purbeck Local Plan identifies opportunities for achieving sustainable growth across the District and investment in infrastructure and community facilities. The Purbeck Local Plan, as the spatial planning document, will deliver the priorities of Purbeck's Corporate Plan and is a positive strategy that will enable the successful delivery of thriving places, energy efficient housing, a dynamic economy and social and community infrastructure - maintaining Purbeck as a place where people wish to live, work, stay and visit. The Purbeck Local Plan has been shaped by consultation and engagement involving local people, businesses, community groups and external partners. Extensive and wide-ranging public consultations in 2015, 2016 and 2018 have informed the key issues and those places in the District where change and development can best be accommodated, whilst recognising that the District must also be protected from inappropriate development. An extensive and up-to-date evidence base has also informed the drafting of this plan. This Submission draft Purbeck Local Plan responds to the key challenges facing the District, has considered the responses to previous consultations, and incorporates the findings from the evidence base.

The preferred strategy is to spread new development over the plan period across the District, directing the majority of housing growth to less constrained areas, in particular Wool and Moreton Station in the west of the District, and to the existing towns and key service villages. As well as being the least environmentally constrained, these areas are the more accessible and sustainable locations in the District being those that are the best connected to the public transport and other existing and planned supporting infrastructure. They offer a range of investment opportunities with capacity to accommodate new homes, jobs and will facilitate investment in much needed additional infrastructure including schools and health facilities.

The Purbeck Local Plan contains a number of detailed planning policies that will help deliver the strategy and manage development across the District over the lifetime of this plan. This next round of engagement is focused on the 'soundness' of the

plan, ensuring the Purbeck Local Plan is robust, effective and deliverable. It is important to us and our delivery partners that the local community and key stakeholders give their support to the final plan and work with us to maximise opportunities to deliver a range of new housing, jobs and community infrastructure for local people.

Justification for proposed Main Modification:

 To ensure that the local plan is effective and accurate. The proposed Main Modification reflects local government reorganisation of Dorset councils in April 2019. The Purbeck Local Plan will relate to an area (defined by the former district council boundaries) within the recently formed Dorset Council administrative area. The Main Modification also reflects the latest assessment of local housing need.

Amended text:

It is with great pleasure that I am able to present the Purbeck Local Plan 2018-2034: Submission Draft. The new Purbeck Local Plan will shape the location and scale of development across Purbeck. Great care and attention has been taken in setting out responses to the wide range of challenges facing Purbeck. These include a changing and growing population and a revised minimum housing target of 186 new homes per year.

The Purbeck Local Plan identifies opportunities for achieving sustainable growth across Purbeck and investment in infrastructure and community facilities. The Purbeck Local Plan, as the spatial planning document, will deliver the priorities of Purbeck's Corporate Plan and is a positive strategy that will enable the successful delivery of thriving places, energy efficient housing, a dynamic economy and social and community infrastructure - maintaining Purbeck as a place where people wish to live, work, stay and visit. The Purbeck Local Plan has been shaped by consultation and engagement involving local people, businesses, community groups and external partners. Extensive and wide-ranging public consultations in 2015, 2016 and 2018 have informed the key issues and those places in the plan area where change and development can best be accommodated, whilst recognising that Purbeck must also be protected from inappropriate development. An extensive and up-to-date evidence base has also informed the drafting of this plan. This Submission draft Purbeck Local Plan responds to the key challenges facing Purbeck, has considered the responses to previous consultations, and incorporates the findings from the evidence base.

The preferred strategy is to spread new development over the plan period across Purbeck, directing the majority of housing growth to less constrained areas, in particular Wool and Moreton Station in the west of the plan area, and to the existing towns and key service villages. As well as being the least environmentally constrained, these areas are the more accessible and sustainable locations in the plan area being those that are the best connected to the public transport and other existing and planned supporting infrastructure. They offer a range of investment opportunities with capacity to accommodate new homes, jobs and will facilitate investment in much needed additional infrastructure including schools and health facilities.

The Purbeck Local Plan contains a number of detailed planning policies that will help deliver the strategy and manage development across Purbeck over the lifetime of this plan. This next round of engagement is focused on the 'soundness' of the plan, ensuring the Purbeck Local Plan is robust, effective and deliverable. It is important to us and our delivery partners that the local community and key stakeholders give their support to the final plan and work with us to maximise opportunities to deliver a range of new housing, jobs and community infrastructure for local people.

Proposed supplementary Main Modification (SMM) 1: Chapter 1, Introduction, Paragraph 3

Submission draft text:

3 This Purbeck Local Plan, together with the Swanage Local Plan (adopted in 2017), Minerals and Waste Local Plans jointly produced for Dorset and any adopted neighbourhood plans, collectively form the development plan for the District. The development plan is the basis upon which planning applications will be determined, unless there are material planning considerations that indicate otherwise. The policies of this Purbeck Local Plan should be read as a whole and, for the avoidance of doubt, all the policies are considered to be strategic and therefore applicable on a district-wide basis. The Purbeck Local Plan is supported by a number of supplementary planning documents (SPDs) available on the Council's website. Policies contained in the Swanage Local Plan will continue to be used in the consideration of applications within the area covered by that plan alongside the policies contained in this plan once adopted.

Justification for proposed Main Modification:

- To ensure that the local plan is effective and accurate. The proposed Main Modification reflects local government reorganisation of Dorset councils in April 2019. The Purbeck Local Plan will relate to an area (defined by the former district council boundaries) within the recently formed Dorset Council administrative area.
- To ensure that the local plan is consistent with national planning policy. National planning policy (paragraph 21 National Planning Policy Framework) states that plans should clearly identify those policies which are strategic and that these should be limited to those needed to address an areas strategic priorities. The proposed Main Modification provides clarification on those policies which are strategic.
- To ensure that the local plan is consistent with national planning policy. The proposed Main Modification outlines the council's commitment to review the policies in the Purbeck Local Plan to assess whether they need updating in accordance with paragraph 33 of the National Planning Policy Framework.
- To ensure that the local plan has been positively prepared. The proposed Main Modification clarifies that the Dorset Council Local Plan provides a mechanism for ensuring that housing need above the capped figure defined in this local plan is provided as soon as possible.
- This SMM supersedes MM1 previously presented as a proposed Main Modification.

Amended text:

This Purbeck Local Plan, together with the Swanage Local Plan (adopted in 2017), Minerals and Waste Local Plans jointly produced for Dorset and any adopted neighbourhood plans, collectively forms the development plan for Purbeck. The development plan is the basis upon which planning applications will be determined, unless there are material planning considerations that indicate otherwise. The policies of this Purbeck Local Plan should be read as a whole and the Table below identifies which of these policies are strategic and which are non-strategic. The Purbeck Local Plan is supported by a number of supplementary planning documents (SPDs) available on the Council's website. Policies contained in the Swanage Local Plan will continue to be used in the consideration of applications within the area covered by that plan alongside the policies contained in this plan once adopted.

(Insert after paragraph 3)

Policies	Strategic or Non-strategic
V1, V2	Strategic
E1, E4, E5, E6, E7, E8, E9,	
E10, E12	
H1, H2, H3, H4, H5, H6, H7,	
H8, H9, H10, H11, H15	
EE1, EE2	
11, 12, 13, 14, 15, 16	
E2, E3	Non-strategic
E11, H12, H13, H14	
EE3, EE4	
17	

Reviewing Local Plans

National Planning Policy recommends that policies in local plans are reviewed to assess whether they need to be updated at least every 5 years and updated as necessary to take account of changing circumstances, changes in national policy and changes in

local housing need. If it becomes apparent that local housing need is expected to change significantly then the relevant policies of the Purbeck Local Plan 2018-34 will be reviewed earlier also taking into consideration work on the preparation of the Dorset Council Local Plan.

Application of the plan

Following local government reorganisation on 1st April 2019, the area covered by this plan now forms part of the area covered by Dorset Council. When adopted by Dorset Council the Purbeck Local Plan will apply to the area formerly covered by Purbeck District Council. Dorset Council has started work on preparing a local plan for the new council area. A Local Development Scheme has been agreed which states that a new plan for the Dorset Council area will be adopted by 2026 enabling early review of the policies for the Purbeck area. Thereafter local plan policies in Dorset Council will be regularly reviewed and updated as necessary in accordance with national policy.

Proposed supplementary Main Modification (SMM) 3: Chapter 2, Vision and Objectives, paragraphs 43 and 44.

Submission draft text:

- 43 The Council has established that delivery of its preferred approach to ensuring that the District's housing needs can be met in sustainable, accessible locations must involve the removal of some land from the green belt at Lytchett Matravers, Upton and Wareham.
- 44 Reflecting the spatial, vision and objectives that have been set out, and the clear preference expressed through the 2018 consultation, policies V1 and V2 below set out the overarching spatial strategy for development in Purbeck. Together with the policies for small sites (H8) employment land (EE1 and EE2) and town and local centres (EE3), these policies provide the direction to establish the general distribution of development across the District over the plan period up until 2034.

Justification for Proposed Further Main Modification:

- To ensure that the local plan is consistent with national planning policy and justified. The Further Proposed Main Modification elaborates on the justification for the council's spatial strategy for meeting the areas housing needs in accordance with national planning policy (paragraph 35 b) of the National Planning Policy Framework states that the council should select an appropriate strategy for meeting an areas need for development, taking account of reasonable alternatives and based on proportionate evidence).
- To ensure that the policies in the local plan are clear and unambiguous. This Further Proposed Main Modification will ensure consistency with other policies in the local plan and Further Proposed Main Modifications listed elsewhere in this schedule.
- To ensure that the local plan is effective. The proposed Main Modification includes an updated reference to the council area following local government re-organisation in Dorset in April 2019.
- This SMM supersedes FMM3 previously presented as a further proposed Main Modification.

Amended text:

43 The Council has established that delivery of its preferred approach to ensuring that Purbeck's housing needs can be met in sustainable, accessible locations must involve the removal of some land from the green belt at Lytchett Matravers, and

Upton. It also needs to reflect the constraints around many settlements, including the towns, whilst also recognising the less constrained nature of land and the relative accessibility of some of the other settlements, notably Wool and Moreton Station/Redbridge Pit.

44 Reflecting the spatial, vision and objectives that have been set out, and the clear preference expressed through the 2018 consultation, policies V1 and V2 below set out the overarching spatial strategy for development in Purbeck, within the context of the settlement hierarchy. Together with the policies for small sites (H8) and employment land (EE1 and EE2), these policies provide the direction to establish the general distribution of development across Purbeck over the plan period up until 2034.

Proposed supplementary Main Modification (SMM) 4: Chapter 2, Vision and Objectives, insert text after paragraph 44

Update and clarification around SMM3 and SMM4

The MM to paragraph 44 is presented as part of SMM3. SMM4 principally relates to inserted text after paragraph 44. For the purposes of the SMM the submission draft text for paragraph 44 has been presented rather than the proposed revision to the draft which is presented as part of SMM3.

Submission draft text

44 Reflecting the spatial, vision and objectives that have been set out, and the clear preference expressed through the 2018 consultation, policies V1 and V2 below set out the overarching spatial strategy for development in Purbeck. Together with the policies for small sites (H8) employment land (EE1 and EE2) and town and local centres (EE3), these policies provide the direction to establish the general distribution of development across the District over the plan period up until 2034.

Justification for proposed Main Modification:

- To ensure that the local plan is consistent with national planning policy. The proposed Main Modification elaborates on the justification for the council's spatial strategy for meeting the areas housing needs in accordance with national planning policy which states that spatial strategies in local plan should be justified (paragraph 35 b) of the National Planning Policy Framework).
- To ensure that the local plan is effective. The proposed Main Modification includes an updated reference to the council area following local government re-organisation in Dorset in April 2019.
- This SMM supersedes MM4 previously presented as a proposed Main Modification.

Amended text:

44 Reflecting the spatial, vision and objectives that have been set out, and the clear preference expressed through the 2018 consultation, policies V1 and V2 below set out the overarching spatial strategy for development in Purbeck. Together with the policies for small sites (H8) employment land (EE1 and EE2) and town and local centres (EE3), these policies provide the direction to establish the general distribution of development across the District over the plan period up until 2034.

(insert after paragraph 44)

Purbeck Local Plan Part 1 (2012) included a settlement hierarchy, which remains unchanged in the table below, apart from the elevation of Moreton Station to a 'key service village' in recognition of the quantum of residential development and supporting infrastructure proposed in this plan.

Towns - The largest settlements with town centres and a range of community facilities		
Swanage, Upton and Wareham		
Key Service Villages - Villages with the highest level of services and		
population, outside the towns		
Bere Regis, Bovington, Corfe Castle, Lytchett Matravers, Sandford, Redbridge Pit / Moreton Station and Wool		
Local Service Villages – Villages needing some growth to sustain vital		
rural services, such as the village school		
Langton Matravers, Stoborough, West Lulworth and Winfrith Newburgh		
Other Villages – Small villages with a limited range of facilities.		
Settlements with a boundary are judged to more influential as a 'local		
hub'		
With a Settlement Boundary: Briantspuddle, Chaldon Herring, Church		
Knowle, East Burton, East Lulworth, Harmans Cross, Kimmeridge,		
Kingston, Lytchett Minster, Studland, Ridge and Worth Matravers		
Without a Settlement Boundary: Affpuddle, Bloxworth, Coombe Keynes, East Knighton, East Stoke, Holton Heath, Morden (East and West), Moreton, Organford and Worgret		

Villages and hamlets not listed above do not form part of the settlement hierarchy and are classed as falling within the open countryside.

The Council has taken account of the size and range of facilities offered in a settlement when determining its position in the settlement hierarchy – for the most part those settlements lower in the hierarchy generally have smaller populations and

comparatively smaller range of services and facilities. The settlements position in the hierarchy is also determined by a judgement around their local influence. Similarly sized settlement with a similar range of facilities may be ranked at different levels in the settlement hierarchy because of their influence as a hub for the local community.

Proposed supplementary Main Modification (SMM) 5: Chapter 2, Vision and Objectives, Policy V1: Spatial strategy for sustainable communities and key diagram

Submission draft policy and 'key diagram':

Policy V1: Spatial strategy for sustainable communities

- 1. To deliver the Council's vision for Purbeck, the Purbeck Local Plan allocates sites for housing as follows:
- a. Allocated sites:
- Moreton Station / Redbridge Pit 490 new homes
- Wool 470 new homes
- Lytchett Matravers 150 new homes
- Upton 90 new homes.

See Policies H4, H5, H6 and H7 for more detail about these allocated sites.

- b. Neighbourhood plan sites at:
- Wareham 300 new homes including windfall
- Bere Regis 105 new homes.
- 2. Purbeck's ageing population will be catered for by the provision of two 65 bed care homes one at Wool and one at Moreton.
- 3. Employment development will be directed to the strategic employment sites at Dorset Innovation Park and Holton Heath and other

identified employment sites (as set out in policy EE1).

4. Subject to meeting all other relevant policies within the Purbeck Local Plan, the Council will consider favourably development proposals on sites identified in policies H4-H8, EE1 and I5 and neighbourhood plans, which deliver the proposed use or mix of uses identified for each site. Development proposals should seek to deliver the indicative number of new homes, other non-residential floorspace and social infrastructure set out for each site.



Key diagram: Purbeck District Council's spatial strategy

Justification for proposed Main Modification:

- To ensure that the local plan is clear and unambiguous. The proposed Main Modification clarifies that extant Swanage Local Plan allocations (to avoid 'double' counting these are categorised as 'major' sites with planning permission in the latest 5-year housing land supply report July 2023), small sites and windfall development form a part of the Council's spatial development strategy for meeting the areas housing needs.
- To ensure that the local plan is consistent with national policy and clear and unambiguous. The proposed Main Modification clarifies the requirements in respect to meeting the housing needs of older people and disabled people. Paragraph 61 of the National Planning Policy Framework states that councils should assess and satisfy the needs for different sizes, types and tenures of homes through planning policies in local plans.
- To ensure that the local plan is justified. The proposed Main Modification reflects updated evidence on sources of housing land supply in Wareham (as referenced in the emerging Wareham Neighbourhood Plan) and the council's understanding on the deliverability of these sites (the land owner has confirmed that the Wareham Hospital site which forms part of the Wareham Neighbourhood Plan allocations in no longer available).
- To ensure that the local plan is clear and unambiguous. The proposed Main Modification clarifies that Policy H8 is a criteria based policy that does not allocate any actual sites.
- To ensure that the local plan is consistent with national planning policy. The proposed Main Modification reflects direction in Chapter 11 of the National Planning Policy Framework, which states that planning policies should promote the effective use of land in meeting the need for homes, including the efficient use of land through appropriate densities (paragraph 122). Where an allocated site also benefits from planning permission the yield of homes referenced in the policy has been updated to reflect the planning permission.
- To ensure that the local plan is clear and unambiguous. The proposed Main Modification will ensure consistency with other policies in the local plan and proposed Main Modifications listed elsewhere in this schedule. The scope of the SMM has been widened to reference consequential changes that update the forecast yields from different sources of housing land supply that are presented in the key diagram. The quantities of anticipated new homes and the references to the yields presented in the key diagram are consistent with other policy references in the local plan. The council is not proposing to materially alter the development strategy for meeting the areas housing needs as part of the SMM. The council has also provided an update to the diagrams description, taking out a reference to District Council following local government re-organisation in Dorset.
- This SMM supersedes MM5 previously presented as a proposed Main Modification.

Amended policy and 'key diagram':

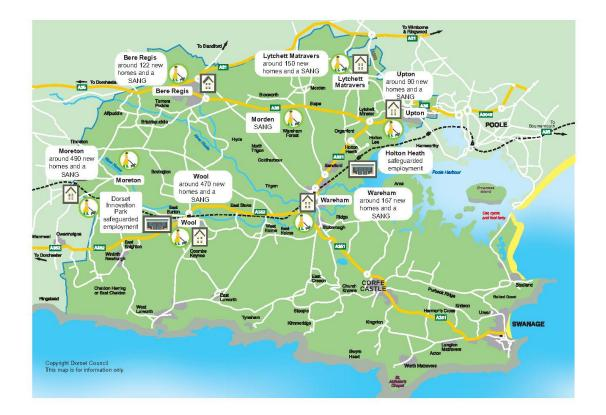
Policy V1: Spatial strategy for sustainable communities

- 1. To deliver the Council's vision for Purbeck, the Purbeck Local Plan makes provision for new housing as follows:
- a. Allocated sites:
- Moreton Station / Redbridge Pit around 490 new homes
- Wool around 470 new homes
- Lytchett Matravers around 150 new homes
- Upton around 90 new homes.

See Policies H4, H5, H6 and H7 for more detail about these allocated sites.

- b. Swanage Local Plan site:
- around 91 homes.
- c. Neighbourhood plan sites at:
- Wareham around 167 new homes (developable within Local Plan period).
- Bere Regis around 122 new homes.
- d. Policy compliant sites including those which would be permitted under the new small sites policy.

- 2. Purbeck's ageing population will be catered for by the provision of around 65 units of extra care facilities Wool and Moreton Station / Redbridge Pit.
- 3. Employment development will be directed to the strategic employment sites at Dorset Innovation Park and Holton Heath and other identified employment sites (as set out in policy EE1).
- 4. Subject to meeting all other relevant policies within the Purbeck Local Plan, the Council will consider favourably development proposals on sites identified in policies H4-H87, EE1 and I5 and neighbourhood plans, which deliver the proposed use or mix of uses identified for each site. Development proposals should seek to deliver the indicative number of new homes, other non-residential floorspace and social infrastructure set out for each site.
- 5. High quality small scale development on unallocated sites within the boundaries of settlements listed in the hierarchy or on small sites, outside the Green Belt, adjoining existing settlement boundaries of towns, key service villages, local service villages and other villages with a settlement boundary will be supported where:
 - the scale of development is proportionate to the size and character of the existing settlement;
 - development does not harm the character and value of any landscape or settlement either individually or cumulatively through the size, appearance and layout of proposed homes;
 - development contributes to a mix of different types and sizes of homes (as specified in relevant policies); and
 - development would not have an adverse effect on the integrity of sites within the national site network (including European sites).



Key diagram: Purbeck's spatial strategy

Proposed supplementary Main Modification (SMM) 6: Chapter 2, Vision and Objectives, paragraphs 45 to 48

Submission draft text:

- 45 The Purbeck Local Plan proposes to remove land from the green belt at Lytchett Matravers, Upton and Wareham to support its strategic policy of spreading housing development across the District.
- 46 Removing land from the green belt will allow new homes to be delivered in sustainable locations around two of the District's towns and one of its larger villages, where there is a strong demand for housing. Suitable Alternative Natural Greenspaces (SANGs) at Lytchett Matravers and Wareham will improve levels of accessibility into the green belt and help to offset some of the impacts of removing land.
- 47 The Council has considered alternative strategies for delivering homes and is satisfied that the proposals to remove land from green belt (which spreads development more evenly across the District) are justified and there are exceptional circumstances because:
 - removing land around Lytchett Matravers, Upton and Wareham will not irrevocably damage the strategic function and purpose of the green belt and will focus some development in the most sustainable locations (in terms of access to facilities) in the District;
 - the majority of homes that will be delivered through the Purbeck Local Plan will not be delivered on green belt;
 - there is limited brownfield land available for housing development in the District but what is available contributes to meeting housing need through windfall projections in the Plan;
 - a spread of homes across the District will better meet housing needs (than focussing all development in the least constrained west of the District) and provide a resilient housing land supply;
 - a greater spread of development will more evenly spread the impacts on infrastructure;
 - there will be effective use of land by delivering homes at an optimum density which respects a site's setting and allows other objectives to be satisfied;

- there will be improved access and recreational use of some remaining green belt by developing SANGs, which will compensate for removing land from the green belt elsewhere; and
- all neighbouring councils have stated that they are unable to help the Council meet its housing needs.
- 48 Green belt boundaries, and settlement boundaries, around Lytchett Matravers, Upton and Wareham will be altered to remove land from the green belt and enlarge existing settlements. These changes are shown on the relevant policies maps.

Justification for Further Proposed Main Modification:

- To ensure that the local plan is effective. The Further Proposed Main Modification is required to ensure that the supporting text is consistent with the spatial strategy relating to the delivery of homes.
- To ensure that the local plan is effective. The proposed Main Modification includes an updated reference to the council area following local government re-organisation in Dorset in April 2019.
- This SMM supersedes FMM6 previously presented as a further proposed Main Modification.

Amended text:

- 45 The Purbeck Local Plan proposes to remove land from the green belt at Lytchett Matravers, and Upton to support its strategic policy of spreading housing development across the plan area.
- 46 Removing land from the green belt will allow new homes to be delivered in sustainable locations around one of Purbeck's towns and one of its key service villages, where there is a strong demand for housing. SANGs at Lytchett Matravers and will improve levels of accessibility into the green belt and help to offset some of the impacts of removing land from the green belt.
- 47 The Council has considered alternative strategies for delivering homes. It is satisfied that the proposals to remove land from the green belt (which spreads development more evenly across Purbeck) are justified and there are exceptional circumstances because:
 - removing land around Lytchett Matravers and Upton will not irrevocably damage the strategic function and purpose of the green belt and will focus some development in the most sustainable locations (in terms of access to facilities) in

Purbeck;

- the majority of homes that will be delivered through the Purbeck Local Plan will not be delivered on green belt;
- there is limited brownfield land available for housing development in Purbeck but what is available contributes to meeting housing need through windfall projections in the Plan;
- a spread of homes across Purbeck will better meet housing needs (rather than focussing all development in the least constrained west of the area) and provide a resilient housing land supply;
- a greater spread of development will more evenly spread the impacts on infrastructure;
- there will be effective use of land by delivering homes at an optimum density which respects a site's setting and allows other objectives to be satisfied;
- there will be improved access and recreational use of some remaining green belt by developing SANGs at Lytchett Matravers, which will compensate for removing land from the green belt elsewhere; and
- all neighbouring councils have stated that they are unable to help the Council meet its housing needs.
- 48 Green belt boundaries, and settlement boundaries, around Lytchett Matravers and Upton will be altered to remove land from the green belt and enlarge existing settlements. These changes are shown on the relevant policies maps.

Proposed supplementary Main Modification (SMM) 8: Chapter 3 Environment, paragraphs 52, 53 and 54

Submission draft text:

- 52 A significant proportion of Purbeck's landscapes are also nationally and internationally recognised for their natural beauty and geological interest. The coastline running between Studland Bay (in the east) and White Nothe (in the west) is designated as part of a World Heritage Site (with the site extending further westwards beyond the Purbeck Local Plan area). The coastline was designated because of the almost continuous sequence of rock formations (spanning the Mesozoic Era) which have contributed to the study of earth sciences over the last 300 years.
- Around 60% of the District (covering approximately 24,250ha) is designated as part of the Dorset Area of Outstanding Natural Beauty (AONB). Most of Purbeck's coastline is also defined as part of a heritage coast. The Dorset AONB Management Plan (2014-2019) provides a strategic framework for its management and the Dorset AONB Landscape Character Assessment (2008) describes the landscape's character with reference to a number of landscape types and character areas.
- 54 The Council is obliged to give great weight to conserving and enhancing the natural beauty, and outstanding value, of these designated landscapes. The National Planning Policy Framework (NPPF) also provides guidance for determining whether there are exceptional circumstances, and public interest, in permitting major development in AONBs (paragraph 172 of the NPPF).

Justification for proposed Main Modification:

- To ensure that the local plan is consistent with national planning policy. The proposed Main Modification is necessary to ensure that the local plan is consistent with national planning policy and guidance around conserving and enhancing the historic environment (paragraph 184 of the National Planning Policy Framework). The council has sought to delete reference to World Heritage Sites (which national planning policy treats as designated heritage assets) in the supporting text relating to Policy E1: Landscape.
- To ensure that the local plan is effective. The proposed Main Modification includes an updated reference to the council area following local government re-organisation in Dorset in April 2019.
- This SMM supersedes MM8 previously presented as a proposed Main Modification.

Amended text:

- Around 60% of Purbeck (covering approximately 24,250ha) is designated as part of the Dorset Area of Outstanding Natural Beauty (AONB). Most of Purbeck's coastline is also defined as part of a heritage coast. The defined heritage coast overlaps with the land designated as part of the Dorset AONB. The Dorset AONB Management Plan (2014-2019) provides a strategic framework for its management and the Dorset AONB Landscape Character Assessment (2008) describes the landscape's character with reference to a number of landscape types and character areas. Neither document forms part of the development plan, but both may contain information which is relevant, and a material consideration, when assessing planning applications.
- 54 The Council is obliged to give great weight to conserving and enhancing the natural beauty, and outstanding value, of these designated landscapes. The National Planning Policy Framework (NPPF) also provides guidance for determining whether there are exceptional circumstances, and public interest, in permitting major development in AONBs (paragraph 177 of the NPPF 2023).

Proposed supplementary Main Modification (SMM) 14: Chapter 3, Environment, paragraph 81

Submission draft text:

81 In Purbeck, Sites of Scientific Special Interest (SSSI), the Dorset Heaths Special Protection Area (SPA), Dorset heaths Special Area of Conservation (SAC), Dorset Heathlands Ramsar site, Poole Harbour Ramsar site, and Poole Harbour SPA are key sites afforded statutory protection through national and European law. A number of additional designations next to, or potentially affected by, development in Purbeck are of relevance when considering direct and in-combination effects of development in the District.

Justification for proposed Main Modification:

- To ensure that the local plan is legally compliant, consistent with national planning policy and effective. The proposed Main Modification ensures that supporting text provides full details of protected sites within the plan area (in accordance with paragraph 174 a) of the National Planning Policy Framework).
- To ensure that the local plan is clear and unambiguous. The proposed Main Modification provides clarification on habitat sites within the plan area.
- To ensure that the local plan is effective. The proposed Main Modification includes an updated reference to both United Kingdom and European law following European Union (Withdrawal) Act 2018.
- This SMM supersedes MM14 previously presented as a proposed Main Modification.

Amended text:

81 In Purbeck, Sites of Scientific Special Interest (SSSI), the Dorset Heaths Special Protection Area (SPA), Dorset Heaths Special Area of Conservation (SAC), Dorset Heathlands Ramsar site, Poole Harbour Ramsar site, St Alban's Head to Durlston Head and Isle of Portland to Studland Cliffs SACs and Poole Harbour SPA are key sites afforded statutory protection through national regulations, legislation and where relevant, European law. A number of additional designations next to, or potentially affected by, development in Purbeck are of relevance when considering direct and in-combination effects of development in the District.

Proposed supplementary Main Modification (SMM) 15: Chapter 3, Environment, paragraph 83 (insertions and deletions)

Submission draft text:

83 Evidence considered through the Habitats Regulations Assessment including Appropriate Assessment demonstrates that the Dorset Heaths are under significant pressure from development. Natural England advises that adverse impacts upon the heathland arise from a range of urban affects, as summarised in the Dorset Heathland Framework 2015-2020 SPD, including damage caused by domestic pets and disturbance by visitors, and equestrian-related development.

Justification for proposed Main Modification:

- To ensure that the local plan is consistent with national planning policy, legally compliant and effective. The proposed Main Modification provides full details of protected sites (in accordance with paragraph 174 a) of the National Planning Policy Framework) within the plan area, and, in accordance with the legal requirements of the Conservation of Habitats and Species (Amendment) (EU Exit) Regulations 2019, screening for likely significant effects undertaken through the council's Habitats Regulation Assessment.
- To ensure that the local plan is clear and unambiguous. The proposed Main Modification provides clarification on habitat sites within the plan area.
- This SMM supersedes MM15 previously presented as a proposed Main Modification.

Amended text:

(insert before paragraph 83)

St Alban's Head to Durlston Head and Isle of Portland to Studland Cliffs SACs.

The Dorset coastline is a World Heritage Site and the two SACs form a single unit of cliffed coastline some 40km in length. The cliffs support two internationally important habitats: the vegetated sea cliffs of the Atlantic and Baltic Coasts and the semi-natural dry grassland and scrubland faces. A number of rare species are associated with the grassland. The HRA identifies that there is potential risk from increased recreation, but visits from new development will be a very small part of the already significant visitor

pressure and the local authority should hold a watching brief.

83 Evidence considered through the Habitats Regulations Assessment including appropriate assessment demonstrates that the Dorset Heaths are under significant pressure from development. Natural England supports the finding of the HRA that adverse impacts upon the heathland arise from a range of urban affects, including harm caused by disturbance and predation by domestic pets and disturbance by visitors, and equestrian-related development.

Proposed Supplementary Main Modification (SMM) 16: Chapter 3, Environment, paragraph 85 (insertions)

Submission draft text:

85. The principle of the heathland buffer areas and a detailed strategy for mitigation are set out more fully within the Dorset Heathland Planning Framework SPD. The approach to mitigation falls into two main areas - managing and encouraging appropriate behaviour when visiting heathland sites and providing alternatives areas of green space for recreation. Suitable Alternative Natural Greenspace (SANG) provide new areas of public open space that are convenient and dog friendly providing an alternative to heathland. The overarching aim of the provision of SANGs is to divert visitor pressure to ensure that there is no net increase in recreation pressure on internationally protected heathland.

Justification for proposed Main Modification:

- To ensure that the local plan is legally compliant and effective. The proposed Main Modification provides full details of protected sites within the plan area.
- To ensure that the local plan is legally compliant and effective. The proposed Main Modification is needed to provide clarification, and context, on the strategy for mitigating the effects of residential development on Dorset heaths.
- To ensure that the local plan is legally compliant. The proposed Main Modification defines the council's commitment to develop an interim strategy and deliver mitigation to avoid adverse impacts (as summarised in the revised Habitats Regulations Assessment) arising from both recreation activity and vehicle emissions on Dorset heaths. The council developed the 'Interim mitigation strategy for heathland habitat sites (2018/19 to 2023/24)' (FMMCD1) during the examination alongside proposed further Main Modifications to policies V2 and I5. The strategy outlines the council's approach to delivery of heathland mitigation projects prior to adoption of the Dorset Council Local Plan.
- This SMM supersedes MM16 previously presented as a proposed Main Modification.

Amended text:

85. The principle of the heathland buffer areas and a detailed strategy for mitigation are set out more fully within the Dorset Heathland Planning Framework SPD. The approach to mitigation falls into two main areas - managing and encouraging appropriate behaviour when visiting heathland sites and providing alternatives areas of green space for recreation. Suitable Alternative Natural Greenspace (SANG) provide new areas of public open space that are convenient and dog friendly providing an alternative to heathland. The overarching aim of the provision of SANGs is to divert visitor pressure to ensure that there is no net increase in recreation pressure on internationally protected heathland.

(insert after paragraph 85)

The Dorset Heathlands Planning Framework 2020-2025 SPD gives guidance on the type, scale and delivery of heathland infrastructure projects (including SANG) and how these and strategic access management and monitoring will be secured. Other development proposals will be considered on a site by site basis and be subject to appropriate assessment in line with the Conservation of Habitats and Species (Amendment) (EU Exit) Regulations 2019 and/or any equivalent relevant legislation or regulations. The proposals may need to provide site specific mitigation.

The Council's 'Interim Mitigation Strategy for Heathland Habitat Sites (2018/19 to 2023/24)' and 'Annual update on interim mitigation projects' (November 2022) outline its approach to the delivery of strategic (i.e. heathland infrastructure projects for development which does not deliver site specific mitigation as part of the proposals) heathland infrastructure projects for the Purbeck area up to the date when the council expects to adopt the emerging Dorset Council Local Plan. The Council's approach identifies several 'priority' mitigation projects for delivery, which between them are estimated to have capacity to mitigate for around 680 new homes. The table below summarises the estimated mitigation capacity from each of the 'priority' mitigation projects.

Priority mitigation project	Estimated mitigation capacity expressed in numbers of homes
Wild Woodbury Heathland Infrastructure	Around 430 homes
Project, Bere Regis	
Extension to French's Farm SANG, Upton	Around 150 homes
Securing excess mitigation capacity from	Around 100 homes
Flowers Drove SANG, Lytchett Matravers	

The Council will monitor planning permissions for development within the 5km area around Dorset Heaths and progress on the delivery of the priority mitigation projects identified above. In circumstances, where there is an anticipated deficit in the quantities of mitigation for homes that are expected to be delivered during the interim period, the Council will seek to develop and deliver further heathland infrastructure projects as required.

Air quality monitoring shows that heathlands are exceeding the critical loads for pollutants such as nitrogen oxides and ammonia resulting from multiple sources including vehicle emissions. New housing and other developments can result in additional traffic and further deterioration of the protected sites. An interim air quality mitigation strategy will cover the period to 2025 and provide confidence that short term growth can be achieved without adverse effects on site integrity from air pollution. As necessary, a longer term approach will be established to address the cumulative impacts of development on air quality as part of the new Dorset Council Local Plan supported by additional evidence such as traffic modelling and air quality monitoring.

Proposed supplementary Main Modification (SMM) 86: Chapter 3, Environment, Paragraphs 86. to 91.

Submission draft text:

- 86 Poole Harbour provides a resource for a variety of local businesses and port activities. The quality of the natural environment in Dorset makes it an attractive place to live, work and for recreation and leisure. However, increasing nitrogen levels from sewage and agriculture are contributing to the growth of algal mats in the harbour, restricting the growth, distribution and variety of important food available for wading birds protected under European law and smothering estuarine habitats. Evidence shows that there are two particular pressures on the harbour: nitrate pollution; and recreational issues. The Poole Harbour Nutrient Management Plan identifies a need to reduce nitrogen in the harbour. The majority of nitrogen is generated by agriculture, but a proportion is generated from human sewage.
- 87 The Council, in planning for population growth and tourism, has to ensure that additional nitrogen from sewerage generated by such developments in the catchment of Poole Harbour is mitigated. Mitigation can be 'direct' through upgrading sewage treatment works or 'indirect' by offsetting the nitrogen generated from new development by taking land out of a nitrogen intensive use, e.g. fields where nitrogen fertiliser is applied, or projects based on alternative technologies to remove nitrogen from water courses or effluent.
- 88 The joint Nitrogen Reduction in Poole Harbour SPD 2017, sets out an approach to calculating the impact of development and calculation of appropriate developer contributions or other obligations to enable mitigation of the adverse effects of development.
- 89 Recreational pressures can also have a harmful effect on Poole Harbour. More activity within the harbour and on the shoreline, through activities like boating and dog walking, can disturb protected birds. The Council is working with the Borough of Poole on the development of a Recreation in Poole Harbour SPD. This SPD will provide detailed guidance on potential mitigation for development and projects to mitigate potential harm to Poole Harbour.
- 90 The Poole Harbour Aquatic Management Plan (2006), supported by the Poole Harbour Steering Group of which the Council is a member, considers ways of maintaining sustainable levels of economic and social activity within the harbour and its hinterland, while protecting its natural environment.
- 91 The Recreation in Poole Harbour SPD is intended to facilitate small developments coming forward which individually

would be unable to provide sufficient mitigation measures over the necessary timescale.

Justification for proposed supplementary Main Modification:

- To ensure that the local plan is legally compliant and effective. The proposed supplementary Main Modifications were prepared in response to updated guidance (issued in March 2022) from Natural England which re-defined understanding of the scope and nature of the nutrient pollution issue effecting Poole Harbour habitat site. Natural England's guidance clarified that both nitrogen and phosphorus were contributing to the unfavourable condition of the harbour. The proposed supplementary Main Modifications re-define the scope of the issue to reference nutrients and outline a possible approach to mitigation, taking account of the legislative requirements on this issue in the Levelling Up and Regeneration Bill and Natural England's nutrient mitigation scheme for developers.
- To ensure that the local plan is effective. The proposed Main Modification includes an updated reference to both United Kingdom and European law following European Union (Withdrawal) Act 2018.

Amended text:

- 86 Poole Harbour provides a resource for a variety of local businesses and port activities. The quality of the natural environment in Dorset makes it an attractive place to live, work and for recreation and leisure. However, increasing nitrogen and phosphorus levels from wastewater and agricultural processes are contributing to the growth of algal mats in the harbour, restricting the growth, distribution and variety of important food available for wading birds protected under the Conservation of Habitats and Species (Amendment) (EU Exit) Regulations 2019 and European law and smothering estuarine habitats. Evidence shows that there are two particular pressures on the harbour: nutrient pollution; and recreational issues.
- 87 Most of the nutrient load in Poole Harbour arises from agricultural activity, but a proportion (approximately 15%) is generated from wastewater arising from urban areas. Currently there is concern over raised levels of both nitrogen and phosphorus and hence both phosphorus and nitrogen levels need to be reduced. However, the science suggests that if phosphorus levels within the harbour are reduced to below a threshold level⁶, the need for further reductions in

⁶ Poole Harbour Consent Order Technical Investigation and Recommendations, Results and recommendations from the schedule of work under High Court of Justice Consent Order (CO/3029/2015) 11 February 2021.

phosphorus would not be necessary.

The Levelling Up and Regeneration Bill includes provision for the Secretary of State to require wastewater treatment works within nutrient sensitive catchments to be upgraded to achieve the nutrient pollution standard. It is expected that the legal requirement would apply to sufficient wastewater treatment works within the Poole harbour catchment to achieve a threshold level thereby removing the need for development specific phosphorus mitigation. At the time of writing, the Levelling up and Regeneration Bill is in the final stages of its passage through parliament leaving a level of uncertainty around the future need for phosphorus mitigation.

(insert after paragraph 88)

In planning for development that would result in an increase in nutrient loading within the Poole Harbour catchment, applicants will need to ensure that any additional nutrient loading arising from development to Poole Harbour is in accordance with the Conservation of Habitats and Species (Amendment) (EU Exit) Regulations 2019, or any equivalent relevant legislation or regulations.

Where a development would increase the nutrient loading within the Poole Harbour catchment and if the Regulations (or any equivalent legislation) require or necessitate nutrient neutrality, it will be the responsibility of the applicant to demonstrate that this would be achieved. Such circumstances may include mitigation in the form of on-site measures, by working with third parties to secure nutrient mitigation or by working with the Council to secure nutrient mitigation. Where nutrient mitigation proposals are required, they will need to be agreed with the Council prior to planning permission being given for the development and the council will need to have some degree of certainty over the delivery and maintenance of the mitigation for the lifetime of the development proposed. The amount of additional nutrient load arising from the development, and therefore the amount of mitigation required, will need to be assessed and evidenced with detailed calculations using a robust methodology.

The joint Nitrogen Reduction in Poole Harbour Supplementary Planning Document (SPD) 2017, sets out an approach to calculating nitrogen loads from development and to securing the necessary mitigation. Since this was adopted, Natural England have provided new direction around calculating nutrient load, necessitating a review of the SPD. In the interim, whilst this review is

being undertaken, the Poole Harbour nutrient calculator⁷ should be used to calculate the nutrient loading arising from residential development.

- 89 Recreational pressures can also have a harmful effect on Poole Harbour. More activity within the harbour and on the shoreline, through activities like boating and dog walking, can disturb protected birds. The Council has adopted Poole Harbour Recreation 2019-2024 Supplementary Planning Document (SPD). This SPD provides detailed guidance on potential mitigation for development and projects to mitigate potential harm to Poole Harbour.
- 90 The Poole Harbour Aquatic Management Plan (2006), supported by the Poole Harbour Steering Group of which the Council is a member, considers ways of maintaining sustainable levels of economic and social activity within the harbour and its hinterland, while protecting its natural environment.
- 91 The Recreation in Poole Harbour SPD is intended to facilitate small developments coming forward which individually would be unable to provide sufficient mitigation measures over the necessary timescale.

⁷ As part of its direction on the nutrient pollution issue (March 2022) Natural England have prepared a 'Poole Harbour nutrient budget calculator'. The calculator is published on the council's website.

Proposed supplementary Main Modification (SMM) 18: Chapter 3, Environment, paragraph 95

Submission draft text:

Corfe Castle Site of Special Scientific Interest (SSSI)

95 Natural England will be consulted on additional residential development proposals within the Corfe Common SSSI 400 metre buffer to assess any potential impact upon the wetland habitat of the southern damselfly, a protected species.

Justification for proposed Main Modification:

- To ensure that the local plan is legally compliant. The proposed Main Modification clarifies the difference in approach between Corfe Common and other protected heathlands designated as Special Protection Areas (SPA), Special Areas of Conservation (SAC) and Sites of Special Scientific Interest (SSSI).
- To ensure that the local plan is effective and legally compliant. The proposed Main Modification outlines the need to screen for likely effects from any new development around Corfe Common, and the requirement for any adverse effects on the integrity of the habitat site to be avoided.
- This SMM supersedes MM18 as previously presented as a proposed Main Modification.

Amended text:

Corfe Common Site of Special Scientific Interest (SSSI) (part of the Dorset Heaths SAC and Dorset Heathlands Ramsar)

95 Corfe Common is a designated SAC, listed Ramsar site and SSSI, but not a SPA. Its protected wetland and grassland habitats are home to the southern damselfly and the 400m heathland consultation area does not automatically exclude residential development as indicated in Policy E8(a) for all other heathlands. All development within a 400m consultation area will be considered on a site by site basis by Natural England. Residential applications may be acceptable if the likely significant effects on Corfe Common can be avoided/mitigated. Development within 5km of Corfe Common are subject to the same mitigation requirement for impacts on heathlands in general.

Proposed supplementary Main Modification (SMM) 19: Chapter 3, Environment, Policy E7

Submission draft policy:

Policy E7: Conservation of protected sites

Development will only be permitted where it would not lead to an adverse effect upon the integrity, either alone or in-combination, directly or indirectly, of nationally, European and internationally protected nature conservation sites.

The Council will determine applications adversely affecting these sites in accordance with the recommendation of the relevant assessments under the Habitats Regulations and Supplementary Planning Documents as appropriate.

Justification for proposed Main Modification:

- To ensure that the local plan is legally compliant and effective. The proposed Main Modification deletes the reference to Supplementary Planning Documents or other standalone documents in the policy as this would give them status as part of the development plan without these documents being subject to the same statutory processes of preparation, consultation and examination (as specified in the Planning and Compulsory Purchase Act 2004 and Town and County Planning (Local Planning) (England) Regulations 2012.
- This SMM supersedes MM19 as previously presented as a proposed Main Modification.

Amended policy:

Policy E7: Conservation of protected sites

Development will only be permitted where it would not lead to an adverse effect upon the integrity, either alone or in-combination with other plans and projects, directly or indirectly, of nationally, European and internationally protected nature conservation sites.

The Council will determine applications adversely affecting these sites in accordance with the recommendation of the relevant assessments under the Conservation of Habitats and Species (Amendment) (EU Exit) Regulations 2019 or any equivalent relevant legislation or regulations and policies E8 and E9, or appropriate to the adverse effects identified.

Proposed supplementary Main Modification (SMM) 20: Chapter 3, Environment, Policy E8

Submission draft policy:

Policy E8: Dorset heathlands

Development will only be permitted where it would not lead to an adverse effect upon the integrity, either alone or in-combination, directly or indirectly, of heathlands protected at the national, European and international level for their biodiversity.

To ensure that sites are not harmed, residential development involving a net increase in dwellings or other uses such as tourist accommodation and equestrian-related development:

- a. will not be permitted within 400 metres of heathland, as shown on the policies map, unless, as an exception, the type and occupier of residential development would not have an adverse effect upon the sites' integrity (e.g. nursing homes such as those limited to advanced dementia and physical nursing needs); and
- b. between 400 metres and 5km of heathland such development will provide mitigation in accordance with the advice set out in the Dorset Heathlands Supplementary Planning Framework 2015-2020 SPD or appropriate to the adverse effects identified.

Justification for proposed Main Modification:

- To ensure that the local plan is legally compliant and effective. The proposed Main Modification deletes the reference to Supplementary Planning Documents or other standalone documents in the policy as this would give them status as part of the development plan without these documents being subject to the same statutory processes of preparation, consultation and examination (as specified in the Planning and Compulsory Purchase Act 2004 and Town and County Planning (Local Planning) (England) Regulations 2012.
- To ensure that the local plan is legally compliant and is effective. The proposed Main Modification outlines the need to screen for likely effects from any new development around Dorset heathlands and Corfe Common, and the requirement for any adverse effects on the integrity of the habitat site to be avoided.

- To ensure that the local plan is legally compliant and is effective. The proposed Main Modification provides site specific clarification when assessing planning applications within a 400 metre area of Corfe Common Special Protection Areas (SPA), Special Areas of Conservation (SAC) and Sites of Special Scientific Interest (SSSI).
- To ensure that the local plan is effective. The proposed Main Modification includes an updated reference to both United Kingdom and European law following European Union (Withdrawal) Act 2018.
- This SMM supersedes MM20 previously presented as a proposed Main Modification.

Amended policy:

Policy E8: Dorset heathlands

Development will only be permitted where it would not lead to an adverse effect upon the integrity, either alone or in-combination with other plans and projects, directly or indirectly, of heathlands protected at the national, European and international level for their biodiversity.

Recreational effects

To ensure that sites are not harmed, residential development involving a net increase in dwellings or other uses such as tourist accommodation and equestrian-related development:

- a. will not be permitted within 400 metres of heathland, as shown on the policies map, unless, as an exception, the type and occupier of residential development is restricted in perpetuity to those who would not have an adverse effect upon the sites' integrity (e.g. nursing homes such as those limited to advanced dementia and physical nursing needs) (with the exception of Corfe Common see below); and
- b. may be permitted between 400 metres and 5km of heathland if the Council is satisfied that mitigation measures avoid adverse effects on protected heathland.

The impacts of other non-residential development proposals on protected heathlands will be considered on a site by site basis and be appropriately assessed in line with national legislation, regulations and European law. The proposals may need to provide bespoke mitigation.

All development within a 400m consultation area around Corfe Common will be considered on a case by case basis in consultation with Natural England. Residential applications may be acceptable if the applicant can demonstrate that likely significant effects on Corfe Common can be avoided or mitigated.

Air quality:

To ensure that European heathland sites are not harmed new housing and other developments which result in additional traffic and contribute to the further deterioration of the protected sites, will require mitigation measures relating to air quality impacts. These will be necessary to avoid adverse effects on the integrity of protected heathland.

Policy I1 identifies how the mitigation will be secured.

Proposed supplementary Main Modification (SMM) 21: Chapter 3, Environment, Policy E9.

Submission draft text:

Policy E9: Poole Harbour

Proposals for development will not be permitted that would lead to any adverse effects upon the integrity, either alone or in combination directly or indirectly of the Poole Harbour SPA, SSSI and Ramsar site.

Nitrogen neutrality

Development proposals for any net increase in homes, tourist accommodation or a tourist attraction, will provide mitigation in accordance with the advice set out in The Nitrogen Reduction in Poole Harbour SPD, if the sewerage drains into the Poole Harbour catchment.

Recreational effects

The Council is working with the Borough of Poole to develop a Recreation in Poole Harbour SPD. Development proposals for any net increase in homes, tourist accommodation or a tourist attraction around the edges of the harbour (as defined in the SPD) will need to avoid or mitigate adverse impacts arising from recreational activity on Poole Harbour.

Justification for proposed supplementary Main Modification:

- To ensure that the local plan is legally compliant and effective. The proposed Main Modification deletes the reference to Supplementary Planning Documents or other standalone documents in the policy as this would give them status as part of the development plan without these documents being subject to the same statutory processes of preparation, consultation and examination (as specified in the Planning and Compulsory Purchase Act 2004 and Town and County Planning (Local Planning) (England) Regulations 2012.
- For clarity and to ensure the local plan is legally compliant and effective. The proposed Main Modification clarifies the requirement to screen for likely effects from any new development within the drainage catchment for, and in a recreational zone

around, Poole Harbour. The proposed Main Modification also includes a requirement for any adverse effects on the integrity of the habitat site to be avoided in accordance with The Conservation of Habitats and Species (Amendment) (EU Exit) Regulations 2019.

- To ensure that the local plan is legally compliant and effective. The proposed supplementary Main Modifications were prepared in response to updated guidance (issued in March 2022) from Natural England which re-defined understanding of the scope and nature of the nutrient pollution issue effecting Poole Harbour habitat site. Natural England's guidance clarified that both nitrogen and phosphorus were contributing to the unfavourable condition of the harbour. The proposed supplementary Main Modifications re-define the scope of the issue to reference nutrients and include a requirement to ensure that development is nutrient neutral.
- This SMM supersedes MM 21 previously presented as a proposed Main Modification.

Amended policy:

Policy E9: Poole Harbour

Development will only be permitted where it would not lead to an adverse effect upon the integrity, either alone or in combination with other plans and projects directly or indirectly of the Poole Harbour SPA, SSSI and Ramsar site.

Nutrient neutrality

Development proposals that would result in an increase in nutrient loading within the Poole Harbour catchment, will need to demonstrate compliance with the Conservation of Habitats and Species (Amendment) (EU Exit) Regulations 2019 or any equivalent relevant legislation or regulations. If required, this may include the provision of appropriate avoidance/mitigation measures to ensure development is 'nutrient neutral' and that the development would not have an adverse effect on the integrity of the Poole Harbour SPA, SSSI and Ramsar site due to increased nutrient loading.

Recreational effects

Development proposals for any net increase in homes, tourist accommodation or a tourist attraction around the edges of the harbour (as defined on the local plan policies map) will need to make provision for avoidance/mitigation measures to ensure that additional effects arising from recreational activity do not have an adverse effect on the integrity of the site.

The impacts of other development proposals on Poole Harbour will be considered on a site by site basis and be subject to appropriate assessment in line with national legislation and the Habitats Regulations. Development proposals should, therefore, be accompanied by information reasonably required to undertake an appropriate assessment, and full details of any proposed site specific mitigation.

Policy I1 identifies how the mitigation will be secured.

Proposed supplementary Main Modification (SMM) 24: Chapter 3, Environment, Policy E12

Submission draft policy:

Policy E12: Design

The Council will expect proposals for all development and other works to demonstrate a high quality of design that:

- a. positively integrates with their surroundings;
- b. reflects the diverse but localised traditions of building materials found across the District;
- c. limits the opportunities for crime and anti-social behaviour;
- d. where appropriate supports and promotes sustainable modes of transportation;
- e. avoids and mitigates any harmful impacts from overshadowing, overlooking, noise and any other adverse impacts including light pollution from artificial light on local amenity;
- f. supports biodiversity through sensitive landscaping and in-built features;
- g. minimises energy consumption, including where possible inclusion of renewable energy;
- h. supports the efficient use of land taking account of capacity in existing infrastructure and services, access to sustainable means of transport, the local area's prevailing character and the requirement to deliver high quality buildings and places; and
- i. provides buildings which are accessible to all.

Justification for proposed Main Modification:

• To ensure that the local plan is effective and consistent with national planning policy. The proposed Main Modification clarifies the relationship between the council's strategic design policy in the local plan and non-strategic design policies in neighbourhood plans (in accordance with paragraph 21 of the National Planning Policy Framework).

- To ensure that the local plan is effective. The proposed Main Modification includes an updated reference to the council area following local government re-organisation in Dorset in April 2019.
- This SMM supersedes MM24 previously presented as a proposed Main Modification.

Amended policy:

Policy E12: Design

The Council will expect proposals for all development and other works to demonstrate a high quality of design that:

- a. positively integrates with their surroundings;
- b. reflects the diverse but localised traditions of building materials found across Purbeck;
- c. limits the opportunities for crime and anti-social behaviour;
- d. where appropriate supports and promotes sustainable modes of transportation;
- e. avoids and mitigates any harmful impacts from overshadowing, overlooking, noise and any other adverse impacts including light pollution from artificial light on local amenity;
- f. supports biodiversity through sensitive landscaping and in-built features;
- g. minimises energy consumption, including where possible inclusion of renewable energy;
- h. supports the efficient use of land taking account of capacity in existing infrastructure and services, access to sustainable means of transport, the local area's prevailing character and the requirement to deliver high quality buildings and places; and
- i. provides buildings which are accessible to all.

Locally distinctive design

Local policies in neighbourhood development plans should support the general principles around achieving high quality design. Where justified with robust local evidence local planning policies in neighbourhood development plans may provide additional detail around locally distinctive characteristics and set out a distinctive approach or local requirements in respect to the design of development.

Proposed supplementary Main Modification (SMM) 25: Chapter 4, Housing, Paragraph 110 and 111 (insertions and deletions)

Submission draft text:

- 110 The 2018 SHMA update indicates a local housing need of 168 homes per year. For the period covered by this Purbeck Local Plan from 2018 to 2034 this equates to the need to provide 2,688 homes across the District. The ratio between median house prices and workplace earnings in Purbeck in 2017 stood at 11.1. To take into account this overall challenge to affordability in Purbeck, in accordance with the government's standard methodology, the local housing need assessment incorporates a 42% uplift to take into consideration the need for affordable housing. Having thoroughly reviewed future opportunities for investment or economic growth in Purbeck, the Council is satisfied that no other special circumstances exist to justify identification of a higher local housing need.
- 111 As highlighted throughout this Purbeck Local Plan, there are a number of significant constraints upon development across the District. Significant areas are protected through environmental and landscape designations or fall within the South East Dorset Green Belt. As part of the plan preparation and site selection process, the Council has considered whether the District has the capacity to meet its assessed local housing need figure in full. A key conclusion from this process was the identification of a requirement to release land previously in the green belt to the east of the District. Prior to reaching this conclusion, the Council assessed all its reasonable options and engaged in discussions with its neighbours, to establish what capacity they might have to provide additional homes that would remove the need for release of green belt in Purbeck. Discussions established that these local authorities were also facing challenges in accommodating their own identified housing needs given the environmental constraints and green belt designations in their areas. Consequently, none of Purbeck's neighbouring councils have offered to meet some of Purbeck's identified housing need.

Justification for proposed Main Modification:

- To ensure consistency with national policy, and guidance. The proposed Main Modification is needed to ensure consistency with the method for calculating the local housing need.
- To ensure that the local plan is justified and positively prepared. The proposed Main Modification reflects updated evidence relating to housing land supply, and the requirement to review capped assessment of housing need.

- To ensure that the local plan is effective. The proposed Main Modification reflects, and ensures consistency with, other proposed Main Modifications listed in this schedule.
- This SMM supersedes MM25 presented as a proposed Main Modification.

Amended text:

- 110 Using the standard methodology for calculating local housing need, and after applying the necessary cap, the Council has calculated an annual need for 186 new homes per year. For the period covered by this Purbeck Local Plan from 2018 to 2034 this equates to the need to provide 2,976 homes across Purbeck. Having thoroughly reviewed future opportunities for investment or economic growth in Purbeck, the Council is satisfied that no other special circumstances exist to justify identification of a higher local housing need. The Council is committed to reviewing and considering an update, to the strategic policies in this local plan as part of the preparations of the Dorset Council Local Plan in order to ensure that any changes in local housing need can be addressed appropriately.
- 111 As highlighted throughout this Purbeck Local Plan, there are a number of significant constraints upon development across the plan area. Significant areas are protected through environmental and landscape designations or fall within the South East Dorset Green Belt. As part of the plan preparation and site selection process, the Council has considered whether the Purbeck has the capacity to meet its assessed local housing need figure in full. A key conclusion from this process was the identification of a requirement to release land previously in the green belt to the east of the plan area. Prior to reaching this conclusion, the Council assessed all its reasonable options and engaged in discussions with its neighbours, to establish what capacity they might have to provide additional homes that would remove the need for release of green belt in Purbeck. Discussions established that these local authorities were also facing challenges in accommodating their own identified housing needs given the environmental constraints and green belt designations in their areas. Consequently, none of Purbeck's neighbouring councils have offered to meet some of Purbeck's identified housing need.

Proposed supplementary Main Modification (SMM) 26: Chapter 4, Housing, Policy H1

Submission draft policy:

Policy H1: Local housing requirement

Over the plan period of 2018 to 2034, at least 2,688 homes will be required to enable the District to meet its identified housing need, equivalent to 168 homes per year. In line with national planning policy and guidance, the local housing requirement will be reviewed at least every five years and housing delivery will be monitored annually in line with national planning policy and guidance.

Across Purbeck, six neighbourhood plan areas have been designated. The Council will work with each of the existing, and any emerging or future, neighbourhood plan groups to determine the housing requirement for the designated area.

- To ensure the local plan is consistent with national policy and guidance. The proposed Main Modification is needed to ensure that the assessment of local housing need in the council's plan is consistent with the method for calculating local housing need in national policy and guidance.
- To ensure that the local plan is positively prepared and justified. The proposed Main Modification reflects updated evidence relating to housing land supply.
- To ensure that the local plan is clear and unambiguous. The proposed Main Modification is needed to reflect, and ensure consistency with, other proposed Main Modifications listed in this schedule.
- This SMM supersedes MM26 previously presented as a proposed Main Modification.

Amended policy:

Policy H1: Local housing requirement

Over the plan period of 2018 to 2034, at least 2,976 homes will be required to enable Purbeck to meet its identified local housing need, equivalent to 186 homes per year. In line with national planning policy and guidance, the local housing need figure will be reviewed as part of preparation of the Dorset Council Local Plan to ensure that any changes in local housing need can be addressed appropriately. Housing delivery will be monitored annually in line with national planning policy and guidance.

Across Purbeck, six neighbourhood plan areas have been designated. The table below identifies a housing requirement for designated neighbourhood areas where a made, or emerging, neighbourhood plan allocates land for new homes in support of the Council's strategy for meeting Purbeck's housing needs.

Designated Neighbourhood Areas	Housing requirement for neighbourhood area
Arne	Emerging neighbourhood plan does not seek to allocate housing sites, no specific housing requirement in accordance with the Council's housing strategy.
Bere Regis	Allocated housing sites in made neighbourhood plan for 122 new homes (the requirement identified in the neighbourhood plan has been updated to reflect the numbers of homes in extant planning permissions and new evidence on deliverability that has emerged after the plan was made).
Lytchett Matravers	Made neighbourhood plan does not seek to allocate any housing sites, no specific housing requirement in accordance with the Council's housing strategy beyond the number of homes allocated in this Plan.
Wareham	Identified housing sites in emerging neighbourhood plan for 167 new homes (the requirement identified in the neighbourhood plan has been updated to reflect new evidence on deliverability that has emerged after the plan was made).
West Lulworth	Currently no intention to prepare neighbourhood plan, no specific housing requirement in accordance with the Council's housing strategy.

Wool	Emerging neighbourhood plan does not seek to allocate housing sites, no specific housing requirement in accordance with the Council's housing
	strategy beyond the number of homes allocated in this Plan.

Proposed supplementary Main Modification (SMM) 27: Chapter 4, Housing, paragraph 114

Submission draft text:

- 114 Purbeck's housing need is calculated using the standard methodology introduced in the NPPF from July 2018 which requires 168 homes per year to be built in Purbeck. Over the plan period of 16 years, this results in a total requirement of 2,688 homes. As the Purbeck Local Plan replaces the adopted PLP1, any other housing allocations from PLP1, not included in current or new plans, will not contribute towards meeting the housing requirement of 2,688 homes. The plans that will set out where the 2,688 homes will be delivered are the Purbeck Local Plan, the Swanage Local Plan, and any neighbourhood plans with housing allocations. The allocations needed to meet Purbeck's housing needs are split between:
 - Swanage Local Plan this plan was adopted in 2017 and runs until 2027. It plans for 200 homes in settlement
 extensions. Of these, 150 can be included towards meeting Purbeck's housing need, as 50 were allocated for 2017-18
 delivery (before the period when the Purbeck Local Plan comes into effect).
 - Bere Regis Neighbourhood Plan referendum and adoption is expected in 2019 allocating 105 homes.
 - Wareham Neighbourhood Plan referendum and adoption is expected in 2019 and it is planning to deliver 300 homes.
 - This Purbeck Local Plan plans for the remainder of the housing need. The table in Policy H2 sets out the total spread of where Purbeck's housing requirement of 2,688 homes will be met.

- To ensure that the local plan is consistent with national planning policy and guidance. The proposed Main Modification is needed to ensure local plan policies reflect the 'standard method' for calculating housing need.
- To ensure that the local plan is justified. The proposed Main Modification reflects updated evidence relating to housing land supply.
- To ensure that the local plan is effective. The proposed Main Modification reflects, and ensures consistency with, other proposed Main Modifications listed in this schedule.
- This SMM supersedes MM27 previously presented as a proposed Main Modification.

Amended text:

- 114 Purbeck's housing need is calculated using the standard methodology introduced in the NPPF from July 2018 which requires 186 homes per year to be built in Purbeck. Over the plan period of 16 years, this results in a total requirement of 2,976 homes. As the Purbeck Local Plan replaces the adopted PLP1, any other housing allocations from PLP1, not included in current or new plans, will not contribute towards meeting the housing requirement of 2,976 homes. The plans that will set out where the homes will be delivered are the Purbeck Local Plan, the Swanage Local Plan, and any neighbourhood plans with housing allocations. The allocations (where appropriate the yields from allocations in adopted plans has been updated to reflect emerging evidence, e.g. extant planning permissions) which contribute towards meeting Purbeck's housing needs are split between:
 - Swanage Local Plan this plan was adopted in 2017 and runs until 2027. It plans for 200 homes in settlement extensions. Of these, 91 can be included towards meeting Purbeck's housing need.
 - Bere Regis Neighbourhood Plan adoption 25 June 2019 delivering122 homes. (The expected yield of homes in the neighbourhood plan has been updated to reflect the numbers of homes in extant planning permissions and new evidence that has emerged after the plan was made).
 - Wareham Neighbourhood Plan adoption 8 November 2021 and delivering 167 homes. (The expected yield of homes identified in the neighbourhood plan has been updated to reflect new evidence on deliverability that has emerged after the plan was made).
 - The table in Policy H2 sets out the total spread of where Purbeck's housing requirement of 2,976 homes will be met.

Proposed supplementary Main Modification (SMM) 28: Chapter 4, Housing, paragraphs 116 and 117

Submission draft text:

- 116 The Council's approach to identifying suitable sites for new homes includes the identification of two housing site allocations with 470 houses at Wool and up to 490 houses at Moreton Station/Redbridge Pit. The approach established by the Council has also established that exceptional circumstances exist for amendment to the green belt boundaries at Upton and at Lytchett Matravers to release land for residential development. These amendments will allow approximately 240 homes to be built at extensions to these settlements (90 houses at Upton and 150 houses at Lytchett Matravers), which will contribute towards providing a balanced spread of housing development across the District. In addition, revisions will be made to the green belt boundary, contributing towards the provision of a minimum of 300 additional homes across the Wareham Neighbourhood Planning Area, and thereby enabling important, sustainable growth in this area of Purbeck. At least 100 homes will be delivered in Bere Regis through the Neighbourhood Plan.
- 117 The Housing Trajectory demonstrates how housing will be delivered throughout the plan period. The housing requirement for Purbeck will therefore be delivered through a combination of specific allocated sites in the Purbeck Local Plan and additional plans as well as windfall in existing settlements and small sites next to existing settlements. The windfall allowance shown in the trajectory includes Swanage, Wareham and Bere Regis, in addition to the allocated sites allowance in their respective plans. For Wareham 300 homes will be provided, including site allocations and windfall. The Council needs to ensure that sufficient sites are identified to support the level of growth set out in the plan, together with evidence of windfall allowance, across the timeframe for likely delivery. The housing trajectory below demonstrates how housing will be delivered throughout the plan period from 2018 to 2034.

- To ensure that the local plan is consistent with national planning policy and guidance. The proposed Main Modification reflects the 'standard method' for calculating housing need.
- To ensure that the local plan is justified. The proposed Main Modification reflects updated evidence relating to housing land supply.
- To ensure that the local plan is effective. The proposed Main Modification reflects, and ensures consistency with, other proposed Main Modifications listed in this schedule.

- To ensure that the local plan is consistent with national planning policy. The proposed Main Modification reflects the National Planning Policy Framework which encourages councils to make effective use of land in meeting the need for homes, including efficient use of land through appropriate densities (paragraph 122).
- To ensure that the local plan is consistent with national planning policy. The proposed Main Modification reflects paragraph 68 of the National Planning Policy Framework which includes a requirement to accommodate at least 10% of housing requirements on sites no larger than one hectare.
- This SMM supersedes MM28 previously presented as a proposed Main Modification.

Amended text:

116 The Council's approach to identifying suitable sites for new homes includes the identification of housing site allocations at Wool (around 470 houses) and at Moreton Station/Redbridge Pit (around 490 houses). The approach established by the Council has also established that exceptional circumstances exist for amendment to the green belt boundaries at Upton and at Lytchett Matravers to release land for residential development. These amendments will allow approximately 240 homes to be built at extensions to these settlements (90 houses at Upton and 150 houses at Lytchett Matravers), which will contribute towards providing a balanced spread of housing development across the plan area. In addition around 167 additional homes will be delivered across the Wareham Neighbourhood Planning Area, and thereby enabling important, sustainable growth in this area of Purbeck. Around 122 homes will be delivered in Bere Regis through the Neighbourhood Plan.

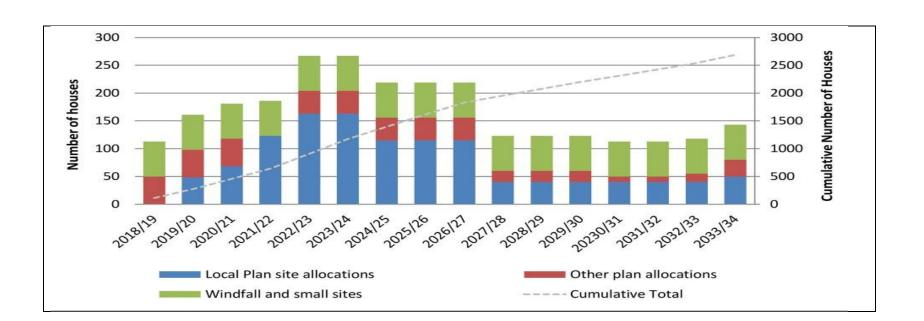
(Insert after paragraph 116)

The housing sites identified by the council in Policy H2 include small and medium sized sites (i.e. those sites which are no larger than one hectare). Some of these sites already have planning permission, others are allocated for development in made and emerging Neighbourhood Plans or are those sites which the council has identified as potentially suitable small sites for the purposes of Policy H8. These sites have capacity to deliver around 14% of Purbeck's housing requirement and are identified in Appendix 2 of this local plan.

117 The Housing Trajectory demonstrates how housing will be delivered throughout the plan period. The housing requirement for Purbeck will therefore be delivered through a combination of specific allocated sites in the Purbeck Local Plan and additional plans as well as extant planning permissions, windfall in existing settlements and small sites next to existing

settlements. The windfall allowance shown in the trajectory includes Swanage, Wareham and Bere Regis, in addition to the allocated sites allowance in their respective plans. The Council needs to ensure that sufficient sites are identified to support the level of growth set out in the plan, together with evidence of windfall allowance, across the timeframe for likely delivery. The housing trajectory below demonstrates how housing will be delivered throughout the plan period from 2018 to 2034.

Proposed supplementary Main Modification (SMM) 29: Chapter 4, Housing, Trajectory

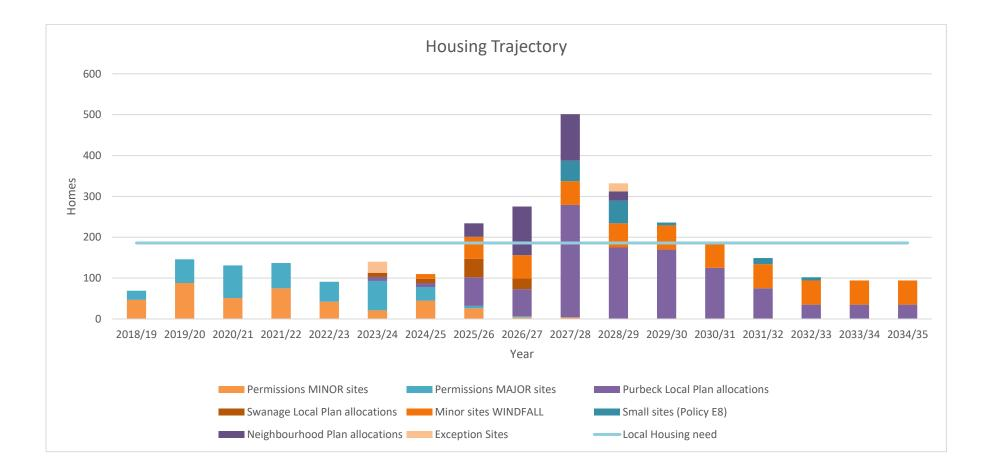


Submission draft figure showing proposed housing trajectory:

- To ensure that the local plan is consistent with national planning policy and guidance. The proposed Main Modification reflects the 'standard method' for calculating housing need.
- To ensure that the local plan is justified. The proposed Main Modification reflects updated evidence relating to housing delivery and supply.
- To ensure that the local plan is effective. The proposed Main Modification reflects, and ensures consistency with, other proposed Main Modifications listed in this schedule.

• This SMM supersedes MM29 previously presented as a proposed Main Modification.

Amended figure showing proposed housing trajectory:



Proposed supplementary Main Modification (SMM) 30: Chapter 4, Housing, Policy H2

Submission draft policy:

Policy H2: The housing land supply

Housing development will be distributed across Purbeck, in accordance with the overarching Policy V1: Spatial strategy for sustainable communities as follows:

Location	Number of homes
Wool	470
Moreton Station / Redbridge Pit	490
Lytchett Matravers	150
Upton	90
Swanage local plan allocation	150
Bere Regis Neighbourhood Plan	105
Wareham Neighbourhood Plan (including site allocations and windfall)	300
Small sites next to existing settlements and windfall within existing settlements (excluding Wareham).	933
Total	2,688

- To ensure that the local plan is justified. The proposed Main Modification reflects updated evidence relating to housing land supply.
- To ensure that the local plan is effective. The proposed Main Modification reflects, and ensures consistency with, other proposed Main Modifications listed in this schedule.
- This SMM supersedes MM30 previously presented as a proposed Main Modification.

Amended policy:

Policy H2: The housing land supply

Housing development will be distributed across Purbeck, in accordance with the overarching Policy V1: Spatial strategy for sustainable communities as follows:

Source of housing supply	Number of homes
Completions April 2018 to March 2019	69
Completions April 2019 to March 2020	146
Completions April 2020 to March 2021	131
Completions April 2021 to March 2022	137
Extant Planning Permissions at 1 April 2022	305
Unconsented Purbeck Local Plan allocations	
Lytchett Matravers: Blaney's Corner	25
Lytchett Matravers – East of Flower's Drove	30
Lytchett Matravers: East of Wareham Road	95
Moreton Station -: Redbridge Pit/Caravan Site	490 (+65 extra care units)
Upton: West of Watery Lane	90

90 30
30
30
1,200 (+130 extra care units)
91
122
167
289
596
47
139
3,150 (+ 130 extra care units)

The estimates of capacity from unconsented allocations in the table above are based on the best available evidence, including: indicative layouts prepared by land owners/site promoters, relevant planning policies and a consideration of prevailing character of existing development around the allocation sites. The Council recognises that the numbers of homes delivered from each

unconsented allocation may differ from the estimates outlined above, taking account of the need to make efficient use of land in accordance with national planning policy and after detailed design, layout and requirements (including open space) have been finalised at planning application stage.

Proposed supplementary Main Modification (SMM) 31: Chapter 4, Housing, paragraph 118

Submission draft text:

118 Further to Policy V1, the following policies outline the detailed requirements for each of the sites that the Council considers are suitable for new homes to meet the District's housing needs. The impacts of development on these sites varies according to the nature, scale, characteristics and surroundings of individual sites.

Justification for proposed Main Modification:

- To ensure consistency with national planning policy. The proposed Main Modification address the requirement in national planning policy which states that policies in the local plan should be clear and unambiguous in accordance with Paragraph 16 d) of the National Planning Policy Framework.
- To ensure that the local plan is effective and clear and unambiguous. The proposed Main Modification clarifies the relationship between Policy H3 and non-strategic policies/other policies in the local plan.
- To ensure that the local plan is effective. The proposed Main Modification includes an updated reference to the council area following local government re-organisation in Dorset in April 2019.
- This SMM supersedes MM31 previously presented as a proposed Main Modification.

Amended text:

118 Further to Policy V1, policies H3 to H7 outline the detailed requirements for each of the sites around Upton, Lytchett Matravers, Wool and Moreton Station/Redbridge Pit that the Council considers are suitable for new homes that will contribute to meeting Purbeck's housing needs. Policies H4 to H7 impose further specific requirements as the impacts of development on these sites varies according to the nature, scale, characteristics and surroundings of individual sites. The strategic policies in this part of the local plan support the Council's objective around meeting Purbeck's housing requirement.

Proposed supplementary Main Modification (SMM) 32: Chapter 4, Housing, Policy H3

Submission draft text:

Policy H3: New housing development requirements

Development proposals submitted for sites allocated in policies H4 to H8 must comply with all other relevant policies in the Purbeck Local Plan. The Council also expects all proposals for new housing development on allocated sites to:

- a. demonstrate a high quality of design in accordance with Policy E12;
- b. deliver affordable homes, a mix of different types of homes and accessible homes as required by Policies H9, H10 and H11;
- c. deliver appropriately designed suitable alternative natural greenspaces (SANGs) to avoid / mitigate the adverse effects from the new homes on European sites (in accordance with The Dorset Heathlands Planning Framework 2015-2020 Supplementary Planning Document, 2016), provide details for phased implementation of development / access to the SANG and details of site access management and monitoring to demonstrate that adverse effects can be avoided / mitigated over the lifetime of the development;
- d. mitigate the effects of nitrogen from the new homes on Poole Harbour (in accordance with the Nitrogen Reduction in Poole Harbour Supplementary Planning Document, 2017);
- e. include details of suitable hard and soft landscaping schemes;
- f. provide suitably designed green space following the Fields in Trust 'Guidance for Outdoor Sport and Play Beyond the Six Acre Standard England';
- g. include details of charging points for electrical vehicles and the infrastructure needed to achieve superfast broadband connectivity for the new homes;
- h. provide suitable points of vehicular and pedestrian access into the sites (including emergency vehicles and waste collection vehicles);

- i. include survey information that identifies important trees, and provide details for their retention and protection whilst construction work is taking place;
- j. provide financial contributions towards education in accordance with the Policy I1;
- k. include details of suitable foul and surface water drainage schemes;
- I. include opportunities to enhance biodiversity when considering the layout and design of open green spaces and the development's landscaping scheme; and
- m. include a transport statement or assessment so that likely impacts of development can be mitigated, if necessary, including a travel plan which encourages occupiers of new homes to make use of sustainable modes of transport.

If an applicant considers there are site specific considerations that mean they are unable to provide any of the above, the Council expects applicants to submit a financial viability appraisal with their planning application. The applicant will be expected to fund the independent verification of the submitted viability assessment by a person appointed by the Council.

- To ensure that the policy is effective. The proposed Main Modification amends text to clarify that the requirements of the policy relate to housing sites referred to in Policies: H4, H5, H6 and H7.
- To ensure that the local plan is legally compliant. New homes on the allocated sites in Lytchett Matravers and Upton are also likely to have adverse effects on Poole Harbour Special Protection Area through recreational activity. The proposed Main Modification outlines that the adverse effects arising from the development on the integrity of Poole Harbour will also need to be avoided with mitigation.
- To ensure the local plan is effective. The proposed Main Modification avoids duplication and ensures clarity, through deletion of criterion c. The requirement for site specific habitat mitigation, through Suitable Alternative Natural Green Spaces (SANGS), has been added to housing allocations Policies: H4, H5, H6 and H7 through a further proposed Main Modification listed in FMMCD1.
- To ensure that the local plan is effective and justified. The proposed Main Modification revises the requirement relating to electric vehicle charging points (as drafted, this criteria was not justified or effective). Further site specific consultation may be

required with energy suppliers to ensure capacity in the existing electricity network to supply vehicle charging points on development site, and the allowance in the viability assessment (£500 per dwelling) may not be sufficient to meet costs. The proposed Main Modification reflects these uncertainties.

- To ensure that the local plan is effective. The proposed Main Modification includes revisions to ensure the policy requirements are clear and unambiguous in accordance with Paragraph 16 d) of the National Planning Policy Framework.
- To ensure that the local plan is consistent with national policy in respect to biodiversity. The proposed Main Modification reflects the requirement to seek net gains for biodiversity (paragraph 175 d) of the National Planning Policy Framework).
- To ensure that the local plan is legally compliant and effective. The proposed Main Modification deletes the reference to Supplementary Planning Documents or other standalone documents in the policy as this would give them status as part of the development plan without these documents being subject to the same statutory processes of preparation, consultation and examination (as specified in the Planning and Compulsory Purchase Act 2004 and Town and County Planning (Local Planning) (England) Regulations 2012.
- To ensure that the local plan is legally compliant and effective. The Main Modification cross references other modifications to Policy E9 and the council's approach to supporting delivery of nutrient neutral development within the Poole Harbour catchment.
- This SMM supersedes MM32 previously presented as a proposed Main Modification.

Amended policy:

Policy H3: New housing development requirements

Development proposals for new homes on sites allocated in policies H4 to H7 must comply with the requirements listed in these policies in addition to those listed below and, all other relevant policies in the Purbeck Local Plan.

New housing development on allocated sites identified in policies H4 to H7 must:

- a. demonstrate a high quality of design in accordance with Policy E12;
- b. deliver affordable homes, a mix of different types of homes and accessible homes as required by Policies H9, H10 and H11;
- c. mitigate the effects of recreational activity from the allocated new homes at Lytchett Matravers and Upton (in accordance with

Policy E9);

- d. where necessary for compliance with Policy E9 and the Conservation of Habitats and Species (Amendment) (EU Exit) Regulations 2019 or any equivalent relevant legislation or regulations, mitigate the effects of nutrients from allocated new homes in the Poole Harbour catchment;
- e. include details of suitable hard and soft landscaping schemes;
- f. provide suitably designed formal and informal recreation, sport and/or open space facilities;
- g. include details of links between homes for high-speed electronic communications network and, where possible, details of charging points for electric vehicles;
- h. provide suitable points of vehicular and pedestrian access into the sites (including emergency vehicles and waste collection vehicles);
- i. include survey information that identifies important trees, and provide details for their retention and protection whilst construction work is taking place;
- j. provide financial contributions towards education in accordance with the Policy I1, other than for extra care units on allocated sites in Moreton (Policy H4) and Wool (Policy H5) where an applicant is able to demonstrate that it would be unnecessary and unreasonable to seek contributions;
- k. include details of suitable foul and surface water drainage schemes;
- I. include opportunities to avoid harm to and secure net gains for biodiversity when considering the layout and design of open green spaces and the development's landscaping scheme; and
- m. include a transport statement or assessment so that likely impacts of development can be mitigated, if necessary, including a travel plan which encourages occupiers of new homes to make use of sustainable modes of transport.

If an applicant considers there are site specific considerations that mean they are unable to provide any of the above, the Council expects applicants to submit a financial viability appraisal with their planning application. The applicant will be expected to fund the independent verification of the submitted viability assessment by a person appointed by the Council.

Proposed supplementary Main Modification (SMM) 33: Chapter 4, Housing, paragraph 122

Submission draft text:

122 Moreton Station / Redbridge Pit is located in the west of the District close to the boundary with West Dorset District Council. It is also close to Wool and Dorset Innovation Park (located around 6 kilometres to the east of the site). The Council has identified a suitable site (formed from an existing sand / gravel pit and an adjoining caravan site in the same ownership) for 490 new homes. Applicants should refer to the other policies in this plan relating to the design, landscape setting and the historic environment when considering the appearance, scale, layout and detailed design of new development.

Justification for proposed Main Modification:

- To ensure that the local plan is consistent with national planning policy and effective. The proposed Main Modification reflects the National Planning Policy Framework, which encourages councils to make effective use of land in meeting the need for homes, including through efficient use of land with appropriate densities (paragraph 122). The proposed Main Modification will also ensure consistency with the spatial strategy for residential development in Policy V1.
- To ensure that the local plan is effective. The proposed Main Modification will provide consistency between supporting text and Policy H4, in reflection of other proposed Main Modifications in this schedule.
- To ensure that the local plan is effective. The proposed Main Modification includes an updated reference to the council area following local government re-organisation in Dorset in April 2019.
- This SMM supersedes MM33 previously presented as a proposed Main Modification.

Amended text:

122 Moreton Station / Redbridge Pit is located in the west of Purbeck close to the boundary with West Dorset area. It is also close to Wool and Dorset Innovation Park (located around 6 kilometres to the east of the site). The Council has identified a suitable site (formed from an existing sand / gravel pit and an adjoining caravan site in the same ownership) for around 490 new homes. Applicants should refer to the other policies in this plan relating to the design, landscape setting and the historic environment when considering the appearance, scale, layout and detailed design of new development.

Proposed supplementary Main Modification (SMM) 35: Chapter 4, Housing, Policy H4

Submission draft policy:

Policy H4: Moreton Station / Redbridge Pit

Land at Moreton Station / Redbridge Pit and caravan site, as shown on the policies map, will help to meet the District's development needs by providing up to 490 new homes, a 65 bed care home, community facilities and supporting infrastructure. The type of care home provided will be dependent on the changing needs of older people in Purbeck and in consultation with local health and social care providers. Delivery of the homes will be phased, commencing after the current use of part of the site as a sand and gravel pit has stopped (expected December 2022) and the site has been restored in accordance with the relevant minerals and waste planning permission.

Subject to the requirements of other policies in this plan, development on this site will be expected to:

- a. improve accessibility between the site and nearby employers, services (including Moreton Railway Station and Dorset Innovation Park) and facilities by forming or improving defined walking and cycling routes;
- b. provide improvements to the station / travel interchange, to include an additional shelter for customers travelling on the railway, secure cycle parking and improvements to the pedestrian crossing over the railway line;
- c. avoid, and where necessary mitigate or remediate, the effects of noise from the adjoining railway line, unstable ground and any possible contamination on new homes within the development site;
- d. identify important trees in the part of the site being used as a caravan site, as well as those growing around the site's southern and western edges, and design suitable layouts for development which allow these trees to be retained;
- e. provide financial contributions for local health infrastructure and education (as required by Policy I1);
- f. include details in a traffic statement or assessment of the likely impact on the safety risk at the level crossing and mitigation measures that satisfy Network Rail and the Highways Authority; and

g. include details of improvements / alterations to the local roads including junction improvements along the B3390 (at Fiveways in Crossways), including pedestrian and cycle access to Crossways.

If an applicant considers there are site specific considerations that mean they are unable to provide any of the above, the Council expects applicants to submit a financial viability appraisal with their planning application. The applicant will be expected to fund the independent verification of the submitted viability assessment by a person appointed by the Council.

- To ensure that the local plan is consistent with national policy. The proposed Main Modification reflects national planning policy, which encourages councils to make effective use of land in meeting the need for homes, including through efficient use of land with appropriate densities (paragraph 122). The proposed Main Modification will also ensure consistency with the spatial strategy for residential development in Policy V1.
- To ensure that the local plan is effective. The proposed Main Modification reflects, and ensures consistency, with proposed Main Modifications to Policies: H9 and H10.
- To ensure that the local plan is clear, unambiguous and effective. The proposed Main Modification provides clarity, and ensures consistency, with Policy EE3 around meeting Purbeck's needs for convenience retail floor space.
- To ensure that the local plan is clear and unambiguous, and to reflect evidence in the infrastructure delivery plan. The proposed Main Modification revises criteria d., which as drafted is unclear and reflects the supporting evidence in the council's Infrastructure Delivery Plan around improvements to railway station which are noted as 'desirable', rather than 'essential'. There is potential for improvements to the railway station to be delivered jointly with other organisations.
- To ensure that the local plan is justified. The proposed Main Modification reflects updated requirements for care accommodation in Purbeck.
- To ensure that the local plan is effective. The proposed Main Modification takes account of further investigation has shown that an off-road cycleway between Moreton Station and Dorset Innovation Park is not practical.
- To ensure the local plan is legally compliant, consistent with national policy and effective. The proposed Main Modification provides clarity around meeting Suitable Alternative Natural Green Space requirement to avoid adverse impacts on the integrity of habitat sites and biodiversity requirements in accordance with national planning policy.

- To ensure that the local plan is effective. The proposed Main Modification includes an updated reference to the council area following local government re-organisation in Dorset in April 2019 and on the consideration of a minerals planning application relating to Redbridge Pit.
- This SMM supersedes MM35 previously presented as a proposed Main Modification.

Amended policy:

Policy H4: Moreton Station / Redbridge Pit

Land at Moreton Station/Redbridge Pit and caravan site, as shown on the policies map, will help to meet Purbeck's development needs by providing around 490 new homes and around 65 extra care units, community facilities and supporting infrastructure. Delivery of the homes will be phased, commencing after the current use of part of the site as a sand and gravel pit has stopped and the site has been restored in accordance with the relevant minerals and waste planning permission.

Subject to the requirements of other policies in this plan, development on this site will be expected to:

- a. provide care accommodation designed in consultation with local health and social care providers to meet the changing needs of older and disabled people in Purbeck. The scheme should aim to provide:
 - i. around 65 extra care units; and
 - ii. 10% of its overall housing requirement (comprising only the 490 new homes) as supported housing for the elderly or age specific housing;
- b. provide 20% of its overall housing requirement in accordance with M4(2) building control optional standards to meet the needs of the elderly and/or disabled people;
- c. provide around 350sqm of convenience retail floor space;
- d. improve accessibility between the site and nearby employers, services, including Moreton Railway Station and facilities by forming or improving defined walking and cycling routes;

- e. make a financial contribution toward improvements to the station / travel interchange, to include an additional shelter for customers travelling on the railway, secure cycle parking and improvements to the pedestrians crossing over the railway line;
- f. avoid, and where necessary mitigate or remediate, the effects of noise from the adjoining railway line, unstable ground and any possible contamination on new homes within the development site;
- g. identify important trees in the part of the site being used as a caravan site, as well as those growing around the site's southern and western edges, and design suitable layouts for development which allow these trees to be retained;
- h. provide financial contributions for local health infrastructure and education (as required by Policy I1), other than for extra care units where an applicant is able to demonstrate that it would be unnecessary and unreasonable to seek contributions;
- i. include details in a traffic statement or assessment of the likely impact on the safety risk at the level crossing and mitigation measures that satisfy Network Rail and the Highways Authority; and
- j. include details of improvements / alterations to the local roads including junction improvements along the B3390 (at Fiveways in Crossways), including pedestrian and cycle access to Crossways;
- k. provide and manage in perpetuity an on-site SANG and off-site Heathland Support Area to avoid or adequately mitigate the adverse effects from the new homes on the national site network (including European sites). The on-site SANG must be at least 18ha (in the eastern part of the site) and the Heathland Support Area at least 23.8 hectares as indicated on the policies map. The development will also be expected to provide details for phased implementation and access to the SANG and Heathland Support Area, along with details of site access management and monitoring to demonstrate that adverse effects can be avoided or adequately mitigated over the lifetime of the development. Both areas will be restored to heathland and/or acid grassland as appropriate. Other open space within the development will also be restored to acid grassland with a view to maximising biodiversity within the whole site.

If an applicant considers there are site specific considerations that mean they are unable to provide any of the above, the Council expects applicants to submit a financial viability appraisal with their planning application. The applicant will be expected to fund the independent verification of the submitted viability assessment by a person appointed by the Council.

Proposed supplementary Main Modification (SMM) 38: Chapter 4, Housing, Policy H5

Submission draft policy:

Policy H5: Wool

Land at Wool as shown on the policies map will help to meet the District's development needs by providing a total of 470 new homes, a 65 bed care home, community facilities and supporting infrastructure. The type of care provided will be dependent on the changing needs of older people in Purbeck and in consultation with local health and social care providers. Housing development on all the allocated sites in Wool will be expected to:

- a. improve accessibility between the sites and nearby services (including Wool Railway Station and Dorset Innovation Park) and facilities by forming or improving defined walking and cycling routes;
- b. provide details of improvements to the travel interchange at Wool Railway Station to include additional car parking, secure cycle storage, and electric vehicle charging points;
- c. include details in a traffic statement or assessment of the likely impact on the safety risk at the level crossing and mitigation measures that satisfy Network Rail and the Highways Authority;
- d. include details in a traffic statement or assessment of improvements to the local road network (C6) and a program to reduce volumes of traffic on the A351 by encouraging use of the C6 road;
- e. provide financial contributions for education (as required by Policy I1); and
- f. conserve, and where appropriate look for opportunities to enhance, the significance of heritage assets including: scheduled monuments, listed buildings on neighbouring land and non-designated heritage assets within development sites.

Land to the west of Chalk Pit Lane and Oakdene Road

Land as shown on the policies map will help to meet the District's housing needs by providing up to 320 new homes, a 65 bed care home, community facilities and infrastructure. Subject to the requirements of other policies in this plan, development on this site

will be expected to:

- g. avoid, and where necessary mitigate or remediate, the effects of possible contamination and avoid any development within a buffer around a pipeline located on the western boundary;
- h. explore opportunities to provide a community hub, that includes community and shopping facilities, on the land; and
- i. include an undeveloped buffer between the southern edge of the site and the scheduled monument and explore opportunities to enhance the scheduled monument's significance.

Land to the north east of Burton Cross Roundabout

Land as shown on the policies map will help to meet the District's housing needs by providing up to 90 new homes, community facilities and infrastructure. Subject to the requirements of other policies in this plan, development on this site will be expected to:

- j. avoid, and where necessary mitigate or remediate, the effects of noise from the adjoining railway line;
- k. explore opportunities to provide informal / formal open space on the land;
- I. conserve the setting of nearby listed buildings; and
- m. explore opportunities to deliver a new footpath link to Burton Road.

Land to the north west of Burton Cross Roundabout

Land as shown on the policies map will help to meet the District's housing needs by providing up to 30 new homes, community facilities and infrastructure. Subject to the requirements of other policies in this plan, development on this site will be expected to:

n. conserve the setting of nearby listed buildings

Land to the north of the railway line

Land as shown on the policies map will help to meet the District's housing needs by providing up to 30 new homes, community

facilities and infrastructure. Subject to the requirements of other policies in this plan, development on this site will be expected to:

- o. avoid, and where necessary mitigate or remediate, the effects of noise from the adjoining railway line;
- p. conserve the setting of nearby listed buildings; and
- q. explore opportunities to deliver a new footpath link through the land between Sandhills Crescent and East Burton Road.

If an applicant considers there are site specific considerations that mean they are unable to provide any of the above, the Council expects applicants to submit a financial viability appraisal with their planning application. The applicant will be expected to fund the independent verification of the submitted viability assessment by a person appointed by the Council.

- To ensure that the local plan is consistent with national policy. The proposed Main Modification reflects the National Planning Policy Framework, which encourages councils to make effective use of land in meeting the need for homes, including through efficient use of land with appropriate densities (paragraph 122). The proposed Main Modification will also ensure consistency with the spatial strategy for residential development in Policy V1.
- To ensure that the local plan is justified. The proposed Main Modification reflects the updated requirements for care accommodation in Purbeck.
- To ensure that the local plan is effective. The proposed Main Modification reflects, and will ensure consistency, with proposed Main Modifications to Policies: H9 and H10.
- To ensure that the local plan is clear, unambiguous and effective. The proposed Main Modification provides clarity, and will ensure consistency, with Policy EE3 around meeting Purbeck's needs for convenience retail floor space.
- To ensure that the local plan is effective. The proposed Main Modification reflects the infrastructure requirements of the local community around investment in a local hall.
- To ensure that the local plan is effective, consistent with national policy and legally compliant. The proposed Main Modification provides clarity around meeting Suitable Alternative Natural Green Space and biodiversity requirements to avoid adverse effects on the integrity of habitat sites and to ensure consistency with national policy.
- To ensure that the local plan is effective. The proposed Main Modification includes an updated reference to the council area following local government re-organisation in Dorset in April 2019.

• This SMM supersedes MM38 previously presented as a proposed Main Modification.

Amended policy:

Policy H5: Wool

Land at Wool as shown on the policies map will help to meet Purbeck's development needs by providing around 470 new homes and around 65 extra care units, community facilities and supporting infrastructure. Housing development on all the allocated sites in Wool will be expected to:

- a. provide 20% of its overall housing requirement in accordance with M4(2) building control optional standards to meet the needs of the elderly and/or disabled people;
- provide care accommodation designed in consultation with local health and social care providers to meet the changing needs of older and disabled people in Purbeck. The scheme should aim to provide 10% of its overall housing requirement (comprising only the 470 new homes) as supported housing for the elderly or age specific housing;
- c. provide around 350sqm of convenience retail space;
- d. provide contributions towards improvements at the D'Urberville Hall community facility or explore opportunities to provide a community hub;
- e. improve accessibility between the sites and nearby services (including Wool Railway Station and Dorset Innovation Park) and facilities by forming or improving defined walking and cycling routes;
- f. provide financial contributions toward improvements to the travel interchange at Wool Railway Station to include additional car parking, secure cycle storage, and electric vehicle charging points;
- g. include details in a traffic statement or assessment of the likely impact on the safety risk at the level crossing and mitigation measures that satisfy Network Rail and the Highways Authority;
- h. include details in a traffic statement or assessment of improvements to the local road network (C6) and a program to reduce

volumes of traffic on the A351 by encouraging use of the C6 road;

- i. provide financial contributions for education (as required by Policy I1) other than for extra care units where an applicant is able to demonstrate that it would be unnecessary and unreasonable to seek contributions;
- j. conserve, and where appropriate look for opportunities to enhance, the significance of heritage assets including: scheduled monuments, listed buildings on neighbouring land and non-designated heritage assets within development sites; and
- k. provide and manage in perpetuity a SANG totalling 32.7 hectares as indicated on the policies map to avoid or adequately mitigate the adverse effects from the new homes on the national site network (including European sites). The applicant will provide details for phased implementation of development and access to the SANG, along with details of site access management and monitoring to demonstrate that adverse effects can be avoided or adequately mitigated over the lifetime of the development. Where features with significant existing biodiversity value have been identified within the SANG (e.g. trees with bat roost potential and badger setts), detailed design and appropriate management (e.g. routing of footpaths and retention of existing broadleaved trees) must be agreed with the Council and delivered by the land owner to ensure that these features are protected and enhanced.

Land to the west of Chalk Pit Lane and Oakdene Road

Land as shown on the policies map will help to meet Purbeck's housing needs by providing around 320 new homes and around 65 extra care units. Subject to the requirements set out at a-k above and the other policies in this plan, development on this site will be expected to:

- I. provide care accommodation designed in consultation with local health and social care providers to meet the changing needs of older and disabled people in Purbeck. The scheme should aim to provide around 65 extra care units.
- m. avoid, and where necessary mitigate or remediate, the effects of possible contamination and avoid any development within a buffer around a pipeline located on the western boundary; and
- n. include an undeveloped buffer between the southern edge of the site and the scheduled monument and explore opportunities to enhance the scheduled monument's significance.

Land to the north east of Burton Cross Roundabout

Land as shown on the policies map will help to meet Purbeck's housing needs by providing around 90 new homes. Subject to the requirements set out at a-k above and the other policies in this plan, development on this site will be expected to:

- o. avoid, and where necessary mitigate or remediate, the effects of noise from the adjoining railway line;
- p. explore opportunities to provide informal / formal open space on the land;
- q. conserve the setting of nearby listed buildings; and
- r. explore opportunities to deliver a new footpath link to Burton Road.

Land to the north west of Burton Cross Roundabout

Land as shown on the policies map will help to meet Purbeck's housing needs by providing around 30 new homes. Subject to the requirements set out at a-k above and the other policies in this plan, development on this site will be expected to:

s. conserve the setting of nearby listed buildings.

Land to the north of the railway line

Land as shown on the policies map will help to meet Purbeck's housing needs by providing around 30 new homes. Subject to the requirements set out at a-k above and the other policies in this plan, development on this site will be expected to:

- t. avoid, and where necessary mitigate or remediate, the effects of noise from the adjoining railway line;
- u. conserve the setting of nearby listed buildings; and
- v. explore opportunities to deliver a new footpath link through the land between Sandhills Crescent and East Burton Road.

If an applicant considers there are site specific considerations that mean they are unable to provide any of the above, the Council expects applicants to submit a financial viability appraisal with their planning application. The applicant will be expected to fund the independent verification of the submitted viability assessment by a person appointed by the Council.

Proposed supplementary Main Modification (SMM) 40: Chapter 4, Housing, Policy H6

Submission draft policy:

Policy H6: Lytchett Matravers

Land as shown on the policies map will help to meet the District's housing needs by providing up to 95 new homes on Land to the East of Wareham Road, 25 homes on Land at Blaney's Corner and 30 homes on Land to the East of Flowers Drove as well as supporting infrastructure and community facilities. Along with the requirements relating to all development on the sites allocated for new homes in this plan, housing development on all the allocated sites in Lytchett Matravers will be expected to:

- a. improve accessibility between Lytchett Matravers and Lytchett Minster by forming or improving defined walking and cycling routes between the villages; and
- b. provide financial contributions for local health infrastructure and education (as required by Policy I1).

If an applicant considers there are site specific considerations that mean they are unable to provide any of the above, the Council expects applicants to submit a financial viability appraisal with their planning application. The applicant will be expected to fund the independent verification of the submitted viability assessment by a person appointed by the Council.

- To ensure that the local plan is consistent with national policy and is effective. The proposed Main Modification reflects the National Planning Policy Framework, which encourages councils to make effective use of land in meeting the need for homes, including through efficient use of land with appropriate densities (paragraph 122). The proposed Main Modification will also ensure consistency with the spatial strategy for residential development in Policy V1.
- To ensure that the local plan is justified, clear and unambiguous. The proposed Main Modification reflects, and will ensure consistency with, the updated requirements around housing mix and accessibility (Policies: H9 and H10).
- To ensure that the local plan is effective and justified. The proposed Main Modification reflects the infrastructure requirements of the local community, as summarised in the council's Infrastructure Delivery Plan.

- To ensure that the local plan is effective, consistent with national policy and legally compliant. The proposed Main Modification provides clarity around meeting Suitable Alternative Natural Green Space and biodiversity requirements to avoid adverse effects on the integrity of habitat sites and to ensure consistency with national policy.
- To ensure that the local plan is effective. The proposed Main Modification includes an updated reference to the council area following local government re-organisation in Dorset in April 2019.
- This SMM supersedes MM40 previously presented as a proposed Main Modification.

Amended policy:

Policy H6: Lytchett Matravers

Land as shown on the policies map will help to meet Purbeck's housing needs by providing around 95 new homes on Land to the East of Wareham Road, around 25 homes on Land at Blaney's Corner and around 30 homes on land to the East of Flowers Drove as well as supporting infrastructure and community facilities. Along with the requirements relating to all development on the sites allocated for new homes in this plan, housing development on all the allocated sites in Lytchett Matravers will be expected to:

- a. provide 20% of its overall housing requirement in accordance with M4(2) building control optional standards to meet the needs of the elderly and/or disabled people:
- b. improve accessibility in Lytchett Matravers by forming or improving walking and cycling routes within the villages or its immediate surroundings. Off-site improvements can be delivered through financial contributions and/or physical works;
- c. provide financial contributions for local health infrastructure and education (as required by Policy I1); and
- d. provide and manage in perpetuity a SANG totaling 7.6 hectares at Flower's Drove as indicated on the policies map to avoid the adverse effects from the new homes on the national site network (including European sites). The applicant will also provide details for phased implementation of development and access to the SANG, along with details of site access management and monitoring to demonstrate that adverse effects can be avoided/mitigated over the lifetime of the development.

If an applicant considers there are site specific considerations that mean they are unable to provide any of the above, the Council expects applicants to submit a financial viability appraisal with their planning application. The applicant will be expected to fund the

independent verification of the submitted viability assessment by a person appointed by the Council.

Proposed supplementary Main Modification (SMM) 41: Chapter 4, Housing, Policy H7

Submission draft policy:

Policy H7: Upton

Land at Upton, as shown on the policies map, will help to meet the District's housing needs by providing up to 90 new homes, community facilities and infrastructure. Subject to the requirements relating to all development on the sites allocated for new homes in this plan, housing development on the allocated site at Upton will be expected to:

- a. include details of mitigation measures to avoid the adverse effects of traffic noise from the adjoining A35 on the occupants of new homes; and
- b. provide financial contributions for local health infrastructure and education (as required by Policy I1).

If an applicant considers there are site specific considerations that mean they are unable to provide any of the above, the Council expects applicants to submit a financial viability appraisal with their planning application. The applicant will be expected to fund the independent verification of the submitted viability assessment by a person appointed by the Council.

- To ensure that the local plan is consistent with national policy and is effective. The proposed Main Modification reflects the National Planning Policy Framework, which encourages councils to make effective use of land in meeting the need for homes, including through efficient use of land with appropriate densities (paragraph 122). The proposed Main Modification will also ensure consistency with the spatial strategy for residential development in Policy V1.
- To ensure that the local plan is justified. The proposed Main Modification reflects, and will ensure consistency with, the updated requirements around housing mix and accessibility (Policies: H9 and H10).
- To ensure that the local plan is effective, consistent with national policy and legally compliant. The proposed Main Modification provides clarity around meeting requirements to avoid adverse effects on the integrity of habitat sites and to ensure consistency with national policy.

- To ensure that the local plan is effective. The proposed Main Modification includes an updated reference to the council area following local government re-organisation in Dorset in April 2019.
- This SMM supersedes MM41 previously presented as a proposed Main Modification.

Amended policy:

Policy H7: Upton

Land at Upton, as shown on the policies map, will help to meet Purbeck's housing needs by providing around 90 new homes, community facilities and infrastructure. Subject to the requirements relating to all development on the sites allocated for new homes in this plan, housing development on the allocated site at Upton will be expected to:

- a. provide 20% of its overall housing requirement in accordance with M4(2) building control optional standards to meet the needs of the elderly and/or disabled people; and
- b. include details of mitigation measures to avoid the adverse effects of traffic noise from the adjoining A35 on the occupants of new homes; and
- c. provide financial contributions for local health infrastructure and education (as required by Policy I1); and
- d. provide and manage in perpetuity a 4.66 hectare SANG, as indicated on the policies map, to avoid the adverse effects from the new homes on the national site network (including the Dorset Heaths European sites).

If an applicant considers there are site specific considerations that mean they are unable to provide any of the above, the Council expects applicants to submit a financial viability appraisal with their planning application. The applicant will be expected to fund the independent verification of the submitted viability assessment by a person appointed by the Council.

Proposed supplementary Main Modification (SMM) 42: Chapter 4, Housing, paragraphs 148 and 149 (insertions and deletions).

Submission draft text:

- 148 The Council's strategies for addressing the District's development needs focus strategic and larger scale allocations on land with the least environmental or amenity value, in the most sustainable locations. The Council's strategy helps to consolidate on and improve existing infrastructure, while supporting and enhancing existing services and facilities in its towns and larger villages. Outside these areas the Council's strategy also recognises that high quality small scale development, which respects its surroundings, can have an important role in enhancing and maintaining the vitality of rural communities.
- 149 To avoid the harmful effects of isolated homes in the countryside, the Council's small sites policy permits new homes that are closely related to the District's existing towns and villages, and states that the number of homes on each small site will reflect the specific context, including the size and character of the nearest town or village. The upper limit of homes that will be permitted on small sites is 30, subject to the guiding policy requirements, as set out in bullets a to c in Policy H8. The Council will use the evidence in the Strategic Housing Market Assessment (SHMA) (that underpins the housing mix policy) and (where available) evidence from local communities, to achieve an appropriate mix of types of homes on small sites which meets local need.

Justification for proposed Main Modification:

- To ensure that the local plan is effective and consistent with national planning policy. The proposed Main Modification encourages sustainable patterns of development in accordance with the spatial strategy for residential development in Policy V1 and national planning policy.
- To ensure that the local plan is consistent with national planning policy. The proposed Main Modification will encourage sustainable development around Purbeck's existing settlements.
- To ensure that the local plan is legally compliant. To ensure that robust screening of likely significant effects is carried out and that appropriate mitigation is secured to avoid adverse effects on habitat sites.

- To ensure that the local plan is effective. The proposed Main Modification includes an updated reference to both United Kingdom and European law following European Union (Withdrawal) Act 2018 and to the council area following local government re-organisation in Dorset in April 2019.
- This SMM supersedes MM42 previously presented as a proposed Main Modification.

Amended text:

- 148 The Council's strategies for addressing Purbeck's development needs focus strategic and larger scale allocations on land with the least environmental or amenity value, in the most sustainable locations. The Council's strategy helps to consolidate on and improve existing infrastructure, while supporting and enhancing existing services and facilities in its towns and larger villages. Outside these areas the Council's strategy also recognises that high quality small scale development, at towns, key service villages, local service villages and those other villages with a settlement boundary, which respects its surroundings, can have an important role in enhancing and maintaining the vitality of rural communities.
- 149 The Council's small sites policy, which only applies outside the green belt, permits new homes on sites adjoining existing towns, key service villages, local service villages and those other villages with a settlement boundary, and states that the number of homes on each small site will reflect the specific context, including the size and character of the nearest town or village. The upper limit of homes that will be permitted on any single small site around towns is 30, key service villages is 20, local service villages is 15 and other villages with a settlement boundary is 5. The small sites policy does not impose a limit on the total number of separate small sites that may be permitted around any one of the eligible settlements in the hierarchy, but it does require the cumulative effects of development on small sites to be taken into consideration. Applications for small housing sites will be assessed against, the policy requirements, as set out in bullets a to e in Policy H8. The Council will use the evidence in the Strategic Housing Market Assessment (SHMA) (that underpins the housing mix policy) and (where available) evidence from local communities, to achieve an appropriate mix of types of homes on small sites which meets local need.

(insert after paragraph 149)

The effects of small housing sites on European sites will need to be carefully considered on a case by case basis with respect to compliance with the Conservation of Habitats and Species (Amendment) (EU Exit) Regulations 2019 (Habitats Regulations), or any equivalent relevant legislation or regulations. The Council will screen proposed development for likely significant effects on European

sites alone, or in combination with other existing and proposed development or other plans and projects. Where development is found to have a probability or a risk of likely significant effects on the national site network (including European sites) either individually or in cumulative with existing or proposed development elsewhere, an appropriate assessment will be required. Applicants should provide the information required by the Council to undertake an appropriate assessment, together with full details of any mitigation measures considered to be needed to avoid or mitigate adverse impacts on the national site network with their planning application, and also demonstrate that mitigation can be delivered and maintained over the life time of development.

Proposed supplementary Main Modification (SMM) 43: Chapter 4, Housing, Policy H8.

Submission draft policy:

Policy H8: Small sites next to existing settlements

Applications for small sites will be permitted where adjacent to existing homes in the closest town or village (as defined in the settlement hierarchy in the glossary of this plan), and not appear isolated in the countryside, provided the following apply:

- a. the scale of proposed development is proportionate to the size and character of the existing settlement, up to a maximum of 30 homes;
- b. individually and cumulatively, the size, appearance and layout of proposed homes must not harm the character and value of any landscape or settlements potentially affected by the proposals; and
- c. the development would contribute to the provision of a mix of different types and sizes of homes to reflect the Council's expectations in Policy H9 or, where expressed in a neighbourhood plan, those of the relevant local community.

Where proposals would be within the green belt, only limited infilling, on sites positioned in-between existing buildings, within and around the edges of towns and villages will be permitted. Existing towns and villages are listed under 'settlement hierarchy' in the glossary of the Purbeck Local Plan.

Justification for proposed Main Modification:

- To ensure the local plan is consistent with national planning policy. The proposed Main Modification reflects paragraph 145 e) of the National Planning Policy Framework around 'limited infilling in villages' in the Green Belt.
- To ensure that the local plan is effective and consistent with national planning policy. The proposed Main Modification encourages sustainable patterns of development in accordance with the spatial strategy for residential development in Policy V1 and national planning policy in Chapter 5 of the National Planning Policy Framework.

- To ensure that the local plan is effective and clear. The proposed Main Modification provides clarification on the application between Policy H8, as a strategic policy in the local plan, and non-strategic policies in neighbourhood plans when assessing planning applications for new homes in areas with an adopted neighbourhood plan.
- To ensure that the local plan is legally compliant. The proposed Main Modification ensures that robust screening of likely significant effects is carried out and that appropriate mitigation is secured to avoid adverse effects on habitat sites.
- To ensure that the local plan is effective. The proposed Main Modification includes an updated reference to both United Kingdom and European law following European Union (Withdrawal) Act 2018.
- This SMM supersedes MM43 previously presented as a proposed Main Modification.

Amended policy:

Policy H8: Small sites next to existing settlements

Outside the Green Belt, applications for residential development will be permitted on sites adjoining the settlement boundaries of towns, key service villages, local service villages and other villages with a settlement boundary (as listed in the settlement hierarchy), provided that:

- a. the scale of proposed development is proportionate to the size and character of the existing settlement, up to a maximum of:
 - i. 30 homes on any single small site adjoining a town;
 - ii. 20 homes on any single small site adjoining a key service village;
 - iii. 15 homes on any single small site adjoining a local service village;
 - iv. 5 homes on any single small site adjoining other villages with a settlement boundary;
- b. individually and cumulatively, the size, appearance and layout of proposed homes does not harm the character and value of any landscape or settlements potentially affected by the proposals;
- c. the development would contribute to the provision of a mix of different types and sizes of homes (including affordable homes) to reflect the Council's expectations in Policies H9 and H11 or, where expressed in a neighbourhood plan, those of the relevant local community;
- d. the site does not lie within a neighbourhood plan area where small sites have been allocated to meet identified housing needs

in a made neighbourhood plan; and

e. the impact of proposed development on the national site network (including European sites), alone or in combination with other existing and proposed development, will be screened for likely significant effects under the Conservation of Habitats and Species Regulations (amended) (EU exit), 2019 and/or any equivalent relevant legislation or regulations. Where there is a probability or risk of a significant effect, the proposed development will be subject of an appropriate assessment (taking into account the lifetime of the development). Development proposals should, therefore, be accompanied by information reasonably required to undertake an appropriate assessment, and demonstrate how the development will avoid or otherwise mitigate any adverse impact on the integrity of any relevant site(s) in the national site network.

Proposed supplementary Main Modification (SMM) 45: Chapter 4, Housing, Policy H9

Submission draft policy:

Policy H9: Housing mix

In order to achieve mixed and balanced communities, the Council will generally expect new market housing to support delivery of the household requirements identified through the Strategic Housing Market Assessment.

For sites delivering 20 or more units, development proposals will be permitted where of the proposed market homes:

- a. 5% are offered for sale as self-build plots. Such plots must be provided with a means of access and utility services to the boundaries of the plot.
- b. 10% are single storey homes.

For the identified housing allocations in the Purbeck Local Plan, the Council will expect 20% of the market and affordable housing mix to provide specialist purpose built accommodation for the elderly - where such provision would provide a single storey home this would contribute to the above requirement at criteria b.

As part of ensuring a wide mix of accommodation to meet the needs of Purbeck's population, proposals for institutional housing (Use Class C2) such as care homes will be supported both through individual developments at appropriate locations in accordance with Policy V1: Spatial strategy for sustainable communities and at allocated sites.

Where an applicant considers there are significant economic viability constraints that would prevent a mix of housing in accordance with the policy, they will be required to provide full justification of the exceptional circumstances to the Council's satisfaction. Where a viability assessment is required, it should refer back to the viability assessment that informed the plan, providing evidence of what has changed since then. Any viability assessment will be funded by the applicant and should reflect the government's recommended approach as set out in National Planning Practice Guidance. The applicant will be expected to fund the independent verification of the submitted viability assessment by a person appointed by the Council.

Justification for proposed Main Modification:

- To ensure the local plan is justified, clear and effective. The proposed Main Modification reflects the accommodation needs of older and disabled people (as identified by Dorset Council adult social care services), and is required to ensure that the policy is clear and consistent with national policy/planning practice guidance.
- To ensure that the local plan is effective. The proposed Main Modification clarifies the relationship between strategic policies in the local plan and non-strategic policies in neighbourhood plans around housing mix.
- This SMM supersedes MM45 previously presented as a proposed Main Modification.

Amended policy:

Policy H9: Housing mix

In order to achieve mixed and balanced communities, the Council will expect new market housing to support delivery of the housing mix identified through the Strategic Housing Market Assessment 2015, its update in 2018 or other recent evidence. The final housing mix proposed will be agreed between the applicant and the Council.

With the exception of the site allocations in this plan (identified in policies H4 to H7), sites delivering 20 or more units, will be encouraged to provide:

- a. 5% for sale as self-build plots. Such plots must be provided with a means of access and utility services to the boundaries of the plot; and
- b. 10% as accessible single storey homes which can be in the form of flats or bungalows.

As part of ensuring a wide mix of accommodation to meet the needs of Purbeck's population, proposals for sheltered housing, retirement living, age specific housing, care homes or extra care units for the elderly and/or disabled people will be supported through individual developments at appropriate locations in accordance with the settlement hierarchy and in agreement with local health and social care providers.

Where an applicant considers there are significant economic viability constraints that would prevent a mix of housing in accordance with the policy, they will be required to provide full justification of the exceptional circumstances to the Council's satisfaction. Where a viability assessment is required, it should refer back to the viability assessment that informed the plan, providing evidence of what has changed since then. Any viability assessment will be funded by the applicant and should reflect the government's recommended approach as set out in National Planning Practice Guidance. The applicant will be expected to fund the independent verification of the submitted viability assessment by a person appointed by the Council.

Meeting local needs

Local policies in neighbourhood development plans should support the general principles around providing the sizes and types of homes needed in Purbeck. Where justified with robust local evidence, local policies in neighbourhood plans may set distinct local requirements on the mix of different sizes and types of homes. Where neighbourhood plans set a distinct local requirement on the type of homes proposed this must be done in agreement with local health and social care providers.

Proposed supplementary Main Modification (SMM) 46: Chapter 4, Housing, Policy H10

Submission draft policy:

Policy H10: Part M of the Building Regulations

To ensure the provision of homes that are capable of meeting the needs of residents both now and in the future, Building Regulations requirement M4(1): Visitable homes, will be applied unless to do so would be inconsistent with planning policies which protect assets or areas of particular importance. The following will apply on sites of 10 or more homes or site area greater than 0.5 hectares:

10% of the new homes proposed must meet the Building Regulation optional requirement M4(2): 'Category 2 - accessible and adaptable homes' (where this calculation gives part of a new home the Council expects the proportion to be rounded up, or down, to one decimal place).

If an applicant considers there are site specific considerations that mean they are unable to provide the proportion of accessible and adaptable homes identified in this policy, the Council expects applicants to submit a financial viability appraisal with their planning application. The applicant will be expected to fund the independent verification of the submitted viability assessment by a person appointed by the Council.

Justification for proposed Main Modification:

- To ensure that the local plan is effective. The proposed Main Modification clarifies, and ensures consistency, between Policy H10 and the housing allocation Policies: H4, H5, H6 and H7.
- To ensure that the local plan is effective. The proposed Main Modification clarifies the relationship between strategic policies in the local plan and non-strategic policies in neighbourhood plans around the design of new homes and the requirements for 'accessible homes'.
- To ensure that the local plan is effective. The proposed Main Modification clarifies to decision makers how site specific considerations should be taken into consideration when assessing planning applications against the policy.
- This SMM supersedes MM46 previously presented as a proposed Main Modification.

Amended policy:

Policy H10: Accessible and adaptable homes

With the exception of the site allocations in this plan, the following will apply on sites of 10 or more homes or site area greater than 0.5 hectares:

10% of the new homes proposed must meet the Building Regulation optional requirement M4(2): 'Category 2 – accessible and adaptable homes' (where this calculation gives part of a new home the Council expects the proportion to be rounded to the nearest whole number).

Meeting local needs

Local policies in neighbourhood plans should support the general principles around providing accessible homes needed in Purbeck. Where justified with robust local evidence, local policies in neighbourhood plans may set distinct local requirements on the proportions of accessible and adaptable homes provided in new developments and optional design requirements for accessible homes in new housing development.

If an applicant considers there are site specific considerations including but not limited to:

- a. landform;
- b. flood risk;
- c. heritage assets; or
- d. designated landscapes

that mean they are unable to provide the proportion of accessible and adaptable homes identified in this policy, the Council expects applicants to evidence this through a statement submitted with their planning application. Where necessary the applicant will be expected to fund the independent verification of the submitted statement by a person appointed by the Council.

Proposed supplementary Main Modification (SMM) 47: Chapter 4, Housing, Policy H11.

Submission draft policy:

Policy H11: Affordable housing

When determining planning applications for all new residential development, including residential elements of mixed use schemes, unless specifically stated as a requirement in the allocation of the site. Affordable housing will be required as follows:

Number of homes or site area	Greenfield sites	Brownfield sites
2-9 (applies District wide, except for the following areas which are not designated as rural: Lytchett Minster, Upton and Wareham Town Councils)		20%
10 homes or more, or more than 0.5ha inside settlements	40% on-site	30% on-site

To reflect the latest evidence of housing need and national policy, the Council will seek to secure the following tenure mix for affordable housing provision, which will provide 10% of affordable home ownership overall (to include intermediate tenures such as shared ownership, discount market value and starter homes). Any variation to the identified tenure mix will be considered on specific sites, in consultation with the Council's housing strategy team and registered providers, where necessary to secure the most appropriate and deliverable mix of affordable housing tenures. If calculating the proportions of different types of affordable homes gives part of a new home, the Council expects the proportion to be rounded up, to one decimal place. The following mix of affordable housing is required:

Sites with 40% provision of affordable	Sites with 30% provision of affordable
housing	housing

10% social rented housing	10% social rented housing
65% affordable rented housing	56% affordable rented housing
25% affordable home ownership	34% affordable home ownership

Affordable housing provision should be provided on-site for all sites of 10 or more homes. A commuted sum will be sought from sites of between 2 and 9 homes and for any part homes from sites of 10 or more homes after provision of all whole homes required on site.

Affordable housing provision required as part of Purbeck Local Plan site allocations will be provided on site without exception. In any other circumstance, the payment of a commuted sum for delivery of affordable homes off-site, to a value equivalent to on-site provision, will only be agreed where there are clear site specific constraints that would impact the economic viability of development.

Where an applicant considers there are significant economic viability constraints that would prevent the provision of affordable housing in accordance with the policy, they will be required to provide full justification of exceptional circumstances to the Council's satisfaction. Where a viability assessment is required, it should refer back to the viability assessment that informed the plan, providing evidence of what has changed since then.

Any viability assessment will be funded by the applicant and should reflect the government's recommended approach as set out in National Planning Practice Guidance. The applicant will be expected to fund the independent verification of the submitted viability assessment by a person appointed by the Council.

To ensure the development of mixed and sustainable communities, the affordable housing element of schemes should be fully integrated or distributed through the site as far as possible.

Justification for proposed Main Modification:

- To ensure that the local plan is effective. The proposed Main Modification clarifies the relationship between strategic and nonstrategic policies in neighbourhood plans around the tenure mix of affordable homes.
- To ensure that the local plan is clear and unambiguous. The proposed Main Modification ensures that the policy is clearly drafted.
- To ensure that the local plan is effective. The proposed Main Modification includes an updated reference to the council area following local government re-organisation in Dorset in April 2019.
- This SMM supersedes MM47 previously presented as a proposed Main Modification

Amended policy:

Policy H11: Affordable housing

When determining planning applications for all new residential development, including residential elements of mixed use schemes, unless specifically stated as a requirement in the allocation of the site. Affordable housing will be required as follows:

Number of homes or site area	Greenfield sites	Brownfield sites
2-9 (applies Purbeck wide, except for the following areas which are not designated as rural: Lytchett Minster, Upton and Wareham Town Councils)	20%	20%
10 homes or more, or more than 0.5ha inside settlements	40% on-site	30% on-site

To reflect the latest evidence of housing need and national policy, the Council will seek to secure the following tenure mix for affordable housing provision, which will provide 10% of affordable home ownership overall (to include intermediate tenures such as shared ownership, discount market value and starter homes). Any variation to the identified tenure mix will be considered on

specific sites, in consultation with the Council's housing strategy team and registered providers, where necessary to secure the most appropriate and deliverable mix of affordable housing tenures. If calculating the proportions of different types of affordable homes gives part of a new home, the Council expects the proportion to be rounded up, to one decimal place. The following mix of affordable housing is required:

Sites with 40% provision of affordable housing	Sites with 30% provision of affordable housing
10% social rented housing	10% social rented housing
65% affordable rented housing	56% affordable rented housing
25% affordable home ownership	34% affordable home ownership

Local policies in neighbourhood development plans should support the delivery of affordable homes needed in Purbeck, as required through this policy. Local planning policies may set locally specific requirements relating to the tenure mix of affordable housing where justified with robust local evidence.

Affordable housing provision should be provided on-site for all sites of 10 or more homes. A commuted sum will be sought from sites of between 2 and 9 homes and for any part homes from sites of 10 or more homes after provision of all whole homes required on site.

Affordable housing provision required as part of Purbeck Local Plan site allocations will be provided on site without exception. In any other circumstance, the payment of a commuted sum for delivery of affordable homes off-site, to a value equivalent to on-site provision, will only be agreed where there are clear site specific constraints that would impact the economic viability of development.

Where an applicant considers there are significant economic viability constraints that would prevent the provision of affordable housing in accordance with the policy, they will be required to provide full justification of the particular circumstances to the

Council's satisfaction. Where a viability assessment is required, it should refer back to the viability assessment that informed the plan, providing evidence of what has changed since then.

Any viability assessment will be funded by the applicant and should reflect the government's recommended approach as set out in National Planning Practice Guidance. The applicant will be expected to fund the independent verification of the submitted viability assessment by a person appointed by the Council.

To ensure the development of mixed and sustainable communities, the affordable housing element of schemes should be fully integrated or distributed through the site as far as possible.

Proposed supplementary Main Modification (SMM) 48: Chapter 4, Housing, title before paragraph 170 (deletion)

Submission draft text:

Rural and entry level exception sites

170 There is a lack of affordable homes in parts of Purbeck where people who live and work in the District cannot afford to buy a home. The Council's rural exception sites policy permits affordable homes in rural areas, which address local housing needs, and in locations that are likely to encourage sustainable patterns of development by enhancing or maintaining the vitality of existing rural communities. The parishes of Swanage and Wareham and parts of Upton are not designated as small rural settlements that are eligible for rural exception sites.

Justification for proposed Main Modification:

- To ensure that the local plan is consistent with national planning policy. The proposed Main Modification is needed to achieve consistency with the policies in Chapter 5 of the National Planning Policy Framework and the distinction between rural exception sites and entry level rural exception sites.
- To ensure that the local plan is effective. The proposed Main Modification includes an updated reference to the council area following local government re-organisation in Dorset in April 2019.
- This SMM supersedes MM48 previously presented as a proposed Main Modification.

Amended text:

Rural exception sites

170 There is a lack of affordable homes in parts of Purbeck where people who live and work in the local plan area cannot afford to buy a home. The Council's rural exception sites policy permits affordable homes in rural areas, which address local housing needs, and in locations that are likely to encourage sustainable patterns of development by enhancing or maintaining the vitality of existing rural communities. The parishes of Swanage and Wareham and parts of Upton are not designated as small rural settlements that are eligible for rural exception sites.

Proposed supplementary Main Modification (SMM) 49: Chapter 4, Housing, alterations, insertions and deletions paragraphs 171 and 172

Submission draft text:

- 171 The Council expects new homes on rural exception sites to be well designed, having regard to the effect on the surrounding environment, access to and from the site and flood risk. The Council will take account of the positive contribution that new affordable homes make to meeting local housing needs when assessing this type of application.
- 172 The affordable housing provided on rural exception sites should only be used to meet a clearly identified local need and occupied in perpetuity as an affordable home. Local need must be proved through an acceptable and up-to-date survey of parish housing need. The survey should demonstrate whether there are people living in the parish / village who are in housing need and unable to compete in the general housing market (to rent or buy) due to the low level of their income. Such considerations would include identification of the needs for "entry level" homes suitable for first time buyers that are not already being met by other ongoing or proposed development in Purbeck.

Justification for proposed Main Modification:

- To ensure that the local plan is legally compliant. The proposed Main Modification is needed to ensure that robust screening of likely significant effects is carried out and that appropriate mitigation is secured to avoid adverse effects on habitat sites.
- To ensure that the local plan is consistent with national planning policy and justified. The proposed Main Modification is needed to achieve consistency with policies in Chapter 5 of the National Planning Policy Framework and to outline the justification for the requirements in Policy H12.
- To ensure that the local plan is effective. The proposed Main Modification includes an updated reference to both United Kingdom and European law following European Union (Withdrawal) Act 2018.
- This SMM supersedes MM49 previously presented as a proposed Main Modification.

Amended text:

(insert before paragraph 171)

The Council recognises that high quality small scale rural exception sites around key service villages, local service villages and those other villages with a settlement boundary can have an important role in meeting local housing needs while enhancing and maintaining the vitality of rural communities. The Council's settlement hierarchy ranks settlements according to their size, and the number and range of services and facilities they offer residents. Taking account of the settlement hierarchy, and in order to encourage sustainable patterns of development across Purbeck, the number of homes on each rural exception site should reflect the size of the settlement that it most closely relates to and the opportunities for future residents to gain access to services and facilities.

- 171 The Council expects new homes on rural exception sites to be well designed, having regard to the effect on the surrounding environment (including the appearance and character of nearby settlements and the surrounding landscape), access to and from the site and flood risk. The Council will take account of the positive contribution that new affordable homes make to meeting local housing needs when assessing this type of application. The effects that affordable, and market, homes on rural exception sites have on European sites will need to be carefully considered on a case by case basis with respect to compliance with the Conservation of Habitats and Species (Amendment) (EU Exit) Regulations 2019, or any equivalent relevant legislation or regulations. The Council will screen proposed development for likely significant effects on the national site network (including European sites) alone, or in combination with other existing and proposed development or other plans and projects. Where there is a probability or risk of a significant effect, the proposed development will be subject of an appropriate assessment (taking into account the lifetime of the development). Development proposals should, therefore, be accompanied by information reasonably required to undertake an appropriate assessment, and demonstrate how the development will avoid or otherwise mitigate any adverse impact on the integrity of any relevant site(s) in the national site network over the life time of the development.
- 172 The affordable housing provided on rural exception sites should only be used to meet a clearly identified local need and occupied in perpetuity as an affordable home. Local need must be proved through an acceptable and up-to-date survey of parish housing need. The survey should demonstrate whether there are people living in the parish / village who are in housing need and unable to compete in the general housing market (to rent or buy) due to the low level of their income.

Proposed supplementary Main Modification (SMM) 52: Chapter 4, Housing, Policy H12

Submission draft policy:

Policy H12: Rural exceptions sites

In order to meet local community needs in rural areas, except in the parishes of Swanage, Wareham and Upton, affordable housing will be permitted in and around existing settlements where:

- a. the Council is satisfied that the proposal is capable of meeting an identified, current, local need for affordable homes within the parish, or immediately adjoining rural parishes;
- the site is not remote from existing buildings, and there is an opportunity to use sustainable modes of transport (walking, cycling and public transport) to access jobs, services and facilities, unless the applicant can demonstrate that there are no other suitable alternatives in the parish for addressing local need;
- c. the number of homes on each exception site should reflect community needs, the size of the village it most closely relates to, available infrastructure and services and the character of the surrounding area; and
- d. there are secure arrangements to ensure that the benefits of affordable housing will be enjoyed by subsequent as well as initial occupiers.

On rural exception sites a small amount of market housing may be permitted, provided it is demonstrated as being necessary to enable the provision of significant additional affordable housing to meet local needs. At least 70% of the homes will be affordable homes, unless the applicant can demonstrate through a financial appraisal that it would not be viable to deliver the required number of affordable homes, and provided that the scheme would still predominantly be an affordable housing scheme, in accordance with the definition of a rural exception site. The applicant will be expected to fund the independent verification of the submitted viability assessment by a person appointed by the Council.

Justification for proposed Main Modification:

- To ensure that the local plan is clear and effective. The proposed Main Modification clarifies the council's expectations around the balance between the mix of market and affordable homes permitted on rural exception sites, and ensure consistency with other planning policies relating to residential development outside settlements defined in the local plan.
- To ensure that the local plan is consistent with national policy. The proposed Main Modification encourages sustainable patterns of development and high quality design in accordance with national planning policy.
- To ensure that the local plan is legally compliant. The proposed Main Modification ensures robust screening of likely significant effects is carried out and that appropriate mitigation is secured to avoid adverse effects on habitat sites.
- To ensure that the local plan is effective. The proposed Main Modification includes an updated reference to both United Kingdom and European law following European Union (Withdrawal) Act 2018.
- This SMM supersedes MM52 previously presented as a proposed Main Modification.

Amended policy:

Policy H12: Rural exceptions sites

In order to meet local community needs in rural areas, except in the parishes of Swanage, Wareham and Upton, the development of rural exception sites for affordable housing will be supported, subject to the following:

- a. the site is closely related to, or adjoining, a settlement (as defined in the settlement hierarchy and including those 'other villages with a settlement boundary') and the number of homes on each exception site should reflect community needs, the size of the village it most closely relates to, available infrastructure and services;
- b. the Council is satisfied that the proposal is capable of meeting an up to date identified, current, local need for affordable homes within the parish, or immediately adjoining rural parishes;
- c. individually and cumulatively, the size, appearance and layout of proposed homes does not harm the character and value of any landscape or settlements potentially affected by the proposals;
- d. the site is not remote from existing buildings, and there is an opportunity to use sustainable modes of transport (walking, cycling and public transport) to access jobs, services and facilities, unless the applicant can demonstrate that there are no other suitable alternatives in the parish for addressing local need;

- e. the impact of proposed development on European sites, alone or in combination with other existing and proposed development, will be screened for likely significant effects under the Conservation of Habitats and Species Regulations (amended) (EU exit), 2019 and/or any equivalent relevant legislation or regulations. Where there is a probability or risk of a significant effect, the proposed development will be subject of an appropriate assessment (taking into account the lifetime of the development). Development proposals should, therefore, be accompanied by information reasonably required to undertake an appropriate assessment, and demonstrate how the development will avoid or otherwise mitigate any adverse impact on the integrity of any relevant site(s) in the national site network;
- f. there are secure arrangements to ensure that the benefits of affordable housing will be enjoyed in perpetuity by subsequent as well as initial occupiers; and
- g. if any market housing is proposed to facilitate delivery of affordable homes the applicant must demonstrate, through a viability assessment, that the number of market homes is restricted to the minimum required to facilitate delivery of the proposed affordable homes. Rural exception sites must primarily provide affordable housing. The applicant will be expected to fund the independent verification of the submitted viability assessment by a person appointed by the Council.

Proposed supplementary Main Modification (SMM) 53: Chapter 4, Housing, insert paragraph after paragraph 181

Submission draft text:

181 The Council's rural workers policy requires applicants to demonstrate that a rural business is economically viable. Where there is an essential functional need for a rural workers home for a rural business, to show that this business is economically viable, the Council expects applicants to submit evidence that the rural business has been established for a minimum of three years and profitable for at least one of those years. For new businesses, the Council will require evidence to demonstrate that the business has been planned on a sound financial basis. This should include estimates of the costs involved in starting the business and short / long term forecasts on net profit (taking account of all likely costs and anticipated re-investment).

Justification for proposed Main Modification:

- To ensure that the local plan is legally compliant. The proposed Main Modification ensures robust screening of likely significant effects is carried out and that appropriate mitigation is secured to avoid adverse effects on habitat sites.
- To ensure that the local plan is effective. The proposed Main Modification includes an updated reference to both United Kingdom and European law following European Union (Withdrawal) Act 2018.
- This SMM supersedes MM53 previously presented as a proposed Main Modification.

Amended text:

181 The Council's rural workers policy requires applicants to demonstrate that a rural business is economically viable. Where there is an essential functional need for a rural workers home for a rural business, to show that this business is economically viable, the Council expects applicants to submit evidence that the rural business has been established for a minimum of three years and profitable for at least one of those years. For new businesses, the Council will require evidence to demonstrate that the business has been planned on a sound financial basis. This should include estimates of the costs involved in starting the business and short / long term forecasts on net profit (taking account of all likely costs and anticipated re-investment).

(insert after paragraph 181)

The effects that rural worker homes have on European sites will need to be carefully considered on a case by case basis with respect to compliance with the Conservation of Habitats and Species (Amendment) (EU Exit) Regulations 2019, or any equivalent relevant legislation or regulations. The Council will screen proposed development for likely significant effects on the national site network (including European sites) alone, or in combination with other existing and proposed development and other plans and projects. Where there is a probability or risk of a significant effect, the proposed development will be subject of an appropriate assessment (taking into account the lifetime of the development). Applicants should provide full details of any mitigation measures needed to avoid or mitigate adverse impacts on the relevant sites within the national site network with their planning application, and demonstrate that mitigation can be delivered and maintained over the life time of development.

Proposed supplementary Main Modification (SMM) 54: Chapter 4, Housing, Policy H13

Submission draft policy:

Policy H13: Rural workers homes in the countryside

A rural worker's house will be permitted at, or near, the worker's existing place of work provided all of the following criteria are satisfied:

- a. it is essential for the rural business that one, or more, rural workers are readily available at most times to allow the business to function;
- b. no suitable accommodation exists (or could be made available) in established buildings on the site or in the immediate vicinity;
- c. it can be demonstrated that the rural business is economically viable; and
- d. the proposed home is sited to ensure that the rural worker can meet the businesses needs, is well-related to any existing building and is no larger than required to meet operational needs of the business.

If the Council considers that any of this evidence needs to be reviewed by an expert, the applicant will be expected to meet these costs in full.

Where a new home is permitted, occupancy will be subject to a condition that limits occupation to the person(s) currently or last employed as rural workers, or their surviving partner or dependent(s). Permission to vary or remove a condition limiting how a rural workers home can be occupied will only be given if the applicant can demonstrate that:

- e. the home has been realistically marketed for sale as a rural worker's home for a continuous period of at least 9 months within the last 12 months of the date when their application was submitted; and
- f. the rural business, or any other rural businesses in the local area, no longer needs one, or more, rural workers to be readily available at most times to allow the business to function.

Justification for proposed Main Modification:

- To ensure that the local plan is legally compliant. The proposed Main Modification ensures robust screening of likely significant effects is carried out and that appropriate mitigation is secured to avoid adverse effects on habitat sites.
- To ensure that the local plan is effective. The proposed Main Modification includes an updated reference to both United Kingdom and European law following European Union (Withdrawal) Act 2018.
- This SMM supersedes MM54 previously presented as a proposed Main Modification.

Amended policy:

Policy H13: Rural workers homes in the countryside

A rural worker's house will be permitted at, or near, the worker's existing place of work provided all of the following criteria are satisfied:

- a. it is essential for the rural business that one, or more, rural workers are readily available at most times to allow the business to function;
- b. no suitable accommodation exists (or could be made available) in established buildings on the site or in the immediate vicinity;
- c. it can be demonstrated that the rural business is economically viable;
- d. the impact of proposed development on the national site network (including European sites), alone or in combination with other existing and proposed development, will be screened for likely significant effects under the Conservation of Habitats and Species Regulations (amended) (EU exit), 2019 and/or any equivalent relevant legislation and regulations. Where there is a probability or risk of a significant effect, the proposed development will be subject of an appropriate assessment (taking into account the lifetime of the development). Development proposals should, therefore, be accompanied by information reasonably required to undertake an appropriate assessment, and demonstrate how the development will avoid or otherwise mitigate any adverse impact on the integrity of any relevant site(s) in the national site network; and
- e. the proposed home is sited to ensure that the rural worker can meet the business' needs, is well-related to any existing building and is no larger than required to meet operational needs of the business.

If the Council considers that any of this evidence needs to be reviewed by an expert, the applicant will be expected to meet these costs in full.

Where a new home is permitted, occupancy will be subject to a condition that limits occupation to the person(s) currently or last employed as rural workers, or their surviving partner or dependent(s). Permission to vary or remove a condition limiting how a rural workers home can be occupied will only be given if the applicant can demonstrate that:

- f. the home has been realistically marketed for sale as a rural worker's home for a continuous period of at least 9 months within the last 12 months of the date when their application was submitted; and
- g. the rural business, or any other rural businesses in the local area, no longer needs one, or more, rural workers to be readily available at most times to allow the business to function.

Proposed supplementary Main Modification (SMM) 59: Chapter 4, Housing, paragraphs 191 and 192

Submission draft text:

- 191 There are currently two authorised gypsy and traveller sites in Purbeck. Ash Oaks Park is a public site with 16 pitches. Little Acre is a private site with 1 pitch. The sites are situated close to each other near to Wareham within the green belt and a minerals safeguarding area. All of Little Acre is inside the 400 metre consultation zone for Morden Bog and Hyde Heath European site. Parts of Ash Oaks are also inside the 400 metres consultation zone for the same European site. From work undertaken to date on the Joint DPD it is not anticipated that any additional provision will be proposed within Purbeck District.
- 192 The Purbeck Local Plan's approach to planning for gypsy and travellers provides a complimentary planning framework to support delivery of the Joint DPD through establishing a positive criteria-based policy for considering gypsy and traveller applications. National planning guidance sets out key matters local planning authorities should take account of: the effective use of brownfield or derelict land; landscaping and the positive enhancement of the environment; promoting opportunities for healthy lifestyles; and avoiding isolation from the rest of the community. It suggests that councils should also consider any locally specific criteria to assess applications that may come forward on unallocated sites.

Justification for proposed Main Modification:

- To ensure that the local plan has been positively prepared. The proposed Main Modification clarifies that the development strategy in the local plan has been positively prepared in the context of the Dorset Local Plan following local government reorganisation in April 2019, and outlines a commitment to seek to meet the area's needs for gypsies, travellers and travelling showpeople through this emerging local plan.
- To ensure that the local plan is legally compliant. The proposed Main Modification ensures robust screening of likely significant effects is carried out and that appropriate mitigation is secured to avoid adverse effects on habitat sites.
- To ensure that the local plan is effective. The proposed Main Modification includes an updated reference to both United Kingdom and European law following European Union (Withdrawal) Act 2018.
- This SMM supersedes MM59 previously presented as a proposed Main Modification.

Amended text:

- 191 There are currently two authorised gypsy and traveller sites in Purbeck. Ash Oaks Park is a public site with 16 pitches. Little Acre is a private site with 1 pitch. The sites are situated close to each other near to Wareham within the green belt and a minerals safeguarding area. All of Little Acre is inside the 400 metre consultation zone for Morden Bog and Hyde Heath European site. Parts of Ash Oaks are also inside the 400 metres consultation zone for the same European site. The Council has not been able to identify any available and suitable sites for allocation through this plan to meet the areas accommodation needs of gypsies, travellers, travelling showpeople and those who have been excluded from the planning definition of gypsies, travellers and travelling showpeople. However, it will identify appropriate sites in the new council area to meet the assessed accommodation needs of gypsies, travellers, travellers, travellers, travelling showpeople and those people who have been excluded from the planning definition of gypsies, travellers and travelling showpeople, as part of the preparation of the Dorset Council Local Plan.
- 192 The Purbeck Local Plan's approach to planning for gypsy and travellers provides a complimentary planning framework in the interim period pending adoption of the Dorset Council Local Plan by establishing a positive criteria-based policy for considering gypsy and traveller applications. National planning guidance sets out key matters local planning authorities should take account of: the effective use of brownfield or derelict land; landscaping and the positive enhancement of the environment; promoting opportunities for healthy lifestyles; and avoiding isolation from the rest of the community. It suggests that councils should also consider any locally specific criteria to assess applications that may come forward on unallocated sites. The effects that gypsies, travellers, travelling showpeople sites (and those sites for people who have been excluded from the planning definition of gypsies, travellers and travelling showpeople) have on the national site network (including European sites) will need to be carefully considered on a case by case basis with respect to compliance with the Conservation of Habitats and Species (Amendment) (EU Exit) Regulations 2019, or any equivalent relevant legislation or regulations. The Council will screen proposed development for likely significant effects on the national site network, alone or in combination with other existing and proposed development and other plans and projects. Where there is a probability or risk of a significant effect, the proposed development will be subject of an appropriate assessment (taking into account the lifetime of the development). Applicants should provide full details of any mitigation measures needed to avoid or mitigate adverse impacts on relevant site(s) within the national site network with their planning application, and demonstrate that the mitigation can be delivered and maintained over the life time of development.

Proposed supplementary Main Modification (SMM) 60: Chapter 4, Housing, Policy H15

Submission draft policy:

Policy H15: Meeting the needs of gypsy, traveller and travelling showpeople

Gypsy, traveller and travelling showpeople sites will be permitted where all of the criteria listed below have been addressed to the satisfaction of the Council:

- a. the occupants have easy access to existing services and facilities including: schools, shops, health services and public transport;
- b. the site can be safely accessed and adequate on-site parking, turning and storage can be provided;
- c. the use would not result in harmful overlooking, overshadowing, noise, or light pollution for occupants of the site or neighbours; and
- d. the use would not demonstrably harm the appearance, character, and setting of the surrounding landscape and the historic environment.

Justification for proposed Main Modification:

- To ensure that the local plan is legally compliant. The proposed Main Modification ensures robust screening of likely significant effects is carried out and that appropriate mitigation is secured to avoid adverse effects on habitat sites.
- To ensure that the local plan is effective. The proposed Main Modification includes an updated reference to both United Kingdom and European law following European Union (Withdrawal) Act 2018.
- This SMM supersedes MM60 previously presented as a proposed Main Modification.

Amended policy:

Policy H15: Meeting the needs of gypsy, traveller and travelling showpeople

Gypsy, traveller and travelling showpeople sites will be permitted where all of the criteria listed below have been addressed to the satisfaction of the Council:

- a. the occupants have easy access to existing services and facilities including: schools, shops, health services and public transport;
- b. the site can be safely accessed and adequate on-site parking, turning and storage can be provided;
- c. the use would not result in harmful overlooking, overshadowing, noise, or light pollution for occupants of the site or neighbours;
- d. the impact of proposed development on European sites, alone or in combination with other existing and proposed development, will be screened for likely significant effects under the Conservation of Habitats and Species Regulations (amended) (EU exit), 2019 and/or any equivalent relevant legislation or regulations. Where there is a probability or risk of a significant effect, the proposed development will be subject of an appropriate assessment (taking into account the lifetime of the development). Development proposals should, therefore, be accompanied by information reasonably required to undertake an appropriate assessment, and demonstrate how the development will avoid or otherwise mitigate any adverse impact on the integrity of any relevant site(s) in the national site network; and
- e. the use would not demonstrably harm the appearance, character, and setting of the surrounding landscape and the historic environment.

Proposed supplementary Main Modification (SMM) 61: Chapter 5, Economy, Policy EE1

Submission draft policy:

Policy EE1: Employment land supply

To enable the growth of high quality employment opportunities and a prosperous local economy, provision is made for 47.0 hectares of available employment land at a range and choice of employment sites, particularly in the District's towns and villages and including the development of strategic employment sites of 45.7 hectares at Holton Heath and Dorset Innovation Park.

The following employment sites below, and identified on the policies map, will be safeguarded for employment uses (B1, B2 and B8).

Reference	Site Name	Parish		Estimated Remaining Availability (Ha)
Strategic en	nployment sites			
ES1	Holton Heath Trading Park	Sandford	35.0	5.7
ES2	Dorset Innovation Park	Wool and Winfrith	50.0	40.0*
	(Enterprise Zone)			
Other identi	fied employment sites			
ES3	Townsend Business Park,	Bere Regis	0.8	0.0
	North Street			
ES4	Old Milk Depot	Corfe Castle	0.4	0.3
ES5	Freeland Business Park,	Lytchett Matravers	0.6	0.0
	Wareham Road			
ES6	Factory Road Trading	Lytchett Minster &	3.9	0.0
	Estate	Upton		
ES7	Axium Centre	Organford	0.5	0.0

ES8	Romany Works Estate	Sandford	1.6	0.0
ES9	Prospect Business Park	Swanage	2.2	0.0
ES10	Victoria Avenue Estate	Swanage	2.4	0.0
ES11	Sandford Lane Estate	Wareham	9.0	1.0
ES12	Admiralty Park (Site with Certificate of Lawfulness)	Sandford	12.0	0.0
Total Provision			118.4	47.0
* (including 10ha post 2023)				

Justification for proposed Main Modification:

- To ensure that the local plan effective and justified. The proposed Main Modification reflects updates on the extent of safeguarded employment land, and estimates of remaining land from the council's evidence around the need for employment land and habitat restoration at Dorset Innovation Park.
- To ensure that the local plan is effective and justified. The proposed Main Modification relating to safeguarded employment land at Wareham and Bere Regis reflects local policies in emerging and made local policies in neighbourhood plans in these areas (also having regard to the respective land supplies and needs for new homes and employment land).
- To ensure the local plan is clear, unambiguous and effective. The proposed Main Modification reflects changes to the Use Classes Order arising from The Town and Country Planning (Use Classes) (Amendment) (England) Regulations 2020 which come into effect on 1st September 2020. The 2020 regulations revoke the parts of the preceding order which refer to Use Class B1.
- To ensure that the local plan is effective. The proposed Main Modification includes an updated reference to the council area following local government re-organisation in Dorset in April 2019.
- This SMM supersedes MM61 previously presented as a proposed Main Modification.

Amended policy:

Policy EE1: Employment land supply

To enable the growth of high quality employment opportunities and a prosperous local economy, provision is made for 46.01 hectares of available employment land at a range and choice of employment sites, particularly in Purbeck's towns and villages and including the development of strategic employment sites of 44.1 hectares at Holton Heath and Dorset Innovation Park.

The following employment sites below, and identified on the policies map, will be safeguarded for employment uses (including uses in classes B2, B8 or any other light industrial uses falling outside these classes).

Reference	Site Name	Parish	Extent (Ha)	Estimated Remaining Availability (Ha)
Strategic en	nployment sites			
ES1	Holton Heath Trading Park	Sandford	35.0	5.7
ES2	Dorset Innovation Park (Enterprise Zone)	Wool and Winfrith	43.4	38.4
Other identi	fied employment sites	•	•	
ES3	Townsend Business Park, North Street	Bere Regis	1.86	0.7
ES4	Old Milk Depot	Corfe Castle	0.4	0.3
ES5	Freeland Business Park, Wareham Road	Lytchett Matravers	0.6	0.0
ES6	Factory Road Trading Estate	Lytchett Minster & Upton	3.9	0.0
ES7	Axium Centre	Organford	0.5	0.0
ES8	Romany Works Estate	Sandford	1.6	0.0

ES9	Prospect Business Park	Swanage	2.2	0.0
ES10	Victoria Avenue Estate	Swanage	2.4	0.0
ES11	Sandford Lane Estate	Wareham	9.0	1.0
ES12	Admiralty Park (Site with Certificate of Lawfulness)	Sandford	12.0	0.0
ES13	West Minster Road Industrial	Wareham	2.5	0.0
ES14	Johns Road Industrial	Wareham	0.5	0.0
Total Pro	Total Provision			46.1

Proposed supplementary Main Modification (SMM) 63: Chapter 5, Economy, Policy EE2

Submission draft policy:

Policy EE2: Planning for employment

New employment provision

New employment provision and the expansion of existing employment use(s) should be directed to the District's identified employment land allocations or other suitable locations in accordance with Policy V1: Spatial strategy for sustainable communities.

New employment uses and the expansion of existing employment uses will be encouraged in rural areas through the conversion of buildings or well-designed new buildings, if the size, appearance and layout of the proposal does not harm the character of the surrounding landscape. The diversification of agricultural or rural businesses to help rural regeneration and improve the sustainability of communities will be permitted provided any impact can be satisfactorily mitigated.

It is important that new employment uses consider sustainable transport modes to support proposals and are in compliance with Policy I2: Improving accessibility and transport. Major employment developments (over 1ha) that generate significant amounts of movement will be required to implement sustainable travel plans.

Redevelopment or change of use of employment land

The Council will regularly monitor its employment land supply requirements and need and consider the re-designation of identified employment land for alternative suitable uses if there is no prospect of bringing the site forward for employment uses over the plan period.

Proposals for development in use classes other than B1, B2 or B8 uses may be permitted where they are appropriate to the location and the proposal:

- a. would not result in an excessive reduction in the supply of employment land for B1, B2 and B8 uses, taking into account;
 - i. the overall amount;

- ii. range; and
- iii. choice of available employment land for the remainder of the plan period; and,
- b. would not have an adverse impact upon the amenity and operation of neighbouring properties and businesses; and,
- c. demonstrates that the current use has been realistically marketed for a period of at least 9 months in the 12 months prior to the application, to demonstrate that there is no longer a reasonable prospect of the site being used for the existing employment use.

Justification for proposed Main Modification:

- To ensure that the local plan is effective. The proposed Main Modification clarifies the scope of the policy in respect to 'safeguarded' and other employment land.
- To ensure that the local plan is consistent with national planning policy. The proposed Main Modification reflects paragraph 175 a) of the National Planning Policy Framework around taking account of the effects of development on biodiversity.
- To ensure that the local plan is effective. The proposed Main Modification seeks to make it clear how proposals relating to existing employment land which is not safeguarded through Policy EE1 will be assessed.
- To ensure that the local plan is legally compliant. The proposed Main Modification ensures robust screening of likely significant effects is carried out and that appropriate mitigation is secured to avoid adverse effects on habitat sites.
- To ensure the local plan is clear, unambiguous and effective. The proposed Main Modification reflects changes to the Use Classes Order arising from The Town and Country Planning (Use Classes) (Amendment) (England) Regulations 2020 which come into effect on 1st September 2020. The 2020 regulations revoke the parts of the preceding order which refer to Use Class B1.
- To ensure that the local plan is effective. The proposed Main Modification includes an updated reference to both United Kingdom and European law following European Union (Withdrawal) Act 2018 and an updated reference to the council area following local government re-organisation in Dorset in April 2019.
- This SMM supersedes MM63 previously presented as a proposed Main Modification.

Amended policy:

Policy EE2: Planning for employment

New employment provision

New employment provision and the expansion of existing employment use(s) should be directed to the Purbeck's identified employment land allocations or other suitable locations in accordance with Policy V1: Spatial strategy for sustainable communities.

New employment uses and the expansion of existing employment uses will be encouraged in rural areas through the conversion of buildings or well-designed new buildings, if the size, appearance and layout of the proposal does not harm the character of the surrounding landscape or have an adverse impact on biodiversity. The impact of proposed development on the national site network (including European sites), alone or in combination with other existing and proposed development, will be screened for likely significant effects under the Conservation of Habitats and Species Regulations (amended) (EU exit), 2019 and/or any equivalent relevant legislation and regulations. Where there is a probability or risk of a significant effect, the proposed development will be subject of an appropriate assessment (taking into account the lifetime of the development). Development proposals should, therefore, be accompanied by information reasonably required to undertake an appropriate assessment, and demonstrate how the development will avoid or otherwise mitigate any adverse impact on the integrity of any relevant site(s) in the national site network. The diversification of agricultural or rural businesses to help rural regeneration and improve the sustainability of communities will be permitted provided any impact can be satisfactorily mitigated.

It is important that new employment uses consider sustainable transport modes to support proposals and are in compliance with Policy I2: Improving accessibility and transport. Major employment developments (over 1ha) that generate significant amounts of movement will be required to implement sustainable travel plans.

Effective use of safeguarded employment land identified in Policy EE1

The Council will regularly monitor its employment land supply, and the need for employment land. It will assess whether the supply of safeguarded employment land needs to be updated as part of the review of the policies and strategies in this plan.

Where there is no reasonable prospect of a planning application being submitted for development in use classes B2, B8 or light industrial uses on the safeguarded employment land identified in Policy EE1 alternative uses may be permitted where development:

- a. would not result in an excessive reduction in the supply of employment land for B2, B8 and light industrial uses, taking into account;
 - i. the overall amount;
 - ii. range; and
 - iii. choice of available employment land for the remainder of the plan period; and
- b. the impact of proposed development on European sites, alone or in combination with other existing and proposed development, will be screened for likely significant effects under the Conservation of Habitats and Species Regulations (amended) (EU exit), 2019 and/or any equivalent relevant legislation and regulation). Where there is a probability or risk of a significant effect, the proposed development will be subject of an appropriate assessment (taking into account the lifetime of the development). Development proposals should, therefore, be accompanied by information reasonably required to undertake an appropriate assessment, and demonstrate how the development will avoid or otherwise mitigate any adverse impact on the integrity of any relevant site(s) in the national site network; and
- c. would not have an adverse impact upon the amenity and operation of neighbouring properties and businesses; and,
- d. demonstrates that the current use has been realistically marketed for a period of at least 9 months in the 12 months prior to the application.

Where identified in The Bournemouth, Christchurch, Poole and Dorset Waste Plan 2019, or where required in connection with existing development, waste management infrastructure may be permitted on safeguarded employment land following assessment against criteria b and c of this policy.

Proposed supplementary Main Modification (SMM) 64: Chapter 5, Economy, paragraph 215

Submission draft text:

215 Wareham's town centre is also defined but the Neighbourhood Plan Group is looking to extend this boundary through their plan to increase the potential for Wareham. The Wareham Neighbourhood Plan Group anticipates completing its plan sometime in 2019.

Justification for proposed Main Modification:

- To ensure that the local plan is effective. The proposed Main Modification reflects updated information on making the Wareham Neighbourhood Plan following consultation on proposed Main Modifications. The council has also updated local plan policies maps to avoid conflict between the plans on this issue.
- This SMM supersedes MM64 previously presented as a proposed Main Modification.

Amended text:

215 Wareham's town centre is also defined but the Neighbourhood Plan extends this boundary to increase the potential for Wareham. The Wareham Neighbourhood Plan was made by Dorset Council on 8 November 2021. The local plan policies maps which define the town centre reflect those boundaries in the made neighbourhood plan.

Proposed supplementary Main Modification (SMM) 65: Chapter 5, Economy, Policy EE3

Submission draft policy:

Policy EE3: Vibrant town and local centres

The Purbeck Local Plan supports provision of an additional 700sqm (net) convenience retail floorspace.

The delivery of the additional need will be encouraged on associated housing allocations; Policy H4: Moreton Station / Redbridge Pit and Policy H5: Wool. Identified provision at these locations will be of an appropriate scale and type relative to the allocations.

Retail development in Purbeck will be managed in accordance with Policy V1: Spatial strategy for sustainable communities. Identified retail centres in the District include:

- a. town centres of Swanage, Wareham and Upton; and
- b. local centres of Wool, Bere Regis, Lytchett Matravers and Corfe Castle.

Ground floor changes of use in town and local centres within Class A of the Use Classes Order may be permitted, provided that the proposed use would not harm the vitality, viability and functionality of the centre as a whole.

Out of town retail proposals for main town centre uses, as defined in the NPPF, will be permitted where:

- c. there is an identified need;
- d. it has been demonstrated that the location is appropriate in accordance with the sequential test as required by national planning guidance;
- e. proposals over 200sqm (gross) are supported by a retail impact assessment that establishes the development would not harm the vitality or viability of town and local centres.

Existing provision

Development leading to the loss of uses within Class A1, A2 and A3 or the loss of D1 and D2 uses will only be permitted if:

- f. the change of use would not harm the vitality and viability of the town centre or local centre; and
- g. it can be demonstrated that there is no market interest to acquire or invest in the site for retail or leisure uses and the facility had been realistically marketed for nine months over the twelve-month period prior to the application being submitted.

Justification for proposed Main Modification:

- To ensure that the local plan is effective. The proposed Main Modification seeks to define the policy requirements (around convenience retail floor space and changes of use at ground floor) clearly and unambiguously, clarify the council's objectives around the distribution of retail development and clarify that paragraph 97 of the National Planning Policy Framework will also be relevant when considering applications relating to open space and sport and recreational buildings.
- To ensure that the local plan is legally compliant. The proposed Main Modification ensures robust screening of likely significant effects is carried out and that appropriate mitigation is secured to avoid adverse effects on habitat sites.
- To ensure consistency with national planning policy. The proposed Main Modification will ensure consistency with paragraph 97 of the National Planning Policy Framework.
- To ensure the local plan is clear, unambiguous and effective. The proposed Main Modification reflects changes to the Use Classes Order arising from The Town and Country Planning (Use Classes) (Amendment) (England) Regulations 2020 which come into effect on 1st September 2020. The 2020 regulations revoke the parts of the preceding order which refer to Use Classes A1, A2 and A3. These uses are subsumed with class E.1 'Commercial, Business and Service'. Changes between uses on the newly defined class will not require planning permission.
- To ensure that the local plan is effective. The proposed Main Modification includes an updated reference to both United Kingdom and European law following European Union (Withdrawal) Act 2018 and an updated reference to the council area following local government re-organisation in Dorset in April 2019.
- This SMM supersedes MM65 previously presented as a proposed Main Modification.

Amended policy:

Policy EE3: Vibrant town and local centres

The Purbeck Local Plan supports provision of an additional 700sqm (net) convenience retail floorspace. Policy H4: Moreton Station/Redbridge Pit requires the provision of 350sqm of the additional convenience floor space and Policy H5: Wool requires the provision of the remaining 350sqm of the additional convenience floor space. Identified provision at these locations will be of an appropriate scale and type relative to the allocations.

Retail development in Purbeck will be managed in accordance with the settlement hierarchy. Identified retail centres in Purbeck include:

- a. town centres of Swanage, Wareham and Upton; and
- b. local centres of Wool, Bere Regis, Lytchett Matravers and Corfe Castle.

Ground floor changes of use in town and local centres will be permitted, provided that the proposed use would not harm the vitality, viability and functionality of the centre as a whole.

Out of town retail proposals for main town centre uses, as defined in the NPPF, will be permitted where:

- c. there is an identified need;
- d. it has been demonstrated that the location is appropriate in accordance with the sequential test as required by national planning guidance; and
- e. proposals over 200sqm (gross) are supported by a retail impact assessment that establishes the development would not harm the vitality or viability of town and local centres.

The impact of proposed development on the national site network (including European sites), alone or in combination with other existing and proposed development, will be screened for likely significant effects under the Conservation of Habitats and Species Regulations (amended) (EU exit), 2019 and/or any equivalent relevant legislation and regulations. Where there is a probability or

risk of a significant effect, the proposed development will be subject of an appropriate assessment (taking into account the lifetime of the development). Development proposals should, therefore, be accompanied by information reasonably required to undertake an appropriate assessment, and demonstrate how the development will avoid or otherwise mitigate any adverse impact on the integrity of any relevant site(s) in the national site network.

Existing provision

Development leading to the loss of uses within Class E will only be permitted if:

- f. it can be proven that the provision is surplus to requirements;
- g. the change of use would not harm the vitality and viability of the town centre or local centre; and
- h. the impact of proposed development on the national site network (including European sites), alone or in combination with other existing and proposed development, will be screened for likely significant effects under the Conservation of Habitats and Species Regulations (amended) (EU exit), 2019 and/or any equivalent relevant legislation and regulations. Where there is a probability or risk of a significant effect, the proposed development will be subject of an appropriate assessment (taking into account the lifetime of the development). Development proposals should, therefore, be accompanied by information reasonably required to undertake an appropriate assessment, and demonstrate how the development will avoid or otherwise mitigate any adverse impact on the integrity of any relevant site(s) in the national site network.

Proposed supplementary Main Modification (SMM) 66: Chapter 5, Economy, Policy EE4

Submission draft policy:

Policy EE4: Supporting vibrant and attractive tourism

Development opportunities to enhance the visitor economy will be supported where they are of a scale, type and appearance appropriate to the locality and provide local economic benefits.

Hotels and bed and breakfast accommodation should be in accordance with Policy V1: Spatial strategy for sustainable communities in existing towns and villages with a settlement boundary.

The Council will permit:

- i. conversion of existing buildings;
- ii. limited new development that is closely related to existing buildings;
- iii. campsites;
- iv. caravan sites; and
- v. other buildings used as holiday accommodation;

for tourist related activities accommodation provided it:

- a. would not result in an adverse impact, particularly in accumulation, upon designated and non-designated landscapes and local, national and international sites of biodiversity importance;
- b. does not result in harmful impacts upon local services and the capacity of roads and other infrastructure;
- c. is relative to the scale and nature of the development;

d. can demonstrate that it would result in benefits for the economy of Purbeck; and

If located within the AONB or green belt, would meet the requirements of national policy as well as clauses a-d above.

Existing tourist accommodation

Proposals that would lead to the loss or change of use of a hotel or other accommodation in Use Class C1 will only be permitted:

- e. where the proposal would affect five or fewer lettable bedrooms, or:
- f. it can be demonstrated that there is no market interest in acquisition or investment to allow the continued profitable operation of the business; and
- g. the planning application demonstrates that the facility has been realistically marketed without success for a continuous period of 9 months over the 12 month period prior to the application being submitted.

Justification for proposed Main Modification:

- To ensure that the local plan is legally compliant. The proposed Main Modification requires decision makers to undertake robust screening of likely significant effects and that appropriate mitigation is secured to avoid development adversely affecting the integrity of habitat sites in accordance with the Conservation of Habitats and Species (Amendment) (EU Exit) Regulations 2019.
- To ensure that the local plan is effective. The proposed Main Modification ensures that the policy reflects the council's spatial strategy for the distribution of development.
- To ensure that the local plan is effective. The proposed Main Modification includes an updated reference to both United Kingdom and European law following European Union (Withdrawal) Act 2018.
- This SMM supersedes MM66 previously presented as a proposed Main Modification.

Amended policy:

Policy EE4: Supporting vibrant and attractive tourism

Development opportunities to enhance the visitor economy will be supported where they are of a scale, type and appearance appropriate to the locality and provide local economic benefits.

Hotels and bed and breakfast accommodation should be distributed in accordance with the settlement hierarchy, inside the settlement boundaries identified on the Policies Map.

Outside settlement boundaries the Council will permit:

- i. conversion of existing buildings;
- ii. limited new development that is closely related to existing buildings;
- iii. campsites; and
- iv. caravan sites.

for tourist related activities and tourist accommodation, provided it:

- a. the impact of proposed development on the national site network (including European sites), alone or in combination with other existing and proposed development, will be screened for likely significant effects under the Conservation of Habitats and Species Regulations (amended) (EU exit), 2019 and/or any equivalent relevant legislation or regulations. Where there is a probability or risk of a significant effect, the proposed development will be subject of an appropriate assessment (taking into account the lifetime of the development). Development proposals should, therefore, be accompanied by information reasonably required to undertake an appropriate assessment, and demonstrate how the development will avoid or otherwise mitigate any adverse impact on the integrity of any relevant site(s) in the national site network; and
- b. it does not result in harmful impacts upon local services and the capacity of roads and other infrastructure; and

- c. the scale of any proposed buildings, and nature, of the development does not harm the character and value of any landscape or settlement potentially affected by the proposals, and avoids any adverse impact to the amenity of neighbouring uses; and
- d. it can demonstrate that it would result in benefits for the economy of Purbeck; and
- e. if located within the AONB or green belt, would meet the requirements of national policy as well as clauses a-d above.

Existing tourist accommodation

Proposals that would lead to the loss or change of use of a hotel or other accommodation in Use Class C1 will only be permitted:

- f. where the_proposal would affect five or fewer lettable bedrooms, or:
- g. it can be demonstrated that there is no market interest in acquisition or investment to allow the continued profitable operation of the business; and
- h. the impact of proposed development on the national site network (including European sites), alone or in combination with other existing and proposed development, will be screened for likely significant effects under the Conservation of Habitats and Species Regulations (amended) (EU exit), 2019 and/or any equivalent relevant legislation and regulations. Where there is a probability or risk of a significant effect, the proposed development will be subject of an appropriate assessment (taking into account the lifetime of the development). Development proposals should, therefore, be accompanied by information reasonably required to undertake an appropriate assessment, and demonstrate how the development will avoid or otherwise mitigate any adverse impact on the integrity of any relevant site(s) in the national site network; and
- i. the planning application demonstrates that the facility has been realistically marketed without success for a continuous period of 9 months over the 12 month period prior to the application being submitted.

Proposed supplementary Main Modification (SMM) 68: Chapter 6, Infrastructure, paragraph 230, insertion

Submission draft text:

230 In addition to mitigating the impact of development on heathlands, other essential infrastructure has been identified that is required to meet Habitats Regulations requirements and, thereby, enable development. Development must ensure that it does not add to the over-enrichment of the water in Poole Harbour Special Protection Area (SPA), and mitigate for disturbance to the wildlife of the harbour.

Justification for proposed Main Modification:

- To ensure that the local plan is legally compliant and effective. The proposed Main Modification deletes the reference to Supplementary Planning Documents or other standalone documents in the policy as this would give them status as part of the development plan without these documents being subject to the same statutory processes of preparation, consultation and examination (as specified in the Planning and Compulsory Purchase Act 2004 and Town and County Planning (Local Planning) (England) Regulations 2012.
- This SMM supersedes MM68 previously presented as a proposed Main Modification.

Amended text:

230 In addition to mitigating the impact of development on heathlands, other essential infrastructure has been identified that is required to meet Habitats Regulations requirements and, thereby, enable development. Development must ensure that it does not add to the over-enrichment of the water in Poole Harbour Special Protection Area (SPA), and mitigate for disturbance to the wildlife of the harbour.

(insert after paragraph 230)

Supplementary Planning Documents (SPD) provide guidance on avoiding or mitigating the impacts of residential and tourism development, equestrian activities on heathland and nutrient enrichment of Poole Harbour. These SPDs support policies E8 Dorset Heathlands and E9 Poole Harbour.

Proposed supplementary Main Modification (SMM) 69: Chapter 6, Infrastructure, Policy I1

Submission draft policy:

Policy I1: Developer contributions to deliver Purbeck's infrastructure

The Council will work with its partners, funding bodies and infrastructure providers to secure the infrastructure required to enable sustainable growth to meet the needs of Purbeck.

Developer contributions will be sought from new proposals through a range of mechanisms in order to achieve timely and effective investment in infrastructure and secured through the application of Community Infrastructure Levy, S106 agreements and S278 agreements for works to the highway.

As part of the process of securing site specific developer contributions, the Council will have regard to the overall costs of development, including CIL, and work with applicants to ensure necessary investment in infrastructure can be secured whilst enabling otherwise sustainable and viable development to proceed. Contributions will be sought as follows:

- a. affordable housing contributions will be secured through S106 agreements in accordance with national policy and Policy H11: Affordable housing;
- b. compliance with policy requirements to address Habitats Regulations will be secured through S106 agreements from allocated sites. Small sites will contribute to mitigation through the payment of CIL;
- c. local transport, health and open space improvements to address site specific impacts will be secured through S106 agreements on allocated sites. Site specific infrastructure requirements are set out in the site policies and evidenced in the Infrastructure Development Plan. A contribution of £80 per house will be collected towards extending GP facilities, where the local surgery is at capacity. These rates may be revised by the relevant health body;
- d. strategic transport projects will be funded through CIL or by securing external funding; and
- e. for sites of 10 or more dwellings contributions for education provision will be secured through a S106 tariff towards the capital costs of servicing an increasing pupil population at a rate of £6,161 for each dwelling of 2 or more bedrooms, not including

dwellings restricted to older people. These rates may be revised by the local education authority.

If the applicant considers there are site specific considerations that mean they are unable to provide any of the above, the Council expects applicants to submit a financial viability appraisal with their planning application. The applicant will be expected to fund the independent verification of the submitted viability assessment by a person appointed by the Council.

Justification for proposed Main Modification:

- To ensure that the local plan is effective. The proposed Main Modification ensures, following the adoption of the Recreation in Poole Harbour SPD, that the policy requirements are clearly expressed and details how funding for habitat sites mitigation (to avoid adverse impacts on the integrity of these sites) will be secured.
- To ensure that the local plan is effective. The proposed Main Modification clarifies which mechanisms the council expects to be used to secure delivery or funding for heathland and nutrient mitigation taking account of SMM to supporting text (SMM87) and Policy E9 (SMM21).
- To ensure the local plan is effective and justified. The proposed Main Modification clarifies the policy and elaborates how education contribution will be spent.
- This SMM supersedes MM69 previously presented as a proposed Main Modification.

Amended policy:

Policy I1: Developer contributions to deliver Purbeck's infrastructure

The Council will work with its partners, funding bodies and infrastructure providers to secure the infrastructure required to enable sustainable growth to meet the needs of Purbeck.

Developer contributions will be sought from new proposals through a range of mechanisms in order to achieve timely and effective investment in infrastructure and secured through the application of Community Infrastructure Levy, S106 agreements and S278 agreements for works to the highway.

As part of the process of securing site specific developer contributions, the Council will have regard to the overall costs of development, including CIL, and work with applicants to ensure necessary investment in infrastructure can be secured whilst enabling otherwise sustainable and viable development to proceed. Contributions will be sought as follows:

- a. affordable housing contributions will be secured through S106 agreements in accordance with national policy and Policy H11: Affordable housing;
- b. habitats mitigation will be secured through a combination of CIL and S106 agreements with CIL rates being set to reflect this approach:

i. for sites of 50 dwellings or more, heathland mitigation and nutrient mitigation (where necessary for compliance with Policy E9 and/or relevant legislation or regulations) will be secured through S106 agreements whereas mitigation of recreation impacts on Poole Harbour will be secured through CIL

ii. for small sites and windfall developments of less than 50 dwellings, all habitats mitigation will be secured on a site by site basis through either S106 or through CIL;

- c. local transport, health and formal and informal recreation, sport and/or open space improvements to address site specific impacts will be secured through S106 agreements on allocated sites. Site specific transport and health infrastructure requirements are set out in the site policies and evidenced in the Infrastructure Development Plan. A contribution of £80 per house will be collected towards extending GP facilities, where the local surgery is at capacity. These rates may be revised by the relevant health body. Contributions to off-site open space/recreation improvements will be secured through S106 agreements;
- d. strategic transport projects will be funded through CIL or by securing external funding; and
- e. for sites of 10 or more dwellings contributions for education provision will be secured through a S106 agreement towards the provision of additional school facilities to meet the need of pupils generated by the development at a rate of £6,161 for each dwelling of 2 or more bedrooms, not including dwellings restricted to older people. These rates may be revised by the local education authority.

If the applicant considers there are site specific considerations that mean they are unable to provide any of the above, the Council expects applicants to submit a full financial viability appraisal with their planning application. The applicant will be expected to fund the independent verification of the submitted viability assessment by a person appointed by the Council.

Proposed supplementary Main Modification (SMM) 71: Chapter 6, Infrastructure, Policy I2

Submission draft policy:

Policy I2: Improving accessibility and transport

The Council will work with and support its partners to create a safe, well-maintained and efficient transport system across the District that supports economic growth and which:

- a. builds on its location through improvements to road and rail connections and other public transport provision;
- b. promotes transport choice through improvements to public transport services, the protection and improvement of public rights of way and promotion of walking and cycling networks to provide a genuine alternative to the car and facilitate changes in travel habits; and
- c. promotes and improves safety, security and opportunities for healthy lifestyle choices.

This will be achieved through the identification and promotion of opportunities to deliver improvements in road and rail connections, expansion of the District's cycle and pedestrian routes, enhancing the connectivity between various modes of transport, and supporting the provision of local services and facilities that reduce the need to travel, including, wherever possible, reducing reliance on the car.

Proposals for development will be required to support the Council's priorities for transport outlined above and will be permitted where they:

- d. are located in the most accessible location and ideally reduce the need to travel;
- e. maximise the use of alternative and sustainable forms of travel;
- f. are supported by a detailed transport assessment and a travel plan where it is likely the proposal would result in significant transport implications;

- g. provide appropriate access to local services and facilities by foot, cycle and public transport, and safe and convenient connections to existing routes and public rights of way;
- h. do not compromise highway safety(including access for emergency vehicles), and/or contribute towards new/improved access to the highway and improvement of the local highway;
- i. provide for adequate parking levels in line with the Bournemouth, Poole and Dorset Residential Car Parking Strategy, and non-residential parking guidelines;
- j. where appropriate make provision in agreement with the Council and Highway Authority, for new electric vehicle charging points; and
- k. provide the infrastructure required for Superfast Broadband.

Justification for proposed Main Modification:

- To ensure that the local plan is legally compliant and effective. The proposed Main Modification deletes the reference to Supplementary Planning Documents or other standalone documents in the policy as this would give them status as part of the development plan without these documents being subject to the same statutory processes of preparation, consultation and examination (as specified in the Planning and Compulsory Purchase Act 2004 and Town and County Planning (Local Planning) (England) Regulations 2012.
- To ensure that the local plan is effective. The proposed Main Modification reflects that further site specific consultation may be required with energy suppliers to ensure capacity in the existing electricity network. The allowance in the viability assessment (£500 per dwelling) may not be sufficient to meet costs.
- To ensure that the local plan is effective and consistent with national planning policy. The proposed Main Modification clarifies the relationship between strategic and local planning policy in relation to accessibility and transport.
- To ensure that the local plan is effective. The proposed Main Modification clarifies the relationship between the requirements in Policy I2 and non-strategic policies in neighbourhood development plans.
- To ensure that the local plan is effective. The proposed Main Modification includes an updated reference to the council area following local government re-organisation in Dorset in April 2019.

• This SMM supersedes MM71 previously presented as a proposed Main Modification.

Amended policy:

Policy I2: Improving accessibility and transport

The Council will work with and support its partners to create a safe, well-maintained and efficient transport system across Purbeck that supports economic growth and which:

- a. builds on its location through improvements to road and rail connections and other public transport provision;
- b. promotes transport choice through improvements to public transport services, the protection and improvement of public rights of way and promotion of walking and cycling networks to provide a genuine alternative to the car and facilitate changes in travel habits; and
- c. promotes and improves safety, security and opportunities for healthy lifestyle choices.

This will be achieved through the identification and promotion of opportunities to deliver improvements in road and rail connections, expansion of Purbeck's cycle and pedestrian routes, enhancing the connectivity between various modes of transport, and supporting the provision of local services and facilities that reduce the need to travel, including, wherever possible, reducing reliance on the car.

Proposals for development will be required to support the Council's priorities for transport outlined above and will be permitted where they:

- d. are located in the most accessible location and ideally reduce the need to travel;
- e. maximise the use of alternative and sustainable forms of travel;
- f. are supported by a detailed transport assessment and a travel plan where it is likely the proposal would result in significant transport implications;

- g. provide appropriate access to local services and facilities by foot, cycle and public transport, and safe and convenient connections to existing routes and public rights of way;
- h. do not compromise highway safety(including access for emergency vehicles), and/or contribute towards new/improved access to the highway and improvement of the local highway;
- i. provide for adequate parking levels across Purbeck;
- j. where appropriate make provision in agreement with the Council and Highway Authority, for new electric vehicle charging points; and
- k. provide the infrastructure required to achieve links between homes and the high-speed electronic communications network. Where there is no provision of high speed electronic communications infrastructure locally and/or provision on unallocated sites would impact significantly on viability of the development, the Council expects applicants to submit evidence to demonstrate this. The applicant may be expected to fund the independent verification of a submitted viability assessment by a person appointed by the Council.

Local vehicle parking provision

Local planning policies in neighbourhood plans relating to the provision of vehicle parking should support the general principles around delivering adequate parking in accordance with this policy and be consistent with national planning policy. Where justified with robust local evidence, local policies in made neighbourhood plans may specify distinct local requirements for vehicle parking.

Proposed supplementary Main Modification (SMM) 72: Chapter 6, Infrastructure, Paragraph 249.

Submission draft text:

249 The Council is developing a Green Infrastructure Strategy. Once in place this strategy will outline how and where green infrastructure across the District can be enhanced to deliver benefits for residents, wildlife and the environment. The strategy will co-ordinate existing schemes and plans addressing specific green infrastructure related issues in Purbeck. Examples include recreational pressures on the areas of protected heathlands and the excessive concentration of nitrogen in Poole Harbour. It will seek to promote alternatives to manage and mitigate these issues.

Justification for proposed supplementary Main Modification:

- To ensure that the local plan is effective. The Main Modification clarifies the relationship between Policy I3 and non-strategic policies in neighbourhood development plans relating to local green space.
- To ensure that the local plan is effective. The proposed Main Modification includes an updated reference to the council area following local government re-organisation in Dorset in April 2019.
- This SMM supersedes MM72 presented as a proposed Main Modification.

Amended text:

249 The Council is developing a Green Infrastructure Strategy. Once in place this strategy will outline how and where green infrastructure across the plan area can be enhanced to deliver benefits for residents, wildlife and the environment. The strategy will co-ordinate existing schemes and plans addressing specific green infrastructure related issues in Purbeck. Examples include recreational pressures on the areas of protected heathlands and the excessive concentration of nutrients in Poole Harbour. It will seek to promote alternatives to manage and mitigate these issues. Local planning policies in neighbourhood plans relating to green infrastructure should support the general principles outlined in Policy I3 and national planning policy. Local Green Spaces in neighbourhood plans may positively contribute toward the objectives in the Council's emerging Green Infrastructure Strategy where justified with robust local evidence.

Proposed supplementary Main Modification (SMM) 76: Chapter 6, Infrastructure, paragraphs 256 and 257

Submission draft text:

- The Council is aware of a proposal for the siting of a holiday park at the junction of the A35 and B3075 roads which, by way of compensatory mitigation measures, offers the potential to meet the identified need for a strategic SANG in this part of the District. The proposal is at an early stage and is in the green belt. The Council's green belt review concludes that the provision of a strategic SANG would provide the exceptional circumstances required to amend the green belt boundary for the adjacent siting of a holiday park. The Council will need to be satisfied that the proposal;
 - a. has the potential to make positive and beneficial use of the green belt;
 - b. increases access to the countryside for informal recreation in a location that provides an alternative to valuable heathland habitat nearby;
 - c. enhances biodiversity within the proposed holiday park; and,
 - d. provides sufficient heathland mitigation both for the holiday park and small scale residential development in the area.
- 257 Any future holiday park and/or SANG project would require agreement on delivery of the proposals, including management plans, to be agreed with both Natural England and the Council.

Justification for Further Proposed Main Modification:

- To ensure that the local plan is effective. The SMM clarifies the council's support for delivery of a strategic SANG at Morden independently of a holiday park or alongside enabling development (subject to an assessment against national planning policy).
- This SMM supersedes MM76 and FMM76 previously presented as a proposed Main Modification and further proposed Main Modification.

Amended text:

256 The Council supports delivery of a strategic SANG in this part of the Purbeck area as identified on the local plan policies map. The Council is satisfied that a strategic SANG in this location would maintain the openness of the green belt and the purposes of including land within it and therefore is likely of itself to be an appropriate form of development in the green belt. A strategic SANG would also serve to enhance the green belt's beneficial use through increasing access and by encouraging recreation. Green belt boundaries would not need to be altered to support delivery of the strategic SANG, which could be delivered independently or potentially alongside enabling development (subject to the Council being satisfied that there were 'very special circumstances' if the enabling development was assessed as being inappropriate development in the green belt). The Council may also consider use of its compulsory purchase powers to ensure that the strategic SANG is delivered within the Plan period. However, taking account of the potential lead in times involved in pursuing the available options to deliver the strategic SANG, the Council has also identified deliverable heathland infrastructure projects which can mitigate the impacts of residential development in the shorter term and up to the date when it forecasts the adoption of the Dorset Council Local Plan. The Council will also explore the opportunities to develop and deliver other suitable strategic heathland infrastructure projects where necessary.

Proposed supplementary Main Modification (SMM) 77: Chapter 6, Infrastructure, Policy I5

Submission draft policy:

Policy I5: Morden Park strategic suitable alternative natural green space (SANG) and holiday park

The area shown on the policies map will be developed as a strategic SANG and holiday park subject to agreement between the applicant, the Council and Natural England.

Justification for Further Proposed Main Modification:

- To ensure that the local plan is effective. The supplementary Main Modification clarifies those circumstances under which a SANG and holiday park may come forward (either by itself or where necessary and justified alongside enabling development).
- This SMM supersedes MM77 and FMM77 presented as a proposed Main Modification and further proposed Main Modification.

Amended policy:

Policy I5: Morden Park strategic suitable alternative natural green space (SANG)

The area shown on the policies map will be developed as a strategic SANG subject to agreement between the landowner, the Council and Natural England. In the event that such an agreement cannot be reached, the Council will either take necessary steps to secure its delivery or secure alternative options for mitigation.

The SANG will need to be designed and managed following criteria to be agreed with Dorset Council and Natural England. The key design features include:

- a. stock proof fencing to enable free running dogs;
- b. new woodland planting;
- c. dog access to the stream;

- d. footpath routes;
- e. visitor management and monitoring;
- f. hardening up of boundaries to divert the public from heathland;
- g. possible grazing compartments; and
- h. new car park to intercept users which may be up to 30 spaces over time.

This list is not exhaustive. Provision will also be required to manage and maintain the SANG in perpetuity.

Proposed supplementary Main Modification (SMM) 87: Chapter 6, Infrastructure, paragraphs 263 to 265

Submission draft text:

- 263 The PLCG has undertaken a review of healthcare provision, called 'Making Purbeck Fit for the Future'. The project looked at how people in Purbeck can get the best possible health and social care in future. The Purbeck Healthcare Review and the subsequent Clinical Services Review instigated by Dorset CCG, concluded that the NHS should retain the Swanage community hospital, close the beds in Wareham community hospital, and develop a Wareham health hub providing integrated social care and health services, including GP surgery and ambulance station.
- 264 Dorset County Council's Building the Right Assets an Adult Social Care Accommodation Needs Assessment 2018-2028 identifies the District's needs for adult social care accommodation; respite accommodation, residential and nursing care and key worker housing. Many of these requirements will be delivered as part of the Community Health Hub in Wareham, an associated care village, or developing additional capacity around existing Council owned sites. Currently Dorset County Council is considering using part of the Middle School site for temporary modular housing which can be moved when the health hub project is advanced further.
- 265 The NHS locality team is working closely with Dorset County Council Adult Social Care Team to maximise the use of their assets in Wareham to achieve integrated health and social care. The key sites are the former Middle School site on Worgret Road and NHS property on Streche Road hospital, GP surgery and ambulance station.

Justification for proposed Main Modification:

- To ensure that the local plan is sound, effective and accurate. The proposed modifications reflect local government reorganisation of Dorset councils in April 2019 and changes in priorities of potential partners in the health and social care hub.
- To ensure that the local plan is effective. The proposed Main Modification includes an updated reference to the council area following local government re-organisation in Dorset in April 2019.

Amended text:

- 263 The GP Partnership at Streche Road in Wareham, supported by NHS Dorset CCG, is to develop a new GP Surgery on the former Middle School site, in partnership with the council, as part of a health, social care and housing hub.
- 264 The Council's Building the Right Assets an Adult Social Care Accommodation Needs Assessment 2018-2028 identifies Purbeck's needs for adult social care accommodation; respite accommodation, extra care housing, supported living, residential and nursing care and key worker housing. Many of these requirements will be delivered as part of a community health, social care and housing hub on the former middle school site in Wareham, or developing additional capacity around existing Council owned sites, e.g. Anglebury Court in Bonnet's Lane. Currently the Council is using part of the Middle School site for temporary modular housing which can be moved when the health hub project is advanced further.
- 265 The GP Partnership is working closely with the Council's Adult Social Care Team to maximise the use of their assets in Wareham to achieve integrated health and social care. The key site is the former Middle School site on Worgret Road.

Proposed supplementary Main Modification (SMM) 78: Chapter 6, Infrastructure, Policy I6

Submission draft policy:

Policy I6: Wareham integrated health and social care

The former Middle School at Worgret Road, Wareham as identified on the policies map will be developed to enable the relocation of existing health care facilities from Streche Road, Wareham and provide an integrated health and social care hub.

Justification for proposed Main Modification:

- To ensure that the local plan is legally compliant. The proposed Main Modification defines the need for robust screening of likely significant effects and that appropriate mitigation is secured to avoid adverse effects on habitat sites.
- This SMM supersedes MM78 previously presented as a proposed Main Modification.

Amended policy:

Policy I6: Wareham integrated health, social care and housing

The former Middle School at Worgret Road, Wareham as identified on the policies map will be developed to provide integrated health, and social care and housing. The impact of proposed development on the national site network (including European sites), alone or in combination with other existing and proposed development, will be subject of appropriate assessment for likely significant effects under the Conservation of Habitats and Species Regulations (amended) (EU exit), 2019 and/or any equivalent relevant legislation and regulations. Where likely significant effects are identified by an appropriate assessment taking into account the lifetime of the development, the proposal will be required to demonstrate how the development will avoid or otherwise mitigate adverse impact on the integrity of the relevant site(s) in the national site network.

Proposed supplementary Main Modification (SMM) 81: Chapter 6, Infrastructure, Policy I7

Submission draft policy:

Policy I7: Community facilities and services

New community facilities and services will be encouraged to locate within a defined settlement boundary. Proposals outside of a settlement boundary should be able to satisfy the following criteria:

- a. the use cannot reasonably be met within a settlement, and the facility:
 - i. meets an identified local need;
 - ii. is located close to a settlement in an accessible location; and
 - iii. its impact on landscape, environment and local character is minimised

New development and provision of community facilities and services

New development should demonstrate that it can be adequately served by community facilities and services. Where shortfalls in the capacity of existing community facilities and services are identified, appropriate developer contributions will be sought to ensure adequate funding is available to accommodate the impacts of the development.

Where a development would generate its own pressures that would require the delivery of specific supporting community facilities and services, the Council will expect such facilities and services to be delivered on-site or close by. Alternatively, where an applicant can provide robust justification, the Council will, in the first instance, seek to secure off-site provision of the equivalent value of on-site provision and where this is demonstrated to be undeliverable, the payment of a commuted sum to the equivalent amount of on-site provision.

These requirements are set out in the sites policies and IDP.

Replacement facilities and services

Development (including change of use) that would replace an existing community facility/service with a new community facility or service will only be permitted if:

- b. the replacement is equivalent to, or an improvement on, what will be replaced;
- c. it replaces a facility(ies) or service(s) that has been proven to be no longer needed, suitable or viable; and
- d. it would provide an alternative community facility(ies) or service(s) that would support a demonstrable local need

Where the existing site is unsuitable for the current use and requires relocation, the new site must meet the criteria listed above for new facilities and services.

Safeguarding existing facilities and services

Development (including change of use) that would result in the loss of existing community facilities/services will only be permitted if:

- e. the applicant demonstrates that the current community facility/service has been sufficiently and realistically marketed without success for a continuous period of at least 9 months within the 12 month period prior to submitting the planning application; and
- f. the planning application is supported by a viability assessment, which shows that the current use is no longer viable. The applicant will be expected to fund the independent verification of the submitted viability assessment by a person appointed by the Council.

Justification for proposed Main Modification:

• Criterion omitted in error. The revised Community Facilities policy, including a clause about treating public services differently, was consulted on during the options consultation. A further amendment is proposed to encompass a wider range of circumstances.

- To ensure that the local plan is effective. The proposed Main Modification clarifies the evidence that it expects applicants to provide when assessing applications relating to public services and facilities provided or delivered by public bodies, private bodies and non-profit organisations.
- This SMM supersedes MM81 previously presented as a proposed Main Modification.

Amended policy:

Policy I7: Community facilities and services

New community facilities and services will be encouraged to locate within a defined settlement boundary. Proposals outside of a settlement boundary should be able to satisfy the following criteria:

- a. the use cannot reasonably be met within a settlement, and the facility:
 - i. meets an identified local need;
 - ii. where appropriate is located close to a settlement or in an accessible location; and
 - iii. its impact on landscape, environment and local character is minimised.

New development and provision of community facilities and services

New development should demonstrate that it can be adequately served by community facilities and services. Where shortfalls in the capacity of existing community facilities and services are identified, appropriate developer contributions will be sought to ensure adequate funding is available to accommodate the impacts of the development.

Where a development would generate its own pressures that would require the delivery of specific supporting community facilities and services, the Council will expect such facilities and services to be delivered on-site or close by. Alternatively, where an applicant can provide robust justification, the Council will, in the first instance, seek to secure off-site provision of the equivalent value of on-site provision and where this is demonstrated to be undeliverable, the payment of a commuted sum to the equivalent amount of on-site provision.

These requirements are set out in the sites policies and IDP.

Replacement facilities and services

Development (including change of use) that would replace an existing community facility/services, that are delivered by private sector organisations, individuals or companies for profit, with a new community facility or service will only be permitted if:

- b. the replacement is equivalent to, or an improvement on, what will be replaced;
- c. it replaces a facility(ies) or service(s) that has been proven to be no longer needed, suitable or viable; and
- d. it would provide an alternative community facility(ies) or service(s) that would support a demonstrable local need.

Where the existing site is unsuitable for the current use and requires relocation, the new site must meet the criteria listed above for new facilities and services.

The impact of proposed development on the national site network (including European sites), alone or in combination with other plans and projects, will be screened for likely significant effects under the Conservation of Habitats and Species Regulations (amended) (EU exit), 2019 and/or any equivalent relevant legislation and regulations. Where development is found to have a probability or a risk of likely significant effects on the national site network (including European sites) either individually or in cumulative with existing or proposed development elsewhere, an appropriate assessment will be required. Applicants should provide the information required by the Council to undertake an appropriate assessment, together with full details of any mitigation measures considered to be needed to avoid or mitigate adverse impacts on the national site network with their planning application, and also demonstrate that mitigation can be delivered and maintained over the life time of development.

Safeguarding existing facilities and services

Development (including change of use) that would result in the loss of existing community facilities/services will only be permitted if:

e. the applicant demonstrates that the current community facility/service has been sufficiently and realistically marketed without

success for a continuous period of at least 9 months within the 12 month period prior to submitting the planning application; and

f. the planning application is supported by a viability assessment, which shows that the current use is no longer viable. The applicant will be expected to fund the independent verification of the submitted viability assessment by a person appointed by the Council.

Development (including change of use) that would result in the loss of existing facilities/services that are delivered by public bodies, or private bodies delivering public services, or non-profit organisations, will only be permitted where suitable evidence justifying the loss is submitted by the applicant.

Proposed supplementary Main Modification (SMM) 82: Chapter 7, Implementation delivery and monitoring, monitoring framework.

Submission draft text:

275 The monitoring framework sets out how the Council will monitor the Purbeck Local Plan policies.

Vision and objectives

Policy	Targets	Monitoring
		details
Policy V1: Spatial strategy for	This is an overarching policy. Targets set	n/a
sustainable communities	out in other detailed policies in the plan.	
Policy V2: Green belt	This is an overarching policy. Targets set	n/a
	out in other detailed policies in the plan.	

Environment

Policy	Targets	Monitoring details
		Use of Policy E1 in refusing planning
Landscape	designated and non-designated	applications to be monitored and
	landscapes.	trends reported in the authority
		monitoring report.
Policy E2: Historic	Conserve and enhance heritage	Use of Policy E2 in refusing planning
environment		applications to be monitored and trends reported in the authority monitoring report.

Policy E3:	Renewable energy development	Monitoring of planning applications
	proposals appropriately sited.	for renewable energy uses to be reported in the authority monitoring report.
	No planning applications approved contrary to the advice of Environment Agency on flooding grounds.	Planning applications to be monitored and reported in the authority monitoring report.
systems Policy E6: Coastal	approved contrary to the advice of Lead Local Flood Authority. No new homes developed in the coastal change management areas.	Planning applications to be monitored and reported in the authority monitoring report. Use of Policy E6 in refusing planning applications to be monitored and trends reported in the authority monitoring report.
Policy E7: Conservation of protected sites	No development allowed that leads to adverse impact on protected sites.	Use of Policy E7 in refusing planning applications to be monitored and trends reported in the authority monitoring report.
Policy E8: Dorset heathlands		Progress on delivery of mitigation reported annually in the CIL and Section 106 monitoring report. Access Monitoring and visitor data, along with any data on habitat conditions will be reported in the authority monitoring report.

Harbour	leads to adverse impact on Poole Harbour. Appropriate mitigation provided in line with nitrogen reduction in Poole Harbour SPD and emerging recreation in Poole Harbour SPD.	
Policy E10: Biodiversity and geodiversity	Conserve and enhance biodiversity and geodiversity.	Use of Policy E10 in refusing planning applications to be monitored and trends reported in the authority
Development next to	Development close to sewage treatment works only permitted where neighbour amenityimpacts	monitoring report. Use of Policy E11 in refusing planning applications to be monitored and trends reported in the authority monitoring report.
	in development.	Number of appeals allowed following refusal on design grounds to be monitored and trends reported in the authority monitoring report.

Housing

Policy	Targets	Monitoring details
Policy H1: Local housing requirement		Progress on housing delivery to be reported in the authority monitoring report.

Policy H2: The housing land supply	Deliver the following housing:	Progress on housing delivery to be reported in the authority
	470 homes at Wool;	monitoring report.
	490 homes at Moreton Station / Redbridge Pit;	
	150 homes at Lytchett Matravers;	
	90 homes at Upton;	
	150 homes through Swanage Local Plan:	
	300 homes through Wareham Neighbourhood Plan;	
	105 homes through Bere Regis Neighbourhood Plan; and	
	933 homes through small sites and windfall	
Policy H3: New housing development		Progress on delivery of mitigation reported annually in
requirements	infrastructure, affordable housing and mitigation.	the CIL and Section 106 monitoring report.

Policy H4: Moreton	Deliver 490 homes, a 65 bed care	
Station / Redbridge Pit	home and necessary infrastructure at Moreton Station / Redbridge Pit.	Progress on housing allocations to be reported in the
Policy H5: Wool	nama ana nacacean/ iniracimicimica ai	authority monitoring report. Progress on delivery of mitigation reported annually in
Policy H6: Lytchett Matravers	Deliver 150 homes and necessary infrastructure at Lytchett Matravers.	the CIL and Section 106 monitoring report.
Policy H7: Upton	Deliver 90 homes and necessary infrastructure at Upton.	monitoring report.
	the District.	Progress on delivery of housing numbers delivered in relation to the small sites policy to be reported in the authority monitoring report.
	•	Progress on housing delivery to be reported in the authority monitoring report.
the Building	developments have increased	Planning applications to be monitored and reported in the authority monitoring report.
Policy H11: Affordable housing	homes on sites of 10 or more	Progress on affordable housing delivery to be reported in the authority monitoring report.

	Deliver affordable homes in rural areas.	Progress on affordable housing delivery to be reported in the authority monitoring report.
workers homes in the	Deliver homes required to support appropriate economic growth in rural areas.	Monitoring of planning applications for rural workers homes to be reported in the authority monitoring report.
homes	All new homes in the AONB, small sites and rural exception sites used as principal residence.	Use of planning condition to secure principal residence in appropriate areas reported in the authority monitoring report.
the needs of gypsy,	Work with neighbouring councils to deliver joint DPD and approve applications for appropriate sites.	Progress on housing delivery to be reported in the authority monitoring report.

Economy

Policy	Targets	Monitoring details
Policy EE1: Employment	Maintain a supply of	Progress on strategic employment sites
		to be reported in the authority monitoring report.

Policy EE2: Planning for employment	employment land	Monitoring of planning applications involving the loss of land, floor space or premises on employment sites (B use classes) to be reported in the authority monitoring report.
Policy EE3: Vibrant town and local centres	Appropriate retail provision.	Monitoring of planning applications for retail uses to be reported in the authority monitoring report.
	High quality tourism accommodation.	Monitoring of planning applications for retail tourism accommodation be reported in the authority monitoring report.

Infrastructure

Policy	Targets	Monitoring details
contributions to deliver Purbeck's infrastructure	5	
accessibility and transport	broadband and sustainable transport options.	Progress on transport projects reported annually in the CIL and Section 106 monitoring report. Broadband delivery reported through the Dorset Superfast Broadband Project.
infrastructure, trees and	existing green infrastructure	Progress on the green infrastructure strategy to be reported in the authority monitoring report.

Policy I4: Recreation, sport and open space	Protect and improve recreation, sport and open space facilities.	Progress reported annually in the CIL and Section 106 monitoring report. Use of Policy I4 in refusing planning applications to be monitored and trends reported in the authority monitoring report.
Policy I5: Morden Park strategic SANG and holiday park	Provide a strategic SANG to assist in mitigating smaller housing development in the District.	Progress reported annually in the CIL and Section 106 monitoring report. SANG monitoring will be reported in the authority monitoring report.
Policy I6: Wareham integrated health and social care Policy I7: Community facilities and services	Relocate existing facilities and provide health and social care hub. Protect and improve community facilities and services.	Progress on the Wareham hub to be reported in the authority monitoring report. Progress reported annually in the CIL and Section 106 monitoring report. Use of Policy I7 in refusing planning applications to be monitored and trends reported in the authority monitoring report.
Policy IM1: Tools for delivery – the Purbeck Local Plan implementation strategy	Summary of approach to monitoring	n/a

Justification for proposed Main Modification:

- To ensure the local plan is effective. The proposed Main Modification is required to ensure consistency with other Proposed Main Modifications listed in this schedule.
- This SMM supersedes MM82 presented as a proposed Main Modification.

Amended text:

275 The monitoring framework sets out how the Council will monitor the Purbeck Local Plan policies.

Vision and objectives

Policy	Targets	Monitoring
		details
Policy V1: Spatial strategy for	This is an overarching policy. Targets set	n/a
sustainable communities	out in other detailed policies in the plan.	
Policy V2: Green belt	This is an overarching policy. Targets set	n/a
	out in other detailed policies in the plan.	

Environment

Policy	Targets	Monitoring details
		Use of Policy E1 in refusing planning applications to be monitored and trends reported in the authority monitoring report.
Policy E2: Historic environment	.	Use of Policy E2 in refusing planning applications to be monitored and trends reported in the authority monitoring report.

Policy E3:		Monitoring of planning applications
Renewable energy	proposals appropriately sited.	for renewable energy uses to be reported in the authority monitoring report.
-		Planning applications to be monitored
Assessing flood fisk	approved contrary to the advice of Environment Agency on flooding grounds.	and reported in the authority monitoring report.
	No planning applications	Planning applications to be monitored
9		and reported in the authority monitoring report.
change management	No new homes developed in the coastal change management areas.	Use of Policy E6 in refusing planning applications to be monitored and trends reported in the authority monitoring report.
Policy E7: Conservation of protected sites	No development allowed that leads to adverse impact on protected sites.	Number of applications refused because of a negative appropriate assessment will be monitored and reported in the authority monitoring report.

Policy E8: Dorset heathlands	No residential, tourist accommodation or equestrian related development within 400m of protected heathlands. Appropriate mitigation provided for development within 5km of protected heathlands.	Progress on delivery of mitigation projects will be reported in the Annual Infrastructure Statement. Access monitoring and visitor data, along with any data on species monitoring and habitat conditions published when available.
Policy E9: Poole Harbour	No development allowed that leads to adverse impact on Poole Harbour. Appropriate mitigation provided taking account of the most up to date evidence and council position alongside the nitrogen reduction in Poole Harbour SPD and recreation in Poole Harbour SPD.	Progress on delivery of mitigation projects will be reported in the Annual Infrastructure Statement. Any reports on habitat conditions or trends in protected species within the SPA/Ramsar will be published.
Policy E10: Biodiversity and geodiversity	Conserve and enhance biodiversity and geodiversity.	Use of Policy E10 in refusing planning applications to be monitored and trends reported in the authority monitoring report.

Development next to	treatment works only permitted where neighbour amenity impacts	Use of Policy E11 in refusing planning applications to be monitored and trends reported in the authority monitoring report.
Policy E12: Design	in development.	Number of appeals allowed following refusal on design grounds to be monitored and trends reported in the authority monitoring report.

Housing

Policy	Targets	Monitoring details
Policy H1: Local	Deliver 186 houses per year.	Progress on housing delivery
housing requirement		to be reported in the authority monitoring
		report.

Policy H2: The housing land supply	Deliver the following housing: around 470 homes (+65 extra care units) at Wool; around 490 homes (+65 extra care units) at Moreton Station / Redbridge Pit; around 150 homes at Lytchett Matravers; around 90 homes at Upton; around 91 homes through Swanage Local Plan; around 167 homes through Wareham Neighbourhood Plan; around 122 homes through Bere Regis Neighbourhood Plan; and around 782 homes through small sites, windfall and exceptions sites.	Progress on housing delivery to be reported in the authority monitoring report.

Policy H3: New housing development requirements	, , , , ,	Progress on delivery of infrastructure will be reported in the Annual Infrastructure Statement.
Policy H4: Moreton Station / Redbridge Pit	care units and necessary infrastructure at Moreton Station / Rodbridge Bit	Progress on housing allocations to be reported in the authority monitoring report. Progress on delivery of infrastructure will be reported in the Annual Infrastructure Statement.
Policy H5: Wool	Deliver 470 homes, a 65 extra care units and necessary infrastructure at Wool.	
Policy H6: Lytchett Matravers	Deliver 150 homes and necessary infrastructure at Lytchett Matravers.	
Policy H7: Upton	Deliver 90 homes and necessary infrastructure at Upton.	

Policy H8: Small sites next to existing settlements	Ensure spread of new housing across the Plan area.	Progress on delivery of housing numbers delivered in relation to the small sites policy to be reported in the authority monitoring report. Monitor the number and spatial distribution of homes permitted on small sites to ascertain whether the cumulative impacts of development are likely to have significant effects on the national site network (including European sites) that would require specific mitigation.
Policy H9: Housing mix	Housing developments to reflect the variety in sizes of market and affordable homes	Progress on housing delivery to be reported in the authority monitoring report.
	recommended by the 2015 SHMA, the latest 2018 SHMA update or other recent evidence.	
Policy H10:	Ensure percentage of	Planning applications to be
Adaptable and	homes on developments have increased	monitored and reported in the authority monitoring report.
accessible	accessibility.	
homes.		

Policy H11: Affordable housing	affordable homes on	Progress on affordable housing delivery to be reported in the authority monitoring report.
Policy H12: Rural exception sites	Deliver affordable homes in rural areas.	Progress on affordable housing delivery to be reported in the authority monitoring report.
	growth in rural areas.	Monitoring of planning applications for rural workers homes to be reported in the authority monitoring report.
homes		Use of planning condition to secure principal residence in appropriate areas reported in the authority monitoring report.

Policy H15: Meeting the needs of gypsy, traveller and travelling showpeople. Approve applications for appropriate sites and work on development strategy for meeting needs in the Dorset Council Local Plan.	Progress on housing delivery to be reported in the authority monitoring report.
--	---

Economy

Policy	Targets	Monitoring details
PolicyEE1: Employment land supply	Maintain a supply of employment land and delivery of allocated sites.	Progress on strategic employment sites to be reported in the authority monitoring report.
Policy EE2: Planning for employment	Protect safeguarded employment land	Monitoring of planning applications involving the loss of land, floor space or premises on employment sites (B use classes) to be reported in the authority monitoring report.
Policy EE3: Vibrant town and local centres	Support appropriate retail provision.	Monitoring of planning applications for retail uses to be reported in the authority monitoring report.
Policy EE4: Supporting vibrant and attractive tourism	Support high quality tourism accommodation.	Monitoring of planning applications for retail tourism accommodation be reported in the authority monitoring report.

Infrastructure

Policy	Targets	Monitoring details
Purbeck's infrastructure	contributions in relation to: affordable housing; heathland mitigation; nutrient mitigation; local transport; health; open space; and education.	Progress will be reported in the Annual Infrastructure Statement. Progress will be reported in the Annual
accessibility and transport	broadband and sustainable transport options.	Infrastructure Statement. Broadband delivery reported through the Dorset Superfast Broadband Project.
infrastructure, trees and	existing green infrastructure	Progress on the green infrastructure strategy to be reported in the authority monitoring report.
Policy I4: Recreation, sport and open space	recreation, sport and open space facilities.	Progress will be reported in the Annual Infrastructure Statement. Use of Policy I4 in refusing planning applications to be monitored and trends reported in the authority. Monitoring report.

Policy I5: Morden Park strategic SANG	Provide a strategic SANG to assist in mitigating smaller housing development in the Plan area.	Progress will be reported in the Annual Infrastructure Statement. Delivery of SANG, including progress and actions taken to facilitate bringing it forward, together with the availability of alternative mitigation capacity for small housing development in the Plan area will be reported in the authority monitoring report.
Policy I6: Wareham integrated health, social care and housing	Provide health and social care hub, and housing.	Progress on the Wareham hub to be reported in the authority monitoring report.
Policy I7: Community facilities and services	Protect and improve community facilities and services.	Progress will be reported in the Annual Infrastructure Statement. Use of Policy I7 in refusing planning applications to be monitored and trends reported in the authority. Monitoring report.
Policy IM1: Tools for delivery – the Purbeck Local Plan implementation strategy.	Summary of approach to Monitoring.	n/a

Proposed supplementary Main Modification (SMM) 84: Insert Appendix 1

Justification for proposed Main Modification:

- To ensure the local plan is effective. The proposed Main Modification is required to support proper interpretation of policies in the local plan.
- This SMM supersedes MM84 previously presented as a proposed Main Modification.

Amended text:

Appendix 1: Other documents referred to in the Purbeck Local Plan

Conservation area appraisals (Referred to at: paragraph 57 in respect to Policy E2: Historic environment);

Dorset AONB Landscape Character Assessment (2008) (Referred to at: paragraph 53 in respect to Policy E1: Landscape);

Dorset Area of Outstanding Natural Beauty (AONB) Management Plan (2014 – 2019) (Referred to at: paragraph 53 in respect to Policy E1: Landscape);

Dorset Biodiversity Strategy (2003) (Referred to at: paragraph 97 in respect to Policy E10: Biodiversity and geodiversity);

Dorset Landscape Change Strategy (2010) (Referred to at: paragraph 69 in respect to Policy E3: Renewable energy);

Dorset Rural Roads Protocol (2008) (Referred to at: paragraph 245 in respect to Policy I2: Improving accessibility and transport);

Coastal Car Park Design Guide (Referred to at: paragraph 245 in respect to Policy I2: Improving accessibility and transport);

Eastern Dorset 2015 Strategic Housing Market Assessment (Referred to at: paragraphs 108, 152, 154, 163 and 164 in respect to Policy H1: Local housing requirement and Policy H9: Housing mix);

Fields in Trust Guidance for Outdoor Sport and Play Beyond the Six Acre Standard England (2015) (Relating to the interpretation of a requirement in: Policy H3: New housing development requirements);

Historic Environment Records (Referred to at: paragraph 57 in respect to Policy E2: Historic environment);

Landscape Sensitivity to Wind and Solar Energy Development in Purbeck District (2014) (Referred to at: paragraph 69 in respect to Policy E3: Renewable energy);

Manual for Streets 2 (2011) (Referred to at: paragraph 245 in respect to Policy E12: Design and Policy I2: Improving accessibility and transport);

Nitrogen Reduction in Poole Harbour, Supplementary Planning Document (2017) (Relating to the assessment of the impacts of development on Poole Harbour as required by: Policy E9: Poole Harbour, Policy H3: New housing development requirements, Policy H8: Small sites next to existing settlements and H12: Rural Exception Sites);

Non-Residential Parking Guidance (Referred to at: paragraph 245 in respect to Policy E12: Design and Policy I2: Improving accessibility and transport);

Poole and Christchurch Bays Shoreline Management Plan Review (2011) (Referred to at: paragraphs 76 to 78 in respect to Policy E6: Coastal change management areas (CCMAs));

Purbeck District Council, Swanage Level 2 Strategic Flood Risk Assessment (2016) (Referred to at: paragraphs 70 to 72 in respect to Policy E4: Assessing flood risk);

Purbeck District Design Guide, Supplementary Planning Document (2014) (Referred to at: paragraph 104 in respect to Policy E12: Design);

Purbeck Local Plan Review, Strategic Flood Risk Assessment (SFRA) Level 1, (2018) (Referred to at: paragraphs 70 to 72 in respect to Policy E4: Assessing flood risk);

Residential Car Parking Provision, Local Guidance for Dorset (2011) (Referred to at: paragraph 104 in respect to Policy E12: Design and Policy I2: Improving accessibility and transport);

SHMA Update for Purbeck, Purbeck District Council (2018) (Referred to at: paragraphs 109, 110, 112, 163 in respect to Policy H1: Local housing requirement);

South Devon and Dorset Shoreline Management Plan Review (2011) (Referred to at: paragraphs 76 to 78 in respect to Policy E6: Coastal change management areas (CCMAs));

The Dorset Heathlands Planning Framework 2020 – 2025, Supplementary Planning Document, (April 2020) (Relating to the assessment of the impacts of development on Dorset Heathlands as required by: Policy E8: Dorset heathlands, Policy H3: New housing development requirements, Policy H8: Small sites next to existing settlement and H12: Rural exception sites);

The Poole Harbour Recreation 2019-2024, Supplementary Planning Document (April 2020)(Relating to the assessment of the impacts of development on Poole Harbour as required by: Policy E9: Poole Harbour, Policy H3: New housing development requirements, H8: Small sites next to existing settlements and H12: Rural exceptions sites);

Townscape character appraisals (Supplementary Planning Documents) for: Bere Regis, Bovington, Corfe Castle, Lytchett Matravers, Swanage, Upton, Wareham North, Wareham and Wool. (Referred to at: paragraph 104 in respect to Policy E12: Design).

Active Dorset: Sport and Leisure Facilities Needs Assessment: Purbeck District Council (2017) (Referred to at: paragraph 253 in respect to Policy I4: Recreation, sport and open space);

Dorset Joint Health and Wellbeing Strategy 2016 – 2019 (2016) (Referred to at: paragraph 259 in respect to Policy I6: Wareham integrated health and social care);

Building the Right Assets, An Adult Social Care Accommodation Needs Assessment 2018 to 2028 (Referred to at: paragraph 264 in respect to Policy I6: Wareham integrated health and social care);

Settlement Strategy Update (2017) (Referred to at: paragraph 267 in respect to Policy I7: Community facilities and services).

Proposed supplementary Main Modification (SMM) 85: Insert Appendix 2

Justification for proposed Main Modification:

- To ensure the local plan is consistent with national policy. The proposed Main Modification reflects paragraph 68 a) of the National Planning Policy Framework which states that local plans should 'identify, through the development plan and brownfield registers, land to accommodate at least 10% of their housing requirement on sites no larger than one hectare'. Appendix 2 identifies these sites. The forecast yields of homes from the sources of supply listed in Appendix 2 reflect the latest information in the council's five-year housing land supply report (SMMCD4) which is accessible from the council's website.
- The change is needed to ensure consistency with made neighbourhood plans since submission of the Plan.
- This SMM supersedes MM85 previously presented as a proposed Main Modification.

Amended text:

Appendix 2 – small and medium sized sites

Potentially suitable small sites (Policy H8).

Site	SHLAA Reference	Council Estimated Capacity
West Lane Stoborough Fields, Stoborough (approximately 0.5 ha) (estimated yields updated to take account of planning applications)	SHLAA/0001	15
West Lane, Stoborough (approximately 0.63 ha) (estimated yields updated to take account of planning applications)	SHLAA/0002	15
Site opposite depot, East Chaldon (approximately 0.17 ha)	SHLAA/0013	4
Prospect Farm, Swanage (approximately 1 ha)	SHLAA/0055	29
Opposite Wilton Cottage, West Lulworth (approximately 0.67 ha)	SHLAA/0066	4
Adjacent to the Hall, Church Road, West Lulworth (approximately 0.35 ha)	SHLAA/0067	4

Site	SHLAA Reference	Council Estimated Capacity
Adjacent to Thornicks House, Winfrith Newburgh (approximately 0.841 ha)	SHLAA/0070	9
Draytons Dairy, School Lane, Winfrith Newburgh (approximately 0.5 ha)	SHLAA/0072	7
Rear 1 and 2 High Street, Winfrith Newburgh (approximately 0.43 ha)	SHLAA/0076	8
Maple Lodge, Moreton Station (approximately 0.76 ha)	SHLAA/0096	15
Opposite Brook House, Water Lane, Winfrith Newburgh (approximately 0.29 ha)	SHLAA/0118	7
Land adjacent to 1 Church Road, West Lulworth (approximately 0.31 ha)	SHLAA/0113	4
Adjacent to the Bungalow, Chydyok Road, East Chaldon (approximately 0.25ha)	SHLAA/0114	4
Opposite Draytons Dairy, School Lane, Winfrith Newburgh (approximately 0.12 ha)	SHLAA/0117	3
Opposite Garage, East Lulworth (approximately 0.14 ha)	SHLAA/0120	3
Pug Pit, Wool (approximately 0.76 ha) (included in list following submission of planning application. SHLAA reference is the land availability assessment undertaken for the Dorset Council Local Plan)	LA/WOOL/009	8
		Total : 139

Small and medium sized housing sites allocated for development in made Bere Regis Neighbourhood Plan and made Wareham Neighbourhood Plan

Made Bere Regis Neighbourhood Plan		
Site location	Policy	Council
	Reference	Estimated
		capacity
Bere Regis, Former School Site (approximately 0.7 ha)	Policy BR7:	23
	Residential	
	Development	
Bere Regis, North Street (approximately 0.6 ha)	Policy BR7:	12
	Residential	
	Development	
Bere Regis, Tower Hill (approximately 0.1 ha)	Policy BR7:	3
	Residential	
	Development	
Bere Regis, White Lovington (approximately 1 ha)	Policy BR7:	17
	Residential	
	Development	
		Total:55

Made Wareham Neighbourhood Plan		
Site location	Reference (policy references are taken from the emerging Wareham Neighbourhood Plan and may be subject to change)	Council Estimated capacity
Wareham, Johns Road (approximately 0.28ha)	(Policy H6)	15
Wareham, Former Gasworks and Autopoints Sits (approximately 0.41 ha)	(Policy H7)	20
Wareham, Anglebury Court, Bonnets Lane (approximately 0.56ha)	(Policy GS3)	42
		Total:77

Small and medium sized sites with planning permission (at 31st March 2022)

		Commitment
Site location	Planning reference	on site
Store to r/o 18 & 20 South Street, Trinity Lane, Wareham	6/2020/0312	1
35 Sherford Close, Wareham, BH20 4JL	6/2020/0486	1
Sandford General Stores, Sandford Road, Sandford,		2
Wareham, BH20 7AF	PDR/2020/0001	2
Land rear of 9 & 9A Daniel Drive, Wareham, BH20 4RU		1
	6/2020/0417	
West Mill Farm, Wareham Common, Wareham, BH20 6AA	6/2018/0084	1
4 St Michaels Road, Wareham, BH20 4QU	6/2020/0613	2

		Commitment
Site location	Planning reference	on site
44 Bestwall Road, Wareham, BH20 4JA	6/2021/0108	1
12 Daniel Drive, Wareham, BH20 4RU	6/2020/0309	1
15B South Street Wareham BH20 4LR	P/FUL/2021/04060	1
132 Northmoor Way, Wareham	6/2019/0397	1
15C Commercial Road, Swanage, BH19 1DF	6/2018/0076	1
Flat 3 & 4 135 High Street Swanage BH19 2NB	6/2020/0257	-1
Land to the west of York Cottage, Russell Avenue,		
Swanage, BH19 2ED	6/2019/0625	1
4 Russell Avenue, Swanage, BH19 2EB	6/2019/0045	1
27 Station Road, Swanage, BH19 1AD	6/2019/0366	1
10 The Parade Swanage BH19 1DA	6/2019/0609	2
3 De Moulham Road, Swanage, BH19 1NP	6/2019/0648	4
Swanage Police Station, Argyle Road, Swanage, BH19 1HZ	6/2020/0226	6
Land adjacent to 41 Jubilee Road, Swanage, BH19 2SE	6/2020/0430	1
Land at Priests Road, Swanage, BH19 2RL	6/2020/0154	3
Rear Of 31, Station Road, Swanage, BH19 1AD	6/2021/0270	1
48 Victoria Avenue, Swanage, BH19 1AP	6/2020/0585	5
39 De Moulham Road, Swanage, BH19 1NU	6/2021/0183	1
	P/FUL/2021/04767	
3 Park Road Swanage BH19 2AA	1/100/2021/04/07	1
	6/2021/0184	
Seabank Lodge, 4 Ulwell Road, Swanage, BH19 1LH	0/2021/0104	2
The Chatsworth Centre, 33-41 Ulwell Road, Swanage,	P/FUL/2022/01256	5
BH19 1LG		5
	P/FUL/2022/03484	6
35-41 Ulwell Road Swanage (old outdoor learning centre)		-

Site location	Planning reference	Commitment on site
Purbeck Heights, Priests Way, Herston, Swanage, BH19 2RS	6/2020/0240	8
6 Llewellin Close, Upton	6/2020/0169	4
Park Farm Cottage, Poole Road, UPTON BH16 5LW	6/2017/0323	-1
20 Heights Approach, Upton, BH16 5QZ	6/2019/0407	1
Land rear of 140 Dorchester Road Upton BH16 5NX	6/2020/0123	1
Yearlings Poultry Farm, Bere Regis, Wareham, BH20 7LS	PDA/2020/0004	4
73 West Street, Bere Regis, Wareham, BH20 7HL	6/2020/0334	1
12 King George V Road, Bovington BH20 6JQ	6/2019/0247	3
Old Dairy Cottage, Woolgarston Road, Corfe Castle, BH20 5JD	6/2019/0561	1
The Potting Shed, Glebe House, Bucknowle BH20 5NS	6/2019/0340	1
24 West Street, Corfe Castle, Wareham, BH20 5HD	6/2020/0141	2
Cotters Pound, 32 East Street, Corfe Castle, Wareham, BH20 5EQ	6/2019/0350	1
Land adj 8 Arundel Terrace, Langton matravers	6/2017/0343	1

Site location	Planning reference	Commitment on site
12 Capston Field, Langton Matravers, Swanage, BH19 3HP	6/2020/0353	1
The Old Malthouse, High Street, Langton Matravers BH19 3HB	6/2019/0604	3
Oak Ridge, Flowers Drove, Lytchett Matravers, BH16 6BX	6/2020/0204	1
164 Wareham Road, Lytchett Matravers, Poole, BH16 6DT	6/2020/0314	1
Land at New Park Farm, Dolmans Hill, Lytchett Matravers, BH16 6HP	6/2020/0292	1
Whytewood Lodge, Jennys Lane, Lytchett Matravers, BH16 6BP	6/2021/0352	2
Windy Ridge, Eldons Drove, Lytchett Matravers, Poole, BH16 6HH	6/2021/0038	1
The Cottage Foxhills Road Lytchett Matravers Poole BH16 6BD	P/FUL/2021/02612	1
Land Rear of 40 Wareham Road Lytchett Matravers Poole BH16 6DR	P/FUL/2021/02595	1
Whytewood Lodge Jennys Lane Lytchett Matravers BH16 6BP	6/2021/0352	2
Crack Lane, Langton Matravers, BH19 3EF	6/2021/0352	8
West Lulworth C of E Primary School, School Lane, West Lulworth, Wareham, BH20 5SA	6/2018/0653	3
Former cow shed, West Burton Farm, Winfrith Newburgh, Dorchester, DT2 8DD	6/2016/0333	1
Home Farm Dorchester Road Winfrith Newburgh DT2 8DD	6/2021/0377	1

Site location	Planning reference	Commitment on site
Bovington Shopping Centre, King George V Road, Bovington, BH20 6JQ	6/2019/0523	7
Bovington Shopping Centre, King George V Road, Bovington, BH20 6JQ	PDR/2020/0002	3
Garages off Knowle Hill, rear of 29-32 Knowle Hill, Wool, BH20 6DG	6/2020/0415	4
West Bungalow, Burton Road, Wool, Wareham, BH20 6EY	6/2021/0047	1
Highleaze Quarr Hill Wool BH20 6BY	P/FUL/2021/02593	1
Abbascombe Farm, Worth Matravers BH19 3LF	6/2018/0410	1
Land south of North Lease Farm, Knitson To Valley Road, Knitson, Corfe Castle, BH20 5JB	6/2020/0449	1
Cypress Cottage, Barnhill Road, Ridge, Wareham, BH20 5BG	6/2020/0504	1
4 The Old Playing Fields, Chydyok Road, East Chaldon, Dorchester, DT2 8DL	6/2020/0551	1
Throop House, Throop Hollow, Throop, Dorchester, DT2 7JD	6/2020/0467	1
Down Barn Main Road Through West Chaldon West Chaldon DT2 8NJ	P/FUL/2021/03630	1
Sawmill Off Glebe Lane Dorchester Moreton DT2 8RQ	P/FUL/2021/03294	1
Luckford Wood Camp Site, Holme Lane, East Stoke BH20 6AP	6/2019/0367	1

Site location	Planning reference	Commitment on site
Blackdown House Farm, The Hollow, Briantspuddle, DT2 7HX	6/2018/0037	3
Kemps Country House, East Stoke, Wareham, BH20 6AL	6/2019/0090	6
Land at East Stoke, Wareham, BH20 6AN	6/2020/0058	1
Morden Mill & Farmhouse, West Morden, Wareham, BH20 7DJ	6/2019/0664	2
	·	Total142

Consolidated schedule of proposed and further proposed Main Modifications

Proposed Main Modification (MM) 2: Chapter 1, Introduction, paragraph 7

Submission draft text:

7 The policies map shows the main policy designations, such as green belt, housing allocations, employment areas, environmental designations and assets, conservation areas and open spaces.

Justification for proposed Main Modification:

• To ensure that the local plan is effective. The proposed Main Modification is needed to ensure that policies in the local plan, as a whole, are interpreted consistently. The proposed Main Modification also clarifies the interrelationship between the plan and other documents referred to in its supporting text, and their material significance when taking decisions on planning applications.

Amended text:

- 7 The policies map shows the main policy designations, such as green belt, housing allocations, employment areas, environmental designations and assets, conservation areas and open spaces. The supporting text of a number of policies in the Purbeck Local Plan refer to other documents, these documents have been listed in an appendix to the local plan. When determining planning applications the Council will:
 - identify relevant development plan policies from the Purbeck Local Plan, Swanage Local Plan and relevant neighbourhood plans;
 - interpret these policies (through an objective consideration of the language used in the policy, read in its proper context); and
 - exercise its judgement where required to do so by the policy.

(insert after paragraph 7)

The documents referred to in the appendix do not form part of the development plan, but provide guidance to applicants and decision makers when exercising judgements required by development plan policies in this local plan. The list of documents is not exclusive or exhaustive. Other documents may be relevant to applicants and decision makers in the exercise of judgements required by policies in this local plan. As circumstances change, and documents are necessarily updated or replaced, applicants and the Council will need to re-evaluate their relevance. This evaluation will need to be carried out on a case by case basis.

Further Proposed Main Modification (FMM) 7: Chapter 2, Vision and Objectives, Policy V2

Submission draft policy:

Policy V2: Green belt

Green belt boundaries have been amended at Lytchett Matravers, Upton and Wareham to support sustainable development. The impact of removing land from the green belt should be offset with the creation of suitable alternative natural greenspace (SANG) at Lytchett Matravers and at Wareham.

The Council will protect the green belt, as designated on the policies map, to:

- a. prevent the spread of the Poole, Bournemouth and Christchurch conurbation;
- b. safeguard the countryside from encroachment;
- c. preserve the setting and special character of Wareham;
- d. prevent neighbouring settlements of Holton Heath, Lytchett Matravers, Lytchett Minster, Morden (East and West), Organford, Sandford, Upton and Wareham merging.

Justification for Further Proposed Main Modification:

- To ensure that the local plan is consistent with national planning policy. The Further Proposed Main Modification outlines requirements for delivery of SANGs (to act as compensatory improvements for release of land from the Green Belt).
- To ensure that the local plan is effective and consistent. The Further Proposed Main Modification limits unnecessary duplication between national and local planning policy (the deleted section in second part of the local plan policy is in practice a duplicate of national planning policy relating to the Green Belt at paragraph 138 of the NPPF) and ensures that the local plan is consistent with national planning policy.
- To ensure that the local plan is effective. The Further Proposed Main Modification ensures that the first part of the policy is clearly written and unambiguous.

Amended policy:

Policy V2: Green belt

Green belt boundaries have been amended at Lytchett Matravers and Upton to support sustainable development. The impact of removing land from the green belt must be offset with the creation of suitable alternative natural greenspace (SANG) at Lytchett Matravers.

The Council will work in partnership with landowners, Natural England and other relevant stakeholders to ensure that appropriate land is identified and delivered for SANG. It will also ensure that there are suitable arrangements for the management of the SANG, and that SANG will be available for use prior to completion of associated residential development.

Proposed Main Modification (MM) 9: Chapter 3, Environment, Policy E1

Submission draft policy:

Policy E1: Landscape

Development, other than major development (where the NPPF provides guidance), will be permitted in the Area of Outstanding Natural Beauty (AONB) provided the proposals would conserve or enhance the natural beauty of the area and are appropriate in terms of:

- a. appearance, scale, height, layout;
- b. any other effects on the character, such as noise, light and traffic; and
- c. compliance with other policies in this Purbeck Local Plan.

The Council will also take account of the cumulative, and indirect, effects of development along with measures to avoid, reduce or compensate for any harmful impacts on the natural beauty of the AONB.

The Jurassic Coastline World Heritage Site is an important and iconic landscape feature recognised for its geological interest. Development within the designated World Heritage Site, or development which is likely to affect its setting, will only be permitted if it can be satisfactorily demonstrated that the 'outstanding universal value' of the coastline will be preserved.

Non-designated landscapes

The design of development should take account of:

- d. landform;
- e. the character of the existing landscape;
- f. the cumulative impacts with existing or planned development; and

g. existing trees and hedgerows.

Poorly designed development which harms landscape character and fails to take the opportunities to improve landscape character shall be refused.

Justification for proposed Main Modification:

- To ensure that the local plan is consistent with national planning policy. The proposed Main Modification is necessary to ensure that Policy E1 is consistent with national planning policy and guidance (paragraph172 of the National Planning Policy Framework), in particular the material weight which should be attached to conserving and enhancing landscape and scenic beauty of Areas of Outstanding Natural Beauty when taking decisions on planning applications.
- To ensure that the local plan is effective. The proposed Main Modification provides further direction for decision makers around assessing the impacts of development on visual character and quality of landscapes.
- To ensure that the local plan is consistent with national planning policy. The proposed Main Modification is necessary to ensure that the local plan is consistent with national planning policy and guidance around conserving and enhancing the historic environment (paragraph 184 of the National Planning Policy Framework). The council has sought to delete reference to World Heritage Sites (which national planning policy treats as designated heritage assets) in Policy E1: Landscape.

Amended policy:

Policy E1: Landscape

The Council attaches great weight to conserving and enhancing landscape and scenic beauty in the Area of Outstanding Natural Beauty (AONB). The scale and extent of any development within these designated areas will be limited. Development, other than major development (where the NPPF provides guidance), will only be permitted in the Dorset AONB where proposals would conserve and enhance the natural beauty of the area and would be appropriate in terms of:

- a. appearance, scale, height, layout, density;
- b. any other effects on landscape character and visual quality (such as noise, light and traffic); and

c. compliance with other policies in this Purbeck Local Plan.

The Council will also take account of the cumulative, and indirect, landscape and visual effects of development along with measures to avoid, reduce or compensate for any harmful impacts on the natural beauty of the AONB. Applicants for planning permission should submit appropriate supporting information, having regard to the scale and nature of proposed development, to enable the Council to assess the impacts of development on the visual quality and character of landscapes and seascapes in protected areas. Development that significantly adversely affects the character, or visual quality, of the local landscape or seascape, in protected areas will not be permitted.

Non-designated landscapes

The design of development should take account of:

- d. landform;
- e. the character of the existing landscape;
- f. the cumulative impacts with existing or planned development; and
- g. existing trees and hedgerows.

Poorly designed development, which significantly harms landscape character and visual quality, and fails to take the opportunities to improve landscape character and visual quality shall be refused unless adverse impacts can be suitably mitigated or compensated for.

Proposed Main Modification (MM) 10: Chapter 3, Environment, insert new paragraph between paragraphs 59 and 60

Submission draft text:

- 59 Historic England prepares a Heritage at Risk Register, which currently (2018) includes 53 entries within the District. These entries relate to buildings (3 entries), Swanage and Lytchett Minster Conservation Areas (2 entries), and archaeological remains (48 entries which are primarily scheduled monuments). The Council will encourage these assets to be rescued by taking opportunities to work with public, private and community partners to support this aim. The Council also supports the on-going conservation of the historic environment through the review of existing conservation areas.
- 60 Purbeck's historic environment contributes to the depth of character which gives Purbeck its unique sense of place. Heritage assets and their settings are irreplaceable. When considering applications, including planning applications and heritage related consents under the Planning (Listed Buildings and Conservation Areas) Act 1990, the Council will always begin its assessment from a presumption that the heritage asset should be conserved, while looking for opportunities to enhance a heritage asset's significance.

Justification for proposed Main Modification:

• To ensure that the local plan is consistent with national planning policy. The proposed Main Modification is necessary to ensure that the local plan is consistent with national planning policy and guidance (paragraph 184 of the National Planning Policy Framework). The council proposes to insert reference to World Heritage Sites in the supporting text relating to Policy E2, as national planning policy states that these sites should be treated as designated heritage assets.

Amended text:

59 Historic England prepares a Heritage at Risk Register, which currently (2018) includes 53 entries within the District. These entries relate to buildings (3 entries), Swanage and Lytchett Minster Conservation Areas (2 entries), and archaeological remains (48 entries which are primarily scheduled monuments). The Council will encourage these assets to be rescued by taking opportunities to work with public, private and community partners to support this aim. The Council also supports the on-going conservation of the historic environment through the review of existing conservation areas.

(insert after paragraph 59)

A large part of Purbeck's coastline, running between Studland Bay (in the east) and White Nothe (in the west), is designated as part of the East Devon and Dorset World Heritage Site (with the site extending further westwards beyond the Purbeck Local Plan area). The coastline was designated because of the almost continuous sequence of rock formations (spanning the Mesozoic Era) which have contributed to the study of earth sciences over the last 300 years.

60 Purbeck's historic environment contributes to the depth of character which gives Purbeck its unique sense of place. Heritage assets and their settings are irreplaceable. When considering applications, including planning applications and heritage related consents under the Planning (Listed Buildings and Conservation Areas) Act 1990, the Council will always begin its assessment from a presumption that the heritage asset should be conserved, while looking for opportunities to enhance a heritage asset's significance.

Proposed Main Modification (MM) 11: Chapter 3, Environment, Policy E2

Submission draft policy:

Policy E2: Historic environment

Great weight will be given to protecting, and where possible enhancing, Purbeck's designated heritage assets and their settings when assessing applications. Designated heritage assets include: listed buildings, conservation areas, historic parks and gardens; and scheduled monuments.

When assessing applications for proposals that are likely to affect (directly or indirectly) the significance of a designated or nondesignated heritage asset, the Council will take account of the heritage asset's significance, together with all of the following considerations:

- a. whether proposals have taken advantage of an opportunity to enhance all, or part, of a heritage asset's significance;
- b. the nature, scope, scale, appearance (including detailed design and materials) and character of proposals;
- c. indirect effects arising from proposals including noise, traffic and lighting;
- d. the benefits of any repairs to a heritage asset's significance and or bringing a vacant heritage asset back in to use;
- e. the contribution that a heritage asset makes to local character, distinctiveness and the economy;
- f. measures to avoid or minimise harm to the heritage asset's significance; and
- g. the viability of the heritage asset's current and proposed uses and the effects of securing an appropriate and viable use on the heritage asset's significance.

Applications affecting the significance of a heritage asset should be accompanied by sufficient information to allow for an understanding of the heritage asset's importance and the potential impact of proposals on its conservation. Where harm or loss to a heritage asset can be fully justified, and development would result in the partial or total loss of the heritage asset and / or its setting,

the applicant will be required to secure a programme of recording and analysis of that heritage asset.

Scheduled monuments and other designated heritage assets of national archaeological importance, or non-designated heritage assets of archaeological interest of equivalent importance, should be preserved in situ. Where harm to these heritage assets can be fully justified, and development would result in the partial or total loss of the heritage asset and/or its setting, the applicant will be required to secure a programme of recording and analysis of that heritage asset, and archaeological excavation where relevant, and ensure the publication of that record to an appropriate standard.

Justification for proposed Main Modification:

• To ensure that the local plan is consistent with national planning policy. The proposed Main Modification is necessary to ensure that the local plan is consistent with national planning policy and guidance. (Paragraph 184 of the National Planning Policy Framework). The council proposes to insert reference to World Heritage Sites into Policy E2, as national planning policy states that these sites should be treated as designated heritage assets.

Amended policy:

Policy E2: Historic environment

Great weight will be given to protecting, and where possible enhancing, Purbeck's designated heritage assets and their settings when assessing applications. Designated heritage assets include: listed buildings, conservation areas, historic parks and gardens, scheduled monuments and Jurassic Coast World Heritage Site.

When assessing applications for proposals that are likely to affect (directly or indirectly) the significance of a designated or nondesignated heritage asset, the Council will take account of the heritage asset's significance, together with all of the following considerations:

- a. whether proposals have taken advantage of an opportunity to enhance all, or part, of a heritage asset's significance;
- b. the nature, scope, scale, appearance (including detailed design and materials) and character of proposals;
- c. indirect effects arising from proposals including noise, traffic and lighting;

- d. the benefits of any repairs to a heritage asset's significance and or bringing a vacant heritage asset back in to use;
- e. the contribution that a heritage asset makes to local character, distinctiveness and the economy;
- f. measures to avoid or minimise harm to the heritage asset's significance; and
- g. the viability of the heritage asset's current and proposed uses and the effects of securing an appropriate and viable use on the heritage asset's significance.

Applications affecting the significance of a heritage asset should be accompanied by sufficient information to allow for an understanding of the heritage asset's importance and the potential impact of proposals on its conservation. Where harm or loss to a heritage asset can be fully justified, and development would result in the partial or total loss of the heritage asset and / or its setting, the applicant will be required to secure a programme of recording and analysis of that heritage asset.

Scheduled monuments and other designated heritage assets of national archaeological importance, or non-designated heritage assets of archaeological interest of equivalent importance, should be preserved in situ. Where harm to these heritage assets can be fully justified, and development would result in the partial or total loss of the heritage asset and/or its setting, the applicant will be required to secure a programme of recording and analysis of that heritage asset, and archaeological excavation where relevant, and ensure the publication of that record to an appropriate standard.

East Devon and Dorset World Heritage Site

The Jurassic Coastline World Heritage Site is an important and iconic landscape feature recognised for its geological interest. Development within the designated World Heritage Site, or development which is likely to affect its setting, will only be permitted if it can be satisfactorily demonstrated that the 'outstanding universal value' of the coastline will be protected. The Council will take account of the cumulative impacts of development when assessing its impact on the World Heritage Site.

Proposed Main Modification (MM) 12: Chapter 3, Environment, Policy E3

Submission draft policy:

Policy E3: Renewable energy

The Council encourages the use and supply of renewable and low carbon energy provided any adverse impacts can be satisfactorily addressed. Proposals for development which supplies renewable, or low carbon, energy will be permitted provided that:

- a. the technology is suitable for the location and the scale, siting, layout, design and colour of development would not cause significant harm to landscape character or visual amenity;
- b. development would not harmfully interfere with radar, telecommunications, air traffic, railways, or highway safety;
- c. development would not cause significant harm to the amenity of existing neighbours because of its scale, position, noise, vibration, overshadowing, flicker (associated with wind turbines), or other emissions;
- d. development would not have an adverse ecological impact on the integrity of protected sites unless there is no alternative solution and there are imperative reasons of overriding public interest;
- e. development would not harm the significance and setting of heritage assets;
- f. details of suitable mitigation measures and a site restoration plan are submitted as part of a planning application; and
- g. development can be safely accessed (both during construction and whilst operating).

Justification for proposed Main Modification:

• To ensure that the local plan is legally compliant and consistent with national planning policy. The proposed Main Modification is necessary to ensure that the terms of the policy are consistent with the Conservation of Habitats and Species (Amendment) (EU Exit) Regulations 2019 and national planning policy (paragraphs 174 to 177 of the National Planning Policy Framework).

Amended policy:

Policy E3: Renewable energy

The Council encourages the use and supply of renewable and low carbon energy provided any adverse impacts can be satisfactorily addressed. Proposals for development which supplies renewable, or low carbon, energy will be permitted provided that:

- a. the technology is suitable for the location and the scale, siting, layout, design and colour of development would not cause significant harm to landscape character or visual amenity;
- b. development would not harmfully interfere with radar, telecommunications, air traffic, railways, or highway safety;
- c. development would not cause significant harm to the amenity of existing neighbours because of its scale, position, noise, vibration, overshadowing, flicker (associated with wind turbines), or other emissions;
- d. development would not harm the significance and setting of heritage assets;
- e. details of suitable mitigation measures and a site restoration plan are submitted as part of a planning application; and
- f. development can be safely accessed (both during construction and whilst operating).

Proposed Main Modification (MM) 13: Chapter 3, Environment, Policy E5

Submission draft policy:

Policy E5: Sustainable drainage systems (SuDs)

The Council expects applicants to submit details of a SuDs with applications for:

- a. major development;
- b. development on land that is at risk from flooding (unless there is clear evidence that SuDs would be inappropriate); and
- c. development where surface water run-off from development is likely to increase the risks from flooding elsewhere (including sewer flooding caused by high groundwater levels).

Where needed, sustainable drainage systems should be designed taking account of:

- d. the character and nature of the proposed development;
- e. the characteristics (including risks from flooding, geology, water table and surface features of land) of the site and its surroundings;
- f. costs of the drainage system and arrangements for ongoing maintenance and operation over the lifetime of the development; and
- g. opportunities to reduce the causes and impacts of flooding on site or elsewhere.

There must be no surface water connections to foul sewer systems. Applicants must consider approaches to discharge surface water through SuDs in the following order of preference:

- i. into the ground;
- ii. to a surface water body;

- iii. to a surface water sewer, highway drain, or another drainage system; and
- iv. a combined sewer.

Sustainable drainage systems that are designed to discharge water into the ground or a surface water body, may not be appropriate on or close to:

- h. unstable land (including land close to the coast line within the 400 metre No-Water Discharge Consultation Zone as identified on the policies map);
- i. contaminated land; or
- j. land with a high water table.

Justification for proposed Main Modification:

 To ensure that the local plan is consistent with national planning policy. The proposed Main Modification reflects the National Planning Policy Framework (paragraph 175 d)), which encourages applicants to take opportunities to enhance biodiversity in and around developments through suitable design, especially in those cases where this can secure measurable net gains for biodiversity.

Amended policy:

Policy E5: Sustainable drainage systems (SuDs)

The Council expects applicants to submit details of a SuDs with applications for:

- a. major development;
- b. development on land that is at risk from flooding (unless there is clear evidence that SuDs would be inappropriate); and
- c. development where surface water run-off from development is likely to increase the risks from flooding elsewhere (including

sewer flooding caused by high groundwater levels).

Where needed, sustainable drainage systems should be designed taking account of:

- d. the character and nature of the proposed development;
- e. the characteristics (including risks from flooding, geology, water table and surface features of land) of the site and its surroundings;
- f. costs of the drainage system and arrangements for ongoing maintenance and operation over the lifetime of the development;
- g. opportunities to reduce the causes and impacts of flooding on site or elsewhere; and
- h. opportunities for maximising biodiversity benefit.

There must be no surface water connections to foul sewer systems. Applicants must consider approaches to discharge surface water through SuDs in the following order of preference:

- i. into the ground;
- ii. to a surface water body;
- iii. to a surface water sewer, highway drain, or another drainage system; and
- iv. a combined sewer.

Sustainable drainage systems that are designed to discharge water into the ground or a surface water body, may not be appropriate on or close to:

- i. unstable land (including land close to the coast line within the 400 metre No-Water Discharge Consultation Zone as identified on the policies map);
- j. contaminated land; or

k. land with a high water table.

Proposed Main Modification (MM) 17: Chapter 3, Environment, paragraph 89

Update and clarification around SMM86

This MM has been consolidated and incorporated within SMM86. SMM86 was prepared in response to the changes in the guidance provided by Natural England on the nutrient pollution issue in Poole Harbour. Their guidance clarified that nitrogen and phosphorus were both polluting the harbour. The scope of SMM86 is wider than MM17 as it relates to a broader issue. The changes outlined in MM17 have been taken forward into SMM86 which relates to paragraphs 86 to 91.

Submission draft text:

89 Recreational pressures can also have a harmful effect on Poole Harbour. More activity within the harbour and on the shoreline, through activities like boating and dog walking, can disturb protected birds. The Council is working with the Borough of Poole on the development of a Recreation in Poole Harbour SPD. This SPD will provide detailed guidance on potential mitigation for development and projects to mitigate potential harm to Poole Harbour.

Justification for proposed Main Modification:

• To ensure that the local plan is effective. The proposed Main Modification is needed to ensure that supporting text reflects adoption of the Poole Harbour Recreation 2019 – 2024 supplementary planning document by the council on the 1st April 2020.

Amended text:

89 Recreational pressures can also have a harmful effect on Poole Harbour. More activity within the harbour and on the shoreline, through activities like boating and dog walking, can disturb protected birds. The Council has adopted Poole Harbour Recreation 2019 – 2024 Supplementary Planning Document. This SPD provides detailed guidance on potential mitigation for development and projects to mitigate potential harm to Poole Harbour.

Proposed Main Modification (MM) 22: Chapter 3, Environment, paragraph 100 (insert text)

Submission draft text:

100 The restoration of former minerals sites will also contribute to improving biodiversity. The Dorset Local Geodiversity Action Plan (2005) aims to promote the conservation and enhancement of geology, provide guidance and increase the appreciation and understanding of the geological heritage of the area. Regionally Important Geological and Geomorphological Sites (RIGS) are selected according to their value for education, scientific study, historic significance or aesthetic qualities. Purbeck has 17 regional sites of geological importance, several focused along the Purbeck Ridge.

Justification for proposed Main Modification:

- To ensure that the local plan is clear and unambiguous. The proposed Main Modification provides clarity and context for Policy E10.
- To ensure that the local plan is effective. The proposed Main Modification clarifies the councils approach, and processes, for assessing the effects of development on biodiversity.

Amended text:

100 The restoration of former minerals sites will also contribute to improving biodiversity. The Dorset Local Geodiversity Action Plan (2005) aims to promote the conservation and enhancement of geology, provide guidance and increase the appreciation and understanding of the geological heritage of the area. Regionally Important Geological and Geomorphological Sites (RIGS) are selected according to their value for education, scientific study, historic significance or aesthetic qualities. Purbeck has 17 regional sites of geological importance, several focused along the Purbeck Ridge.

(insert after paragraph 100)

Dorset Council with the Local Nature Partnership has produced the Dorset Ecological Network and potential Ecological Network which are available online. Natural England advise that these constitute a firm basis for the delivery of the Nature Recovery Network locally. Sites of local importance such as SNCI and Local Nature Reserves etc form key parts of the ecological networks.

The Dorset Biodiversity Protocol and Dorset Biodiversity Compensation Framework provides guidance on the expected content of a biodiversity appraisal and requirements for compensation where there are protected or important species and habitat features on site or close by.

Proposed Main Modification (MM) 23: Chapter 3, Environment, Policy E10

Submission draft policy:

Policy E10: Biodiversity and geodiversity

Applications for development that affect biodiversity and geodiversity, and any sites containing priority species and habitats as well as those of local importance, including Sites of Nature Conservation Interest (SNCI), Local Nature Reserves (LNR), Ancient Woodland, and veteran trees will be permitted where they:

- a. ensure any features of nature conservation, biodiversity and geodiversity interest are protected to prevent or avoid any adverse impact and are appropriately managed;
- b. incorporate measures to reduce and / or mitigate disturbance of sensitive wildlife habitats throughout the lifetime of the development; and
- c. seek opportunities to enhance biodiversity and geodiversity through the restoration, improvement or creation of habitats and/or ecological networks.

Within the vicinity of areas that support nationally significant numbers of Annex 1 bird species (including nightjar and woodlark), the applicant will need to demonstrate to the Council's satisfaction that there is no significant adverse effect upon these species and their habitats.

Biodiversity appraisal

A biodiversity appraisal must be submitted where there are protected or important species and habitat features, as set out in the Dorset Biodiversity Protocol, within the site or close to it. The appraisal will need to demonstrate that the development will not result in any adverse impacts. The appraisal must involve consultation with the Council and, as appropriate, Natural England.

Justification for proposed Main Modification:

- To ensure consistency with national planning policy. The proposed Main Modification is needed to ensure consistency between the draft policy and paragraph 175 c) of the National Planning Policy Framework.
- To ensure that the local plan is legally compliant and effective. The proposed Main Modification deletes the reference to Supplementary Planning Documents or other standalone documents in the policy as this would give them status as part of the development plan without these documents being subject to the same statutory processes of preparation, consultation and examination (as specified in the Planning and Compulsory Purchase Act 2004 and Town and County Planning (Local Planning) (England) Regulations 2012.

Amended policy:

Policy E10: Biodiversity and geodiversity

Applications for development that affect biodiversity and geodiversity, and any sites containing priority species and habitats as well as those of local importance, including Sites of Nature Conservation Interest (SNCI) and Local Nature Reserves (LNR), will be permitted where they:

- a. ensure any features of nature conservation, biodiversity and geodiversity interest are protected to prevent or avoid any adverse impact and are appropriately managed;
- b. incorporate measures to reduce and / or mitigate disturbance of sensitive wildlife habitats throughout the lifetime of the development; and
- c. seek opportunities to enhance biodiversity and geodiversity through the restoration, improvement or creation of habitats and/or ecological networks.

In accordance with national policy development resulting in the loss or deterioration of Ancient Woodland, and veteran trees will be refused unless there are wholly exceptional circumstances and a compensation strategy exists.

Within the vicinity of areas that support nationally significant numbers of Annex 1 bird species (including nightjar and woodlark), the applicant will need to demonstrate to the Council's satisfaction that there is no significant adverse effect upon these species and their functionally linked habitats.

Biodiversity appraisal

A biodiversity appraisal must be submitted where there are protected or important species and habitat features, within the site or close to it. The appraisal will need to demonstrate that the development will not result in any adverse impacts. The appraisal must involve consultation with the Council and, as appropriate, Natural England.

Proposed Main Modification (MM) 34: Chapter 4, Housing, paragraph 125

Submission draft text:

125 The site falls inside the catchment areas for Frome Valley CE First School in Crossways, St Mary's CE Middle School Puddletown and The Thomas Hardye School Dorchester. The size and capacity of Frome Valley CE First School means that financial contributions are needed to fund extensions to the school. The level of contribution per home will be calculated by applying Policy I1.

Justification for proposed Main Modification:

• To ensure that the local plan is effective. The proposed Main Modification ensures consistency between Policy H4 and the supporting text.

Amended text:

125 The site falls inside the catchment areas for Frome Valley CE First School in Crossways, St Mary's CE Middle School Puddletown and The Thomas Hardye School Dorchester. The size and capacity of Frome Valley CE First School means that financial contributions are needed to fund extensions to the school. The level of contribution per home will be calculated by applying Policies H3 and I1.

Proposed Main Modification (MM) 36: Chapter 4, Housing, paragraphs 127, 128, 129, 130 and 131

Submission draft text:

127 The Council has identified four suitable sites for 470 homes around the western edges of Wool. The sites cover an area of around 36 hectares.

Land to the west of Chalk Pit Lane and Oakdene Road

128 The largest of the four sites (positioned to the west of Chalk Pit Lane and Oakdene Road) is currently used as agricultural land. Ground levels fall from the southern side of the site toward its north eastern corner. The northern, eastern and western edges of the site are enclosed by mature hedgerows. The Council considers that this site is suitable for up to 320 homes.

Land to the north east of Burton Cross Roundabout

129 Ground levels fall across the site from south to north. The site has an irregular shape which extends northward from Burton Cross Roundabout up to the railway line. The land is currently in use by a mix of uses that include agricultural pasture and a house / garden. The Council considers that this site is suitable for up to 90 homes.

Land to the north west of Burton Cross Roundabout

130 The site forms part of a larger agricultural field that extends to the west and north. Ground levels fall gently across the site from south to north. The southern side of the site faces onto the access into Dorset Innovation Park. The Council considers that this site is suitable for up to 30 homes.

Land to the north of the railway line

131 The site is currently used as an agricultural field situated between the northern side of the railway line and East Burton Road. The Council considers that this site is suitable for up to 30 homes.

Justification for proposed Main Modification:

- To ensure that the local plan is consistent with national planning policy and is effective. The proposed Main Modification reflects the National Planning Policy Framework, which encourages councils to make effective use of land in meeting the need for homes, including through efficient use of land with appropriate densities (paragraph 122). The proposed Main Modification will also ensure consistency with the spatial strategy for residential development in Policy V1.
- To ensure that the local plan is effective. The proposed Main Modification ensures consistency between supporting text and Policy H5.

Amended text:

127 The Council has identified four suitable sites for around 470 homes around the western edges of Wool. The sites cover an area of around 36 hectares.

Land to the west of Chalk Pit Lane and Oakdene Road

128 The largest of the four sites (positioned to the west of Chalk Pit Lane and Oakdene Road) is currently used as agricultural land. Ground levels fall from the southern side of the site toward its north eastern corner. The northern, eastern and western edges of the site are enclosed by mature hedgerows. The Council considers that this site is suitable for around 320 homes.

Land to the north east of Burton Cross Roundabout

129 Ground levels fall across the site from south to north. The site has an irregular shape which extends northward from Burton Cross Roundabout up to the railway line. The land is currently in use by a mix of uses that include agricultural pasture and a house / garden. The Council considers that this site is suitable for around 90 homes.

Land to the north west of Burton Cross Roundabout

130 The site forms part of a larger agricultural field that extends to the west and north. Ground levels fall gently across the site from south to north. The southern side of the site faces onto the access into Dorset Innovation Park. The Council considers that this site is suitable for around 30 homes.

Land to the north of the railway line

131 The site is currently used as an agricultural field situated between the northern side of the railway line and East Burton Road. The Council considers that this site is suitable for around 30 homes.

Proposed Main Modification (MM) 37: Chapter 4, Housing, changes to paragraph 133 and insert new paragraph after

Submission draft text:

133 The site falls inside the catchment areas for Wool CE VA Primary School and The Purbeck School. The size and capacity of these schools, means that financial contributions are needed for extensions to schools. The level of contribution per new home will be calculated by applying Policy I1.

Justification for proposed Main Modification:

- To ensure that the local plan is clear and unambiguous. The proposed Main Modification is needed to provide clarity around meeting Suitable Alternative Natural Green Space and biodiversity requirements.
- To ensure that the local plan is effective. The proposed Main Modification ensures consistency between Policy H3 and the supporting text.

Amended text:

133 The sites fall inside the catchment areas for Wool CE VA Primary School and The Purbeck School. The size and capacity of these schools, means that financial contributions are needed for extensions to schools. The level of contribution per new home will be calculated by applying Policies H3 and I1.

(insert after paragraph 133)

SANG Provision

The SANG provision at Wool as set out in the policy has added benefits. The SANG will be made up of 17 hectares of agricultural fields currently designated as Scheduled Ancient Monument and 15.7 hectares of Coombe Wood (of which Planted Ancient Woodland area is 12.2 hectares). The development of the proposed SANG presents a significant opportunity to implement management to enhance the biodiversity value of Coombe Wood, e.g. through the restoration of existing plantation coniferous woodland to native broadleaved woodland towards meeting Ancient Woodland criteria, and creation of a series of rides and glades

along proposed walking routes. It also secures the future management of the heritage assets within the Scheduled Ancient Monument whilst also protecting them from the damage otherwise arising from tillage.

Proposed Main Modification (MM) 39: Chapter 4, Housing, paragraphs 134

Submission draft text:

134 The Council has identified three suitable sites for up to 150 homes in total, which are all currently used for agriculture.

Justification for proposed Main Modification:

- To ensure that the local plan is consistent with national planning policy and is effective. The proposed Main Modification reflects the National Planning Policy Framework, which encourages councils to make effective use of land in meeting the need for homes, including through efficient use of land with appropriate densities (paragraph 122). The proposed Main Modification will also ensure consistency with the spatial strategy for residential development in Policy V1.
- To ensure that the local plan is effective. The proposed Main Modification ensures consistency between supporting text and Policy H6.

Amended text:

134 The Council has identified three suitable sites for around 150 homes in total, which are all currently used for agriculture.

Proposed Main Modification (MM) 44: Chapter 4, Housing, paragraph 152

Submission draft text:

152 The SHMA Update (2018) for Purbeck provides an understanding of the implications of demographic dynamics on need and demand for different sizes of homes. The housing market model looks at the types and sizes of accommodation occupied by different ages of residents and considers projected change in population to assess demand for different sizes of homes. A summary of the recommended mix of housing in Purbeck is outlined in the table below with further detail provided in the SHMA (2015 and 2018 Update).

	1-bedroom	2-bedrooms	3-bedrooms	4+ bedrooms
Market Housing	0-5%	30-35%	40-45%	20-25%
Private Rented	10-15%	35-40%	35-40%	10-15%
Affordable Home	15-20%	45-50%	25-30%	5-10%
Ownership				
Affordable Rented	20-25%	40-45%	25-30%	5-10%

Justification for proposed Main Modification:

• To ensure that the local plan is justified. The proposed Main Modification is needed to ensure consistency with the evidence presented in the Strategic Housing Market assessment.

Amended text:

152 The SHMA Update (2018) for Purbeck provides an understanding of the implications of demographic dynamics on need and demand for different sizes of homes. The housing market model looks at the types and sizes of accommodation occupied by different ages of residents and considers projected change in population to assess demand for different sizes of homes. A summary of the recommended mix of housing in Purbeck is outlined in the table below with further detail provided in the SHMA (2015 and 2018 Update).

	1-bedroom	2-bedrooms	3-bedrooms	4+ bedrooms
Market Housing	0-5%	30-35%	40-45%	20-25%
Affordable Home	15-20%	45-50%	25-30%	5-10%
Ownership				
Affordable Rented	20-25%	40-45%	25-30%	5-10%

Proposed Main Modification (MM) 50: Chapter 4, Housing, paragraph 176 and 177 (deletions)

Submission draft text:

- 176 The NPPF suggests that Councils consider allowing some market housing on rural exception sites to cross-subsidise the affordable housing and provide a financial incentive for landowners to bring sites forward. Given the purpose and objectives of rural exceptions sites, the Council expects that the majority of homes will need to be affordable. The Council commissioned a high level viability study to look into the proportion of market homes that would be needed to encourage development on rural exceptions sites which concludes that rural exception sites can be viably delivered where up to 30% are sold on the open market.
- 177 Where a developer considers that some market homes are needed to bring forward a rural exception site, the Council will use 30% as the starting point for any site specific negotiations. The Council will not permit applications for rural exception sites that fail to deliver proportions that significantly differ from the affordable housing policy.

Justification for proposed Main Modification:

• To ensure that the local plan is effective. The proposed Main Modification is needed to achieve consistency with proposed Main Modification to Policy H12 listed elsewhere in this schedule.

Amended text:

176 The NPPF suggests that Councils consider allowing some market housing on rural exception sites to cross-subsidise the affordable housing and provide a financial incentive for landowners to bring sites forward. Given the purpose and objectives of rural exceptions sites, the Council expects that the majority of homes will need to be affordable.

Proposed Main Modification (MM) 51: Chapter 4, Housing, paragraph 178 (deletion)

Submission draft text:

178 The NPPF provides policy for councils when assessing planning applications for entry-level exception sites. The policy includes direction on: the types of affordable housing permitted on entry-level exception sites, the position / scale / design of development, site size for entry-level exceptions sites and a prohibition on entry-level exception sites in National Parks / AONB / green belt.

Justification for proposed Main Modification:

 To ensure that the local plan is consistent with national planning policy and is effective. The proposed Main Modification clarifies that Policy H12 specifically relates to rural exception sites for affordable housing, in accordance with Chapter 5 of the National Planning Policy Framework, rather than entry level exception sites. The proposed Main Modification is suggested to ensure policy H12 is correctly interpreted.

Amended text:

(Paragraph 178 deleted)

Proposed Main Modification (MM) 55: Chapter 4, Housing, paragraph 185

Submission draft text:

185 The Council defines a principal residence as a property that is the occupier's only or main residence, where the residents spend the majority of their time when not working away from home. This includes tenants renting a property from a landlord.

Justification for proposed Main Modification:

• To ensure that the local plan is effective. The proposed Main Modification is necessary to clarify that military personnel would not be disadvantaged by the policy.

Amended text:

185 The Council defines a principal residence as a property that is the occupier's only or main residence, where the residents spend the majority of their time when not working away from home. This includes tenants renting a property from a landlord and homes occupied by military personnel as their principal residence when not posted away from home.

Proposed Main Modification (MM) 56: Chapter 4, Housing, insert paragraph after paragraph 187

Submission draft text:

187 The Council does not consider holiday lets which are run as a business to be classed as a second home. Applications can be made specifically for new build holiday lets and where approved these homes would be restricted for holiday use through a planning condition and/or under the terms of a planning obligation.

Justification for proposed Main Modification:

• To ensure that the local plan is effective. The proposed Main Modification provides clarification on the application of the principal residence restriction to replacement homes to ensure that the policy is clear and fair.

Amended text:

187 The Council does not consider holiday lets which are run as a business to be classed as a second home. Applications can be made specifically for new build holiday lets and where approved these homes would be restricted for holiday use through a planning condition and/or under the terms of a planning obligation.

(insert after paragraph 187)

The principal residence restriction will not be applied where an existing dwelling is replaced with another dwelling, provided the existing dwelling is not subject to the principal residence restriction. Where an existing dwelling is replaced and there is a net increase in the total number of dwellings, for example:

- replacing an existing dwelling with more than one dwelling; or
- changing the use of an existing dwelling into more than one dwelling;

the Council will apply the principal residence restriction on all additional dwellings. Worked examples are presented below:

- demolish 1 dwellinghouse (currently not subject to the principal residence restriction) and replace with 6 dwellinghouses = the council would apply the principal residence restriction to the 5 additional dwellinghouses;
- change of use from 1 dwellinghouse (currently not subject to the principal residence restriction) to 10 flats = the council would apply the principal residence restriction to the 9 additional flats; and
- demolish 1 dwellinghouse (subject to the principal residence restriction) and replace with 1 dwellinghouse = the council would apply the principal residence restriction to the replacement dwellinghouse.

Proposed Main Modification (MM) 57: Chapter 4, Housing, Policy H14

Submission draft policy:

Policy H14: Second homes

Proposals for all new housing in the AONB will only be supported where there is a restriction in perpetuity to ensure that such homes are occupied only as a principal residence. This policy includes changes of use to residential and replacement homes. This policy also applies to homes permitted on small sites as set out in Policy H8 and on rural exception sites as set out in Policy H12.

The restriction will be imposed through a planning condition attached to the planning permission or by a planning obligation. The condition or obligation will require that any new housing to which this policy applies is occupied as a principal residence.

Occupiers of such homes will be required to keep evidence that they are meeting the condition or obligation, and produce that evidence should the Council request proof of compliance. Proof of principal residence will be by verifiable evidence which could include, but is not limited to, occupiers being registered on the local electoral register and being registered with a local general practitioner.

Justification for proposed Main Modification:

• To ensure that the local plan is effective. The proposed Main Modification provides clarity and ensure that the policy is fair, and clear and unambiguous when taking decisions on planning applications.

Amended policy:

Policy H14: Second homes

New housing in the AONB will only be supported where there is a restriction in perpetuity to ensure that such homes are occupied only as a principal residence. This policy will also be applied to changes of use to residential. This policy will not apply to:

a. new homes which are commercially let for holiday makers; or

b. a single home that is proposed as a replacement for an existing home which is not subject to the principal residence restriction.

This policy also applies to new homes permitted on small sites as set out in Policy H8 and on rural exception sites as set out in Policy H12. The restriction will be imposed through a planning condition attached to the planning permission or by a planning obligation. The condition or obligation will require that any new housing to which this policy applies is occupied as a principal residence. Where an applicant is seeking permission for a commercial holiday let, the Council will restrict the use through a planning condition attached to the planning permission or by a planning obligation.

Occupiers of such homes will be required to keep evidence that they are meeting the conditions or obligations, and produce that evidence should the Council request proof of compliance. Proof of principal residence will be by verifiable evidence which could include, but is not limited to, occupiers being registered on the local electoral register and being registered with a local general practitioner. Proof of occupation as a holiday let will be by verifiable evidence which could include, but is not limited to, audited accounts, booking records, marketing activity, Council tax records and payment of business rates.

Proposed Main Modification (MM) 58: Chapter 4, Housing, paragraphs 188 and 189

Submission draft text:

- 188 National policy sets out clear specific guidance regarding the approach to planning for gypsy and travellers and ensuring that sufficient provision is made for assessed need for additional pitches or plots forming part of ensuring objectively assessed needs for development are met. For Purbeck, planning policy for gypsy and travellers is being prepared jointly with our neighbouring local authorities as part of the Dorset Gypsy and Traveller Development Plan Document (DPD).
- 189 Through preparing the joint Dorset Gypsy and Traveller DPD, the Council has been working closely with other councils across Dorset to assess the need for gypsy and traveller accommodation and in identifying suitable sites capable of meeting this need. The Bournemouth, Dorset and Poole Gypsy and Traveller and Travelling Showpeople Accommodation Assessment (GTAA) to inform the Joint DPD was published October 2017.

Justification for proposed Main Modification:

- To ensure that the local plan is justified. The proposed Main Modification reflects the council's decision not to pursue work on a jointly prepared development plan document to meet the needs of travellers across Dorset.
- To ensure that the local plan is positively prepared. The proposed Main Modification outlines how the council intends to meet the accommodation needs of gypsies, travellers and travelling showpeople in Purbeck.

Amended text:

- 188 National policy sets out clear specific guidance regarding the approach to planning for gypsy and travellers and ensuring that sufficient provision is made for assessed need for additional pitches or plots forming part of ensuring objectively assessed needs for development are met. Planning policy for gypsy and travellers in this local plan specifically relates to the Purbeck area. The needs of gypsies, travellers and travelling showpeople in Purbeck, will also be considered as part of the Dorset Council Local Plan.
- 189 The Bournemouth, Dorset and Poole Gypsy and Traveller and Travelling Showpeople Accommodation Assessment (GTAA) was published October 2017. The GTAA assesses the needs for gypsies, travellers and travelling showpeople

across Dorset.

Proposed Main Modification (MM) 62: Chapter 5, Economy, paragraph 209

Submission draft text:

209 The LDO is intended to be in place for the duration of the Enterprise Zone status of 25 years, which was designated in April 2017. The LDO covers the initial 40ha of Dorset Innovation Park. The site is planned to expand after the decommissioning of the current Magnox site and a further 10ha being developed which already has Enterprise Zone status.

Justification for proposed Main Modification:

• To ensure that the local plan effective and justified. The proposed Main Modification updates the extent of safeguarded employment land, and estimates of remaining land, reflect the council's evidence around the need for employment land and habitat restoration at Dorset Innovation Park.

Amended text:

209 The LDO is intended to be in place for the duration of the Enterprise Zone status of 25 years, which was designated in April 2017. The LDO covers the initial 40ha of Dorset Innovation Park. The site is planned to expand after the decommissioning of the current Magnox site and a further 3.4ha being developed which already has Enterprise Zone status. This comprises of land acquired by Tradebe, an existing on site waste management company, and a 0.5 ha area surrounded on three sides by the LDO boundary. The remaining 7.6 hectares of Enterprise Zone land adjoining the railway line is not being safeguarded for employment use in this Plan.

Proposed Main Modification (MM) 67: Chapter 6, Infrastructure, paragraph 227

Submission draft text:

227 The updated IDP provides the Council's latest understanding of available funding and requirements and up-to-date assessments of development costs and viability, and has been used as evidence to inform a draft revised CIL Charging Schedule and Regulation 123 list. Preparation of the revised CIL Charging Schedule, which is being consulted on alongside this draft Purbeck Local Plan, will give full consideration to the delivery of affordable housing as one of the Council's key priorities. A Preliminary Draft CIL Charging Schedule has already been consulted on, proposing for residential uses a levy ranging from £50 per square metre in the lower housing market value area, through to £100 to £180 per square metre in the highest housing market value area of the District, for non-strategic sites. A lower range of charges is proposed for sites allocated in the Purbeck Local Plan (H4 to H7), at rates of £10, £20 and £30 based upon the market values across Purbeck. This reflects the expectation that these sites will contribute significantly to local infrastructure through on site provision.

Justification for proposed Main Modification:

• To ensure that the local plan is effective and legally compliant. The proposed Main Modification is needed to reflect recent changes in CIL regulations, and consideration of CIL tariffs is part of the CIL Examination.

Amended text

227 The updated IDP provides the Council's latest understanding of available funding and requirements and up-to-date assessments of development costs and viability, and has been used as evidence to inform a draft revised CIL Charging Schedule and will feed into, the annual infrastructure statement. The revised CIL Charging Schedule gives full consideration to the delivery of affordable housing as one of the Council's key priorities. A Draft CIL Charging Schedule has already been prepared following consultation.

Proposed Main Modification (MM) 70: Chapter 6, Infrastructure, paragraph 245

Submission draft text:

A range of documents provide guidance to the Council and applicants on improving accessibility and shaping development proposals. These include: the Manual for Streets 2, Dorset Rural Roads Protocol, Coastal Car Park Design Guide and Non-residential car parking guidance.

Justification for proposed Main Modification:

- To ensure that the local plan is effective. The proposed Main Modification adjusts supporting text in line with Building Regulations.
- To ensure that the local plan is legally compliant and effective. The proposed Main Modification deletes the reference to Supplementary Planning Documents or other standalone documents in the policy as this would give them status as part of the development plan without these documents being subject to the same statutory processes of preparation, consultation and examination (as specified in the Planning and Compulsory Purchase Act 2004 and Town and County Planning (Local Planning) (England) Regulations 2012.

Amended text:

A range of documents provide guidance to the Council and applicants on improving accessibility and shaping development proposals. These include: the Manual for Streets 2, Dorset Rural Roads Protocol, Coastal Car Park Design Guide and Non-residential car parking guidance. The Bournemouth, Poole and Dorset Residential Car Parking Strategy, and nonresidential parking guidelines, provide direction to applicants on identifying and designing adequate vehicle parking for proposed development.

Proposed Main Modification (MM) 73: Chapter 6, Infrastructure, Policy I3

Submission draft policy:

Policy I3: Green infrastructure, trees and hedgerows

New development will, commensurate with its size and location, be expected to protect and strengthen the existing green infrastructure network by:

- a. ensuring that future green and open space needs are planned for;
- b. enhancing and connecting cycling and walking provision between local open spaces and, where appropriate, the countryside;
- c. connecting together and enriching biodiversity and wildlife habitats; and
- d. improving connections, green corridors and links between different components of the green infrastructure network.

Justification for proposed Main Modification:

- To ensure that the local plan is consistent with national planning policy. The proposed Main Modification reflects paragraph 174 of the National Planning Policy Framework, which requires council's to protect and enhance biodiversity through conservation/restoration/enhancement of ecological networks and by 'pursuing opportunities for securing measurable net gains for biodiversity.'
- To ensure that the local plan is effective. The proposed Main Modification clarifies the relationship between the requirements in Policy I4 and non-strategic policies in neighbourhood development plans relating to local green space.

Amended policy:

Policy I3: Green infrastructure, trees and hedgerows

New development will, commensurate with its size and location, be expected to protect and strengthen the existing green

infrastructure network by:

- a. ensuring that future green and open space needs are planned for;
- b. enhancing and connecting cycling and walking provision between local open spaces and, where appropriate, the countryside;
- c. connecting together and enriching biodiversity and wildlife habitats;
- d. improving connections, green corridors and links between different components of the green infrastructure network; and
- e. replacing and planting additional locally native trees and hedgerows where appropriate.

Local green space

Where justified with robust local evidence and consistent with national planning policy, local planning policies in neighbourhood plans may seek to identify and protect important Local Green Space.

Proposed Main Modification (MM) 74: Chapter 6, Infrastructure, paragraph 253

Submission draft text:

253 The Purbeck Built Sports Facilities Assessment (2017) showed that Purbeck has adequate but out-dated sports facilities; the Council will work in partnership with facility owners to identify opportunities to enhance and improve existing provision. A Dorset wide playing pitch strategy is also in preparation. The requirement for local play and other open space facilities will be considered on a site by site basis to meet the Fields in Trust standards currently set out within guidance for outdoor sport and play beyond the six acre standard, October 2015.

Justification for proposed Main Modification:

• To ensure that the local plan is effective and justified. The proposed Main Modification provides clarification by adding reference to emerging evidence and the current policy position with regards to recreation, sport and open space.

Amended text:

253 The Purbeck Built Sports Facilities Assessment (2017) showed that Purbeck has adequate but out-dated sports facilities; the Council will work in partnership with facility owners to identify opportunities to enhance and improve existing provision. A rural Dorset Council wide playing pitch strategy is also in preparation. The playing pitch strategy will consider the quality and quantity of the current facilities and identify where there is a current shortfall in provision. The requirement for local play and other open space facilities will be considered on a site by site basis. Where there is an identified shortfall, and having regard to the multi-functionality of open/green space, developments will be expected to have regard to the Fields in Trust standards currently set out within guidance for outdoor sport and play beyond the six acre standard, October 2015.

Proposed Main Modification (MM) 75: Chapter 6, Infrastructure, Policy I4

Submission draft policy:

Policy I4: Recreation, sport and open space

New facilities

Residential development will be required to make provision for formal and informal recreation, sport and/or open space facilities on-site to achieve the identified Fields in Trust benchmark guidelines. Facilities should be designed to provide for lifetime use. In exceptional circumstances only, the Council will consider a financial contribution to provide and/or enhance facilities off-site.

Safeguarding existing facilities

All open space, sport and recreation areas will be protected in accordance with national policy. Any loss of these uses will only be permitted where there is a proven excess of such provision and the proposed loss will not result in a current or future shortfall in the plan period and/or suitable replacement facilities are provided.

Replacement Facilities

Any replacement provision will take account of the needs of the area and current standards of open space, sport and/or recreational provision but should be equivalent to, or an improvement upon, the existing resource, in terms of size, attractiveness, quality and accessibility.

Justification for proposed Main Modification:

- To ensure that the local plan is effective. The proposed Main Modification ensures consistency with the drafting of policy H3 clause f which requires development on allocated sites to 'provide suitability designed green space following the Fields in Trust 'Guidance for Outdoor Sport and Play Beyond the Six Acre Standard for England.
- To ensure that the local plan is legally compliant and effective. The proposed Main Modification deletes the reference to Supplementary Planning Documents or other standalone documents in the policy as this would give them status as part of the development plan without these documents being subject to the same statutory processes of preparation, consultation and

examination (as specified in the Planning and Compulsory Purchase Act 2004 and Town and County Planning (Local Planning) (England) Regulations 2012.

Amended policy:

Policy I4: Recreation, sport and open space

New facilities

Residential development on allocated sites will be required to make provision for formal and informal recreation, sport and/or open space facilities on-site. Facilities should be designed to provide for lifetime use. In exceptional circumstances, where appropriate, the Council will consider a financial contribution to provide and/or enhance facilities off-site, or a combination of on-site and off-site facilities. Where a gap in provision is identified major residential sites (10 dwellings or more) will be required to make a financial contribution to provide and/or enhance facilities off-site, or more) will be required to make a financial contribution to provide and/or enhance facilities or more) will be required to make a financial contribution to provide and/or enhance facilities off-site. The Council will not seek formal and informal recreation, sport and/or open space facilities on-site, or financial contributions, for minor residential development.

Safeguarding existing facilities

All open space, sport and recreation areas will be protected in accordance with national policy. Any loss of these uses will only be permitted where there is a proven excess of such provision and the proposed loss will not result in a current or future shortfall in the plan period; or suitable replacement facilities are provided; or the benefits of alternative sports and recreation provision would outweigh the loss of the current or former use.

Replacement Facilities

Any replacement provision will take account of the needs of the area and current standards of open space, sport and/or recreational provision but should be equivalent to, or an improvement upon, the existing resource, in terms of size, attractiveness, quality and accessibility.

Proposed Main Modification (MM) 79: Chapter 6, Infrastructure, paragraph 266

Submission draft text:

266 Community facilities provide for the health and wellbeing; social; educational; spiritual; recreational; leisure and cultural needs of the community. These include: rail infrastructure; post offices; village/local shops; financial/banking facilities; public houses; garages; petrol stations; cafés; restaurants; community halls; places of worship; nursing homes; rest homes; dental practices; doctors' surgeries; health centres; pharmacies; hospices; schools and education facilities; libraries; recreational facilities (such as children's play areas and sports fields); child nurseries; museums; performance arts; art galleries; concert halls; public art; and cinemas.

Justification for proposed Main Modification:

• To ensure that the local plan is effective. The proposed Main Modification provides necessary clarity for decision making.

Amended text:

266 Community facilities provide for the health and wellbeing; social; educational; spiritual; recreational; leisure and cultural needs of the community. These include, but are not limited to: rail infrastructure; post offices; village/local shops; financial/banking facilities; public houses; garages; petrol stations; cafés; restaurants; community halls; places of worship; nursing homes; rest homes; dental practices; doctors' surgeries; health centres; pharmacies; hospices; schools and education facilities; libraries; recreational facilities (such as children's play areas and sports fields); child nurseries; museums; performance arts; art galleries; concert halls; public art; and cinemas.

Proposed Main Modification (MM) 80: Chapter 6, Infrastructure, paragraph 269

Submission draft text:

269 The Council's policy for the retention of community facilities includes a requirement for applicants to submit appropriate evidence if the loss of a community facility is to be justified. Further detailed guidance on the information that must be provided for such applications is provided on the Council's website and will be highlighted as a requirement for the validation of planning applications through any pre-application discussions.

Justification for proposed Main Modification:

• To ensure that the local plan is effective. The proposed Main Modification provides necessary clarity for decision making.

Amended text:

269 The Council's policy for the retention of community facilities includes a requirement for applicants to submit appropriate evidence if the loss of a community facility is to be justified. The services offered through community facilities are provided by a range of public and private organisations. Some of these service providers are subject to separate regulation and control. The Council recognises that it will not always be appropriate for public organisations to submit evidence around the sales, marketing and economic viability of an existing use. Further detailed guidance on the information that must be provided for such applications is provided on the Council's website and will be highlighted as a requirement for the validation of planning applications through any pre-application discussions.

Main Modification (MM) 83: Glossary, insert definitions

Justification for proposed Main Modification:

• To ensure the local plan is effective. The proposed Main Modification is required to support proper interpretation of policies in the local plan, and in response to changes suggested in the schedule of proposed Main Modifications.

Amended text:

Extra care: Purpose-built or adapted flats or bungalows with a medium to high level of care available if required, through an onsite care agency registered through the Care Quality Commission (CQC). Occupants have specific tenure rights. Residents are able to live independently with 24 hour access to support services and staff, and meals are also available. There are often extensive communal areas, such as space to socialise or a wellbeing centre. The intention is for residents to benefit from varying levels of care as need requires.

Age specific housing: This type of housing is generally for people aged 55 and over and the active elderly. It may include some shared amenities such as communal gardens, but does not include support or care services.

Supported housing for the elderly: (Retirement living or sheltered housing) This usually consists of purpose-built flats or bungalows with limited communal facilities such as a lounge, laundry room and guest room. It does not generally provide care services, but provides some support to enable residents to live independently. This can include 24 hour on-site assistance through an alarm, warden or telecare system.

Accessible and adaptable homes: as per Optional Technical Housing Standard M4(2) Category 2: Accessible and adaptable dwellings.

High-speed electronic communications network: An electronic communications network which is capable of delivering broadband access services at speed of at least 30 Mbps

Heathland Infrastructure Projects (HIP): HIPs are projects that provide facilities to attract people away from protected heathland sites. Projects are tailored to the specific needs that have been identified through the HRAs of the local authority's local plans as being requirements for the avoidance or mitigation of adverse effects from development. Of these projects SANGs (Suitable Alternative Natural Greenspaces) are the most significant element of provision, having a key role in attracting residents away from the Dorset Heaths. Other projects are likely to be more bespoke to local areas and for example may consist of creating linkages between open green spaces, recreational facilities such as BMX tracks or fire access measures.

Strategic Access Management and Monitoring (SAMM): This includes projects to influence and manage the behaviour and activities of visitors to heathland and monitor usage and behaviour of visitors to heathland and SANGs. Some of this is carried out in partnership to avoid displacing impacts across local authority boundaries. Other projects are local in scale. The work can include wardening, educational and interpretation work and managing access to sites.

Light industrial uses comprise use for: a) an office to carry out any operational or administrative functions, b) the research and development of products or processes, or c) any industrial process, being a use, which can be carried out in any residential area without detriment to the amenity of that area by reason of noise, vibration, smell, fumes, smoke, soot, ash, dust or grit.

Appendix 1 – Main Modifications tracker

'Superseded' Main Modifications are shaded in grey and 'current' Main Modifications are shaded in green. The scope of the current consultation is limited to the consideration of proposed supplementary Main Modifications (SMM). Other 'current' modifications, i.e. proposed Main Modifications (MM) and proposed further Main Modifications (FMM), have previously been subject to consultation at earlier stages in local plan's examination. Please refer to the consultation response documents relating to MM (reference MMCD9) and FMM (reference FMMCD7) which provide summaries of the issues raised through the consultation and the council's responses. The council has also published the representations made on MM (MMDC9a, MMCD9b and MMCD9c) and FMM (FMMCD7a and FMMCD7b).

Purbeck Local Plan reference					Main Madifications		
Chapter	Paragraph	Policy	Details	Main Modifications			
			Forward			SMM88	
1	3		Introduction, paragraph 3	MM1		SMM1	
1	7		Introduction, paragraph 7	MM2			
2	43 & 44		Vision and Objectives, paragraphs 43 and 44	MM3	FMM3	SMM3	
2	after 44		Vision and Objectives, insert text after paragraph 44	MM4		SMM4	
			Vision and Objectives, Policy V1: Spatial strategy for				
2		V1	sustainable communities, and key diagram	MM5		SMM5	
2	45 to 48		Vision and Objectives, paragraphs 45 to 48	MM6	FMM6	SMM6	
2		V2	Vision and Objectives, Policy V2: Green Belt	MM7	FMM7		
3	52 to 54		Environment, paragraphs 52 to 54	MM8		SMM8	
3		E1	Environment, Policy E1: Landscape	MM9			
3	59		Environment, insert text after paragraph 59	MM10			
3		E2	Environment, Policy E2: Historic environment	MM11			
3		E3	Environment, Policy E3: Renewable energy	MM12			
3		E5	Environment, Policy5: Sustainable drainage systems (SuDs)	MM13			
3	81		Environment, paragraph 81	MM14		SMM14	
3	83		Environment, paragraph 83 (insertions and deletions)	MM15		SMM15	

Purbeck Local Plan reference					Main Modifications		
Chapter Paragraph Pol			olicy Details				
3	85		Environment, paragraph 85 (insertions)	MM16	SMM16		
3	89		Environment, paragraph 89 (now also incorporated as part of SMM86)	MM17			
3	86 to 91		Environment, paragraphs 86 to 91		SMM86		
3	95		Environment, paragraph 95	MM18	SMM18		
3		E7	Environment, Policy E7: Conservation of protected sites	MM19	SMM19		
3		E8	Environment, Policy E8: Dorset heathlands	MM20	SMM20		
3		E9	Environment, Policy E9: Poole Harbour	MM21	SMM21		
3	100		Environment, paragraph 100 (insert text)	MM22			
3		E10	Environment, Policy E10: Biodiversity and geodiversity	MM23			
3		E12	Environment, Policy E12: Design	MM24	SMM24		
4	110 & 11		Housing, paragraph 110 and 111 (insertions and deletions)	MM25	SMM25		
4		H1	Housing, Policy H1: Local housing requirement	MM26	SMM26		
4	114		Housing, paragraph 114	MM27	SMM27		
4	116 to 118		Housing, paragraphs 116 to 118	MM28	SMM28		
4			Housing, Trajectory	MM29	SMM29		
4		H2	Housing, Policy H2: The housing land supply	MM30	SMM30		
4	118		Housing, paragraph 118	MM31	SMM31		
4		H3	Housing, Policy H3: New housing development requirements	MM32	SMM32		
4	122		Housing, paragraph 122	MM33	SMM33		
4	125		Housing, paragraph 125	MM34			
4		H4	Housing, Policy H4: Moreton Station / Redbridge Pit	MM35	SMM35		
	127 to						
4	131		Housing, paragraphs 127 to 131	MM36			
4	133		Housing, paragraph 133 (insert text)	MM37			
4		H5	Housing, Policy H5: Wool	MM38	SMM38		

Purbeck Local Plan reference Main Modifications							
Chapter Paragraph Po		Policy	licy Details		Main Modifications		
4	134		Housing, paragraph 134	MM39			
4		H6	Housing, Policy H6: Lytchett Matravers	MM40	SMM40		
4		H7	Housing, Policy H7: Upton	MM41	SMM41		
	148 &						
4	149		Housing, paragraphs 148 and 149 (insertions and deletions)	MM42	SMM42		
4		H8	Housing, Policy H8: Small sites next to existing settlements	MM43	SMM43		
4	152		Housing, paragraph 152	MM44			
4		H9	Housing, Policy H9: Housing mix	MM45	SMM45		
4		H10	Housing, Policy H10: Part M of the Building Regulations	MM46	SMM46		
4		H11	Housing, Policy H11: Affordable housing	MM47	SMM47		
4	170		Housing, paragraph 170 (deletion)	MM48	SMM48		
	171 &		Housing, paragraphs 171 and 172 (alterations, insertions and				
4	172		deletions)	MM49	SMM49		
	176 &						
4	177		Housing, paragraphs 176 and 177 (deletions)	MM50			
4	178		Housing, paragraph 178	MM51			
4		H12	Housing, Policy H12: Rural exceptions sites	MM52	SMM52		
4	181		Housing, paragraph 181 (insertion)	MM53	SMM53		
4		H13	Housing, Policy H13: Rural workers homes in the countryside	MM54	SMM54		
4	185		Housing, paragraph 185	MM55			
4	187		Housing, paragraph 187 (insertion)	MM56			
4		H14	Housing, Policy H14: Second homes	MM57			
	188 &						
4	189		Housing, paragraphs 188 and 189	MM58			
	191 &						
4	192		Housing, paragraphs 191 and 192	MM59	SMM59		
4		H15	Housing, Policy H15: Meeting the needs of gypsy, traveller and travelling showpeople	MM60	SMM60		

Purbeck Local Plan reference					Main Modifications		
Chapter	Paragraph	Policy	Details				
5		EE1	Economy, Policy EE1: Employment land supply	MM61		SMM61	
5	209		Economy, paragraph 209	MM62			
5		EE2	Economy, Policy EE2: Planning for employment	MM63		SMM63	
5	215		Economy, paragraph 215	MM64		SMM64	
5		EE3	Economy, Policy EE3: Vibrant town and local centres	MM65		SMM65	
			Economy, Policy EE4: Supporting vibrant and attractive				
5		EE4	tourism	MM66	FMM66	SMM66	
5	227		Economy, paragraph 227	MM67			
6	230		Infrastructure, paragraph 230 (insertion)	MM68		SMM68	
			Infrastructure, Policy I1: Developers contributions to deliver				
6		11	Purbeck's infrastructure	MM69		SMM69	
6	245		Infrastructure, paragraph 245	MM70			
6		12	Infrastructure, Policy I2: Improving accessibility and transport	MM71		SMM71	
6	249		Infrastructure, paragraph 249	MM72		SMM72	
			Infrastructure, Policy I3: Green infrastructure, trees and				
6		13	hedgerows	MM73			
6	253		Infrastructure, paragraph 253	MM74			
6		14	Infrastructure, Policy I4: Recreation, sport and open space	MM75			
	256 &						
6	257		Infrastructure, paragraphs 256 and 257	MM76	FMM76	SMM76	
-		_	Infrastructure, Policy I5: Morden Park strategic suitable				
6		15	alternative nature green space (SANG) and holiday park	MM77	FMM77	SMM77	
0	263 to					0141407	
6	265		Infrastructure, paragraphs 263 to 265			SMM87	
6		16	Infrastructure, Policy I6: Wareham integrated health and social	MM78		SMM78	
6	200	10	Care			SIVIIVI78	
6	266		Infrastructure, paragraph 266	MM79			
6	269		Infrastructure, paragraph 269	MM80			

Purbeck Local Plan reference				Main Modifications		
Chapter	Paragraph	Policy	Details	Main Modifications		
6		17	Infrastructure, Policy I7: Community facilities and services	MM81		SMM81
7			Implementation delivery and monitoring, monitoring framework	MM82	FMM82	SMM82
			Glossary, insert definitions	MM83		
			Insert Appendix 1	MM84		SMM84
			Insert Appendix 2	MM85		SMM85